FRAME REPORT 2003/04 ACTUAL

Manitoba Education, Citizenship and Youth



Schools' Finance Branch Robert Fletcher Building 511-1181 Portage Avenue Winnipeg, Manitoba, CANADA R3G 0T3 (PH) (204) 945-6910 June, 2005

Ce document existe également en français

TABLE OF CONTENTS

| PROVINCIAL CONTRIBUTION TO PUBLIC EDUCATION | i |
|---|-----|
| FORWARD AND INTRODUCTION | ii |
| EXPENDITURE DEFINITIONS | iii |
| GLOSSARY OF TERMS | iv |
| EXPLANATORY NOTES | vi |
| HISTORICAL STATISTICS AND RECONCILIATION OF EXPENDITURES | |
| | 4 |
| Public Schools in Manitoba Enrolment 1966-2003 (graph) | 1 |
| By Division - Reconciliation of Expenditures | |
| Operating Fund Expenditure per Pupil 2002/03, 2003/04 | 4 |
| By Division - Operating Fund Expenditure per Pupil 2003/04 (graph) | |
| PUPIL STATISTICS | |
| FRAME Student Statistics - September 30, 2003 | 6 |
| Enrolments - Headcount, FRAME and Eligible – September 30, 2002, 2003 | 8 |
| FRAME Pupil/Teacher Ratios - September 30, 2003 | |
| OPERATING FUND ANALYSIS | |
| Consolidated Expenditures by Function and Object | 10 |
| Expenditure by Object (graph) | |
| Consolidated Expenditures by 2nd Level Object | |
| Expenditure by Function (graph) | |
| By Division - Analysis of Expenditure by Function | |
| By Division - Analysis of Expenditure by Program | |
| By Division - Analysis of Operations and Maintenance | |
| Expenditures for School Buildings | 37 |
| By Division - Analysis of Information Technology Expenditures | |
| Revenue by Source (graph) | |
| By Division - Summary of Operating Fund Revenue | 41 |
| By Division - Analysis of Operating Fund Revenue | |
| By Division - Accumulated Surplus/(Deficit) | 45 |
| CAPITAL FUND ANALYSIS | |
| Consolidated Finances Acquired and Applied (graphs) | |
| By Division - Finances Acquired and Applied | 48 |
| ASSESSMENTS AND LEVIES | |
| By Division - Portioned Assessment and Education Support Levy | |
| By Division - Special Levy Mill Rates (graph) | |
| By Division - Total Portioned Assessment, Special Levy and Mill Rates | |
| By Division - Assessment per Resident Pupil (graph) | 55 |
| By Division - Local Taxation and Assessment per Resident Pupil | 56 |
| APPENDIX | |
| By Division - Funding of Schools Program Detail | |
| By Division - Administration Costs | |
| By Division - Statistical Summary | 64 |

PROVINCIAL CONTRIBUTION TO PUBLIC EDUCATION

The total cost of public education in Manitoba includes direct expenditures for the operation of schools (e. g. educator and administrator salaries, teaching supplies, pupil transportation, utilities, building maintenance) and capital expenditures for school building construction and major building repairs and renovations. Also included are provincial expenditures for pensions for retired teachers and the provincial education tax credit program for homeowners and tenants which results in reduced property tax bills. The total provincial contribution to public education accounts for 72.5% of the total of these expenditures.

2003/2004 (\$ millions)

| | Total Expenditure on Public Education | Provincial Contribution | Provincial Contribution as % |
|---|---------------------------------------|----------------------------|------------------------------|
| 1 FRAME Operating Fund | \$1,428.1 | \$821.9 | 57.6% |
| 2 School division capital (transfers to capital fund) | 16.9 | - | - |
| 3 Provincial Capital Grant Funding and Other | 61.8 | 61.8 | 100.0% |
| 4 Manitoba Education Property Tax Credit | n/a | 177.6 | 100.0% |
| 5 Pensioners' School Tax Assistance | n/a | 3.0 | 100.0% |
| 6 Teachers' Retirement Allowances Fund | 102.5 | 102.5 | 100.0% |
| Adjusted Total | \$1,609.3 | \$1,166.8 | 72.5% |

Source:

- 1 FRAME 2003/2004 Actual page 3, page 42
- 2 FRAME 2003/2004 Actual page 48
- 3 Manitoba Public Schools Finance Board Annual Report 2003 2004
- 4 Manitoba Education, Citizenship and Youth Annual Report 2003 2004
- 5 Manitoba Education, Citizenship and Youth Annual Report 2003 2004
- 6 Manitoba Education, Citizenship and Youth Annual Report 2003 2004

FORWARD

The Financial Reporting and Accounting in Manitoba Education system, more commonly known as FRAME, provides school divisions with a standardized method of accounting and financial reporting. This, in turn, provides province-wide data which can be used by school division management, Manitoba Education, Citizenship and Youth, or interested third parties.

The analysis contained in this report is based upon financial and statistical information submitted by school divisions. While verification procedures have resulted in some correcting adjustments to the data, the Schools' Finance Branch of Manitoba Education, Citizenship and Youth cannot guarantee complete accuracy.

INTRODUCTION

FRAME uses a multidimensional accounting coded structure, which allows expenditures to be reported by two main funds: Operating and Capital. Within the Operating Fund, expenditures are further sub-divided into 9 Functions, which cover everything from Regular Instruction to Operations and Maintenance. Inside individual functions, expenditures can be analysed by either Program or Object. Programs refer to the different sub-sets of programs offered within a function, for example the English Language section of Regular Instruction. Objects refer to those items that make up a program such as Salaries or Employee Benefits. This same structure is used in the design of the summaries included in this report.

For more information, refer to the definitions of expenditures by function, the glossary of other terms used in this report and the additional explanatory notes that follow.

EXPENDITURE DEFINITIONS

Operating Fund – consists of the nine functions defined below:

Function 100 - Regular Instruction - Consists of costs related directly to the K - S4 classroom, (e.g. teachers, educational assistants, textbooks, related supplies, services, and equipment such as audio-visual equipment and computers). Also includes school based administration costs including principals, vice-principals, and secretarial staff.

Function 200 - Exceptional - Consists of costs specifically related to students who have special needs, (e.g. students who are gifted or physically, cognitively, or emotionally/behaviourally challenged). These costs would include special education and resource teachers, special needs educational assistants, clinicians, and related and appropriate services (e.g. occupational therapists), supplies, textbooks, materials, equipment, and software. Special education co-ordinators and clerical staff are also included.

Function 300 - Adult Learning Centres - Consists of costs related to Adult Learning Centres (ALC) owned and operated by school divisions. ALC's offer off-campus, adult centred programs in which adult education principles and practices are applied to curriculum and program delivery. Does not include costs associated with adults in the regular classroom. Also, does not include costs associated with ALC's that are governed by their own board of directors.

Function 400 - Community Education and Services - Consists of costs related to providing services (such as community use of facilities and gym rentals) and non-credit courses to community groups and individuals. Includes pre-kindergarten education.

Function 500 - Divisional Administration - Consists of costs related to the administration of the school division including the board of trustees and the superintendent's and secretary-treasurer's departments.

Function 600 - Instructional and Pupil Support Services - Consists of costs related to support services for pupils, teaching staff, and the educational process, such as library, counselling and guidance, professional development, and curriculum consulting and development.

Function 700 - Transportation - Consists of all costs, including supervisory and clerical personnel, related to the transportation of pupils. Does not include the purchase of school buses over \$20,000 per unit as they are recorded in the capital fund.

Function 800 - Operations and Maintenance - Consists of all costs, including supervisory and clerical personnel, related to the upkeep, maintenance, and minor repair of all school division buildings and grounds. Includes utilities, taxes, insurance, and supplies. Does not include capital costs.

Function 900 - Fiscal - Consists of short-term loan interest, bank charges and the Health and Education Levy.

Note: Capital costs are not included in Operating Fund functions. See definition of Capital Fund.

Capital Fund - Consists of land, buildings, equipment which has a value of \$20,000 or more and a useful life of more than 3 years, and projects which have a dollar value of \$20,000 or more and are considered to be betterments.

GLOSSARY OF TERMS

Change in Working Capital – increase or decrease in bank accounts, accounts receivable, accounts payable, short-term investments and short-term loans.

CPI – consumer price index as determined by Statistics Canada. The CPI is a measure of the average percentage change over time in the cost of a fixed basket of goods and services purchased by Canadian consumers.

Dual Track – Refers to schools in which more than one language program (English, Français, French Immersion or Other Bilingual) is offered, and where none of the programs alone comprise 90% or more of the total Regular Instruction enrolment. Includes cost of Regular Instruction for all students in these schools.

Education Support Levy – the provincial levy collected on all property except farmland for education funding purposes. The Education Support Levy, combined with funds from general revenues, comprises total provincial funding to public schools.

Expenditure Classifications

<u>Function</u> - (why an object was purchased) - describes very broadly the services provided in the main business areas of school divisions.

<u>Object</u> - (what was purchased) - a service or commodity obtained as the result of a specific expenditure. An object of expenditure is that upon which money is spent.

<u>Program</u> - Each function is comprised of a number of programs which relate the principal operations to the main business areas.

FTE - full time equivalent means pupils are counted on the basis of time attending school (i.e. kindergarten students are counted as one half and adults are counted according to percentage of time attending).

Information Technology Equipment - computer hardware, software, and computer related peripherals such as printers, scanners, CD ROM writers/players, monitors, modems, routers, Local and Wide Area Network components. Also includes equipment that is part of a one or two-way multi-site video delivery system such as TV, VCR, microwave transmitter, satellite receiver, switching controls and video/audio equipment.

Information Technology Salaries - salaries of all personnel who are responsible for the coordination, installation, and maintenance and repair of computers and computer systems and data, video and/or multi-media networks such as computer technicians, programmers and network administrators.

Information Technology Services - services not provided by division personnel respecting the installation and maintenance of computers, computer systems, and data, video and/or multi-media networks, including contracts and maintenance agreements. Also includes dedicated line charges and long distance charges related to the electronic transfer of data and educational programming (e.g. distance education) and Internet access charges. Also includes rentals and leases related to information technology equipment.

K - S4 - kindergarten to senior 4 (grade 12)

Mill Rate – the rate of taxation applied per \$1,000 of portioned assessment. For example, on a Residential 1 property assessed at \$100,000 with a mill rate of 20 mills, the amount of tax payable would be:

 $100,000 \div 1,000 \times 45\%$ (portioned assessment rate) x 20 mills = \$900.

N - S4 - nursery to senior 4 (grade 12)

Portioned Assessment - the percentage of total assessed market value that is subject to taxation. The Province sets the portion percentages for different property classes through the Municipal Assessment Act regulations. For example, a Residential 1 property has a portioned assessment for taxation purposes of 45% (2002) of its market value assessment

Single Track - Refers to schools in which 90% or more of Regular Instruction students are enrolled in one language program (either English, Français, French Immersion or Other Bilingual). Other language programs may be offered, but students enrolled in those programs comprise, in total, less than 10% of the total enrolment. Includes cost of Regular Instruction for all students in these schools.

Special Levy – an amount of tax levied on a calendar year basis by school divisions on all eligible, taxable property, including farmland, within each school division's boundaries.

Total KM (Log Book) - <u>all</u> kilometres travelled by buses. The figures are taken from the Daily Inspection Logs for school buses and therefore include kilometres for regular transportation to and from school in the morning, at lunch time and after school, transportation to other schools, transportation to other facilities for school sponsored activities, and transportation for field trips, etc.

Total KM (Routes) - all kilometres travelled by buses on regular bus routes. Includes only kilometres related to transportation starting from the bus garage in the morning to the school and back to the bus garage after school (i.e. field trips, lunch hour transportation, etc. are not included).

Loaded KM - all kilometres travelled by buses on regular bus routes while loaded with students. Includes only kilometres related to transportation on regular routes (see description of regular bus routes above) starting from when the first student is picked up until the last student is dropped off.

EXPLANATORY NOTES

1. EDUCATION SUPPORT LEVY (ESL) MILL RATES FOR 2002 AND 2003 ARE AS FOLLOWS:

Farm and Residential Property
Other Property
Farm and Residential Property
16.50 mills (2002)
5.28 mills (2003)
Other Property
16.50 mills (2003)

2. ACTUAL SEPTEMBER 30, 2003 FRAME STUDENT STATISTICS ARE USED FOR 2003/04.

3. ANALYSIS OF EXPENDITURE BY FUNCTION (PAGES 15-17) UTILIZES THE FOLLOWING FRAME STUDENT STATISTICS IN THE PER PUPIL ANALYSIS:

Regular Instruction Accumulated enrolment for all programs in Regular

Instruction

Exceptional Accumulated K-S4 enrolment

Divisional Administration Accumulated K-S4 enrolment

Instructional and Pupil Support Services Accumulated K-S4 enrolment

Transportation of Pupils Accumulated K-S4 enrolment

Operations and Maintenance Accumulated K-S4 enrolment

Fiscal Accumulated K-S4 enrolment

4. ANALYSIS OF EXPENDITURE BY PROGRAM (PAGES 18-34) UTILIZES THE FOLLOWING FRAME STUDENT STATISTICS IN THE PER PUPIL ANALYSIS:

Regular Instruction:

Administration Accumulated enrolment for all programs in

Regular Instruction

Senior Years Technology Education Enrolment in Senior Years Technology Education

Single Track Schools:

English Language Regular Instruction enrolment in English

Language Schools

Français Regular Instruction enrolment in Français Schools

French Immersion Regular Instruction enrolment in French

Immersion Schools

Dual Track Schools Regular Instruction enrolment in schools with

more than one language program

| Exceptional. | | | | | |
|--|-----------------------------------|--|--|--|--|
| Administration/Co-ordination | Accumulated K-S4 enrolment | | | | |
| Gifted Education | Accumulated K-S4 enrolment | | | | |
| Clinical and Related Services | Accumulated K-S4 enrolment | | | | |
| Special Needs Classes | Enrolment in Special Needs Classe | | | | |
| Students with Special Needs in Regular Classes | Accumulated K-S4 enrolment | | | | |
| Other Resource Services | Accumulated K-S4 enrolment | | | | |
| Divisional Administration: | | | | | |
| Board of Trustees | | | | | |
| Instructional Management and Administration | Assess late IV 04 assets and | | | | |
| Business and Administrative Services | Accumulated K-S4 enrolment | | | | |
| Management Information Services | | | | | |
| | | | | | |
| Instructional and Pupil Support Services: | | | | | |
| Curriculum Consulting and Development Administration | | | | | |
| Curriculum Consulting and Development | | | | | |
| Library / Media Centre | Accumulated K-S4 enrolment | | | | |
| Professional and Staff Development | Accumulated in 64 chromient | | | | |
| Counselling and Guidance | | | | | |
| Health Services and Attendance | | | | | |
| Food Services | | | | | |

Evacational

Other

- 5. OPERATING FUND TRANSFERS HAVE BEEN DELETED IN FUNCTIONS 100 TO 700 IN ORDER TO PROVIDE MORE ACCURATE TOTAL AND PER PUPIL COSTS FOR THE VARIOUS PROGRAMS. HOWEVER, RECHARGES IN FUNCTION 700 HAVE BEEN INCLUDED TO CORRECTLY REPRESENT COSTS BY PROGRAM IN TRANSPORTATION.
- 6. THE SENIOR YEARS TECHNOLOGY EDUCATION ENROLMENT FOR THOSE DIVISIONS INCLUDED IN THE RED RIVER TECHNICAL VOCATIONAL AREA (BORDER LAND, D.S.F.M., GARDEN VALLEY AND RED RIVER VALLEY) INCLUDES THE STUDENTS FROM BOTH THE HOME DIVISION AND THE SENDING DIVISIONS.

- 7. EXPENDITURES AND ENROLMENT IN ADULT LEARNING CENTRES (FUNCTION 300) AND COMMUNITY EDUCATION AND SERVICES (FUNCTION 400) ARE EXCLUDED FROM ALL CALCULATIONS OF K-S4 PER PUPIL COSTS IN THIS REPORT.
- 8. THIS FRAME ACTUAL REPORT REFLECTS THE NEW SCHOOL DIVISION/DISTRICT STRUCTURE THAT RESULTED FROM THE PUBLIC SCHOOLS MODERNIZATION ACT.

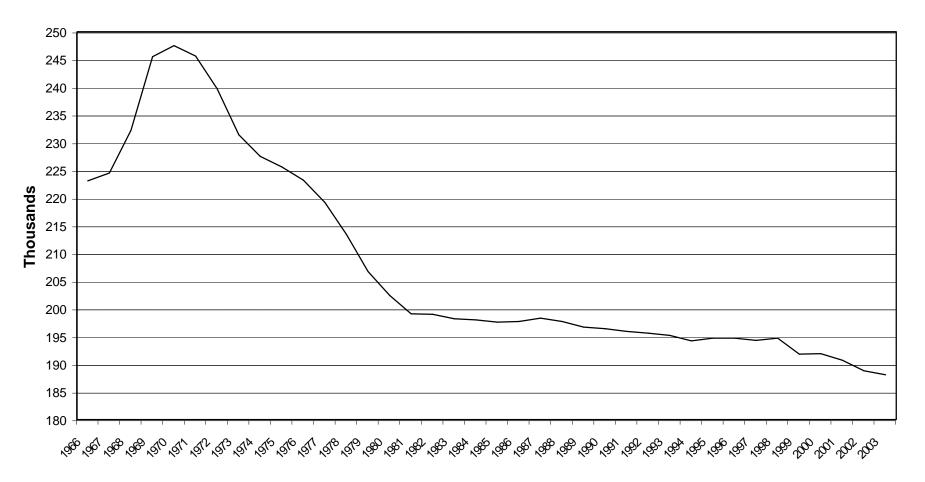
EFFECTIVE JULY 19, 2002, UNDER THE PUBLIC SCHOOLS MODERNIZATION ACT, MANITOBA REGULATION 116/2002 DISSOLVED 28 OF THE EXISTING 54 SCHOOL DIVISIONS/DISTRICTS IN MANITOBA AND, IN THEIR PLACE, 12 NEW SCHOOL DIVISIONS WERE FORMED RESULTING IN 38 DIVISIONS/DISTRICTS.

THESE ARE:

| NEW DIVISIONS: | FORMER DIVISIONS: |
|------------------------|---|
| BORDER LAND | BOUNDARY |
| | RHINELAND |
| | SPRAGUE |
| | RED RIVER (portion of) |
| FRONTIER | CHURCHILL |
| | DUCK MOUNTAIN (portion of) |
| | FRONTIER |
| | LEAF RAPIDS |
| | LYNN LAKE |
| | SNOW LAKE |
| LOUIS RIEL | ST. BONIFACE |
| | ST. VITAL |
| MOUNTAIN VIEW | DAUPHIN-OCHRE |
| | DUCK MOUNTAIN (portion of) |
| | INTERMOUNTAIN |
| PARK WEST | BIRDTAIL RIVER |
| | PELLY TRAIL |
| PEMBINA TRAILS | ASSINIBOINE SOUTH |
| | FORT GARRY |
| PRAIRIE ROSE | MIDLAND |
| | WHITE HORSE PLAIN |
| PRAIRIE SPIRIT | MOUNTAIN |
| | PRAIRIE SPIRIT |
| RED RIVER VALLEY | MORRIS - MACDONALD |
| | RED RIVER (portion of) |
| RIVER EAST - TRANSCONA | RIVER EAST |
| | TRANSCONA-SPRINGFIELD (Transcona portion) |
| SOUTHWEST HORIZON | ANTLER RIVER |
| | SOURIS VALLEY |
| SUNRISE | AGASSIZ |
| | TRANSCONA-SPRINGFIELD (Springfield portion) |

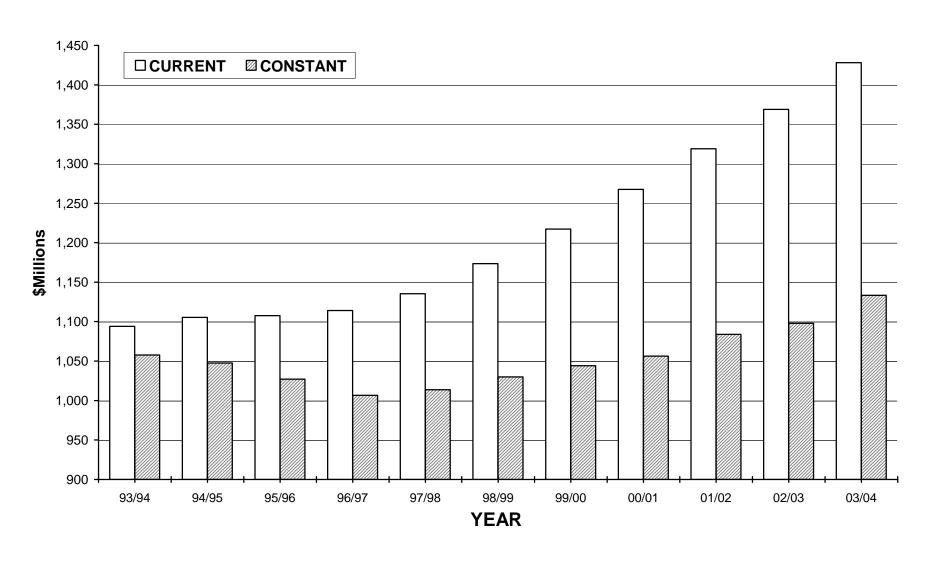
- 9. NEW FOR 2003/04, EXPENDITURES FOR THE ADMINISTRATION, SUPERVISION AND COORDINATION OF THE CURRICULUM CONSULTING AND DEVELOPMENT PROGRAM ARE REPORTED UNDER A NEW PROGRAM. ADMINISTRATORS OR CURRICULUM COORDINATORS WHO HAVE SUPERVISORY RESPONSIBILITIES FOR PERSONNEL IN PROGRAM 610, CURRICULUM CONSULTING AND DEVELOPMENT, ARE NOW RECORDED UNDER PROGRAM 605, CURRICULUM CONSULTING AND DEVELOPMENT ADMINISTRATION.
- 10. N/A STANDS FOR "NOT AVAILABLE".
- 11. PERCENTAGES MAY NOT ADD TO 100% DUE TO ROUNDING.
- 12. D.S.F.M. STANDS FOR "Division scolaire franco-manitobaine".

1966 - 2003 ⁽²⁾



- (1) N S4 headcount enrolment. Pine Falls and Whiteshell excluded.
- (2) 1999 and 2000 restated to exclude enrolment in Adult Learning Centres.

OPERATING FUND EXPENDITURE 1993/94-2003/04 (1) CURRENT AND CONSTANT (2) DOLLARS



RECONCILIATION OF EXPENDITURES OPERATING FUND 2003/2004 ACTUAL

| | | LESS OPERATING | | LESS NON K-S4 | TOTAL EXPENDITURES |
|------------------------|---------------|-------------------|------------------|------------------|-----------------------|
| | TOTAL | FUND | CONSOLIDATED | EDUCATION | FOR PER PUPIL |
| DIVISION / DISTRICT | EXPENSES (1) | TRANSFERS (2) | EXPENDITURES (3) | & SERVICES (4) | COSTS (5) |
| | | | | | |
| BEAUTIFUL PLAINS | 11,453,618 | (40,154) | | (2,932) | 11,410,532 |
| BORDER LAND | 19,319,222 | (145,366) | 19,173,856 | (514,800) | 18,659,056 |
| BRANDON | 49,046,411 | (111,690) | 48,934,721 | (69,001) | 48,865,720 |
| D.S.F.M. | 42,468,456 | (108,338) | 42,360,118 | (140,270) | 42,219,848 |
| EVERGREEN | 13,143,780 | (75,450) | 13,068,330 | (275,055) | 12,793,275 |
| FLIN FLON | 10,713,419 | | 10,713,419 | (5,000) | 10,708,419 |
| FORT LA BOSSE | 12,375,302 | (30,459) | 12,344,843 | (22,750) | 12,322,093 |
| FRONTIER | 76,582,840 | (3,093,311) | 73,489,529 | (2,206,428) | 71,283,101 |
| GARDEN VALLEY | 18,520,796 | (174,188) | 18,346,608 | (10,895) | 18,335,713 |
| HANOVER | 36,891,623 | (210,070) | 36,681,553 | (115,185) | 36,566,368 |
| INTERLAKE | 24,293,023 | (220,481) | 24,072,542 | (76,869) | 23,995,673 |
| KELSEY | 13,494,422 | (12,595) | 13,481,827 | (492,773) | 12,989,054 |
| LAKESHORE | 11,341,357 | (28,798) | 11,312,559 | (262,257) | 11,050,302 |
| LORD SELKIRK | 35,009,288 | (178,777) | 34,830,511 | (603,331) | 34,227,180 |
| LOUIS RIEL | 111,820,212 | (1,339,547) | 110,480,665 | (450,709) | 110,029,956 |
| MOUNTAIN VIEW | 27,084,330 | (8,898) | 27,075,432 | (92,961) | 26,982,471 |
| MYSTERY LAKE | 27,111,577 | (3,934) | 27,107,643 | (25,379) | 27,082,264 |
| PARK WEST | 16,732,216 | (58,361) | 16,673,855 | (9,558) | 16,664,297 |
| PEMBINA TRAILS | 105,599,752 | (3,744,724) | 101,855,028 | (191,657) | 101,663,371 |
| PINE CREEK | 9,846,076 | (21,455) | 9,824,621 | (4,702) | 9,819,919 |
| PORTAGE LA PRAIRIE | 25,225,758 | (299,783) | 24,925,975 | (122,304) | 24,803,671 |
| PRAIRIE ROSE | 18,698,432 | (175,141) | 18,523,291 | (236,999) | 18,286,292 |
| PRAIRIE SPIRIT | 22,107,290 | (128,883) | 21,978,407 | (11,730) | 21,966,677 |
| RED RIVER VALLEY | 17,305,867 | (331,645) | 16,974,222 | (109,833) | 16,864,389 |
| RIVER EAST TRANSCONA | 126,995,129 | (817,018) | 126,178,111 | (1,495,701) | 124,682,410 |
| ROLLING RIVER | 16,819,269 | (126,637) | 16,692,632 | (141,835) | 16,550,797 |
| SEINE RIVER | 25,851,997 | (627,724) | 25,224,273 | (300,900) | 24,923,373 |
| SEVEN OAKS | 66,427,956 | (1,161,715) | 65,266,241 | (464,993) | 64,801,248 |
| SOUTHWEST HORIZON | 15,429,603 | (98,497) | 15,331,106 | (69,671) | 15,261,435 |
| ST. JAMES-ASSINIBOIA | 66,351,553 | (647,230) | 65,704,323 | (825,276) | 64,879,047 |
| SUNRISE | 39,824,283 | (729,585) | 39,094,698 | (1,146,482) | 37,948,216 |
| SWAN VALLEY | 15,124,888 | (11,340) | | (47,950) | 15,065,598 |
| TURTLE MOUNTAIN | 9,268,889 | (33,517) | | (170,494) | 9,064,878 |
| TURTLE RIVER | 7,012,272 | (117,091) | 6,895,181 | (170,434) | 6,895,181 |
| WESTERN | 10,491,088 | (37,818) | 10,453,270 | (452,335) | 10,000,935 |
| WINNIPEG | 262,307,479 | (2,209,814) | | (5,338,097) | 254,759,568 |
| WPG. TECHNICAL COLLEGE | 9,972,592 | (4,115,317) | | (3,338,097) | |
| PROVINCE | | | | | |
| | 1,428,062,065 | (21,275,351) | 1,406,786,714 | (16,836,813) | 1,389,949,901 |
| PINE FALLS | 1,333,610 | (76,420) | | (478) | 1,256,712 |
| WHITESHELL | 2,431,255 | (10,602) | 2,420,653 | (2,939) | 2,417,714 |

⁽¹⁾ Total operating expenditures as reported on the Statement of Revenues, Expenditures and Accumulated Surplus by each school division.

⁽²⁾ Operating fund transfers are payments to other school divisions, organizations and individuals. These are removed to provide more accurate per pupil costs.

⁽³⁾ As reported on pages 10 and 13 (on a provincial basis).

⁽⁴⁾ Expenditures for Adult Learning Centres and Community Education and Services (Functions 300 and 400).

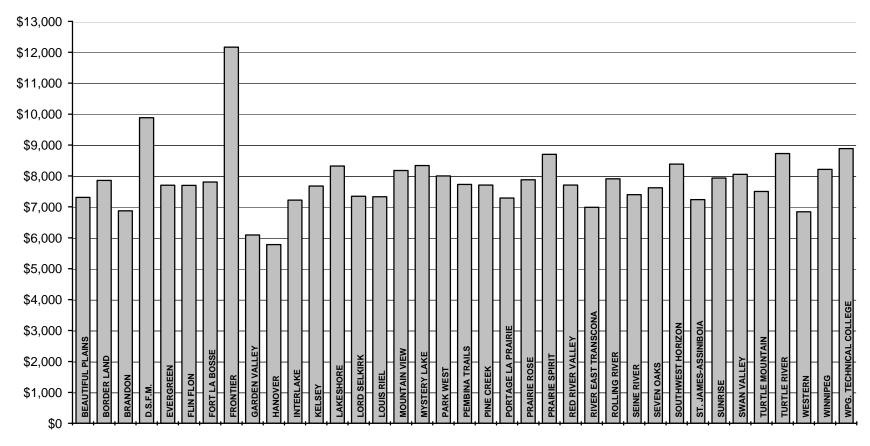
⁽⁵⁾ As reported on page 4.

OPERATING FUND EXPENDITURE PER PUPIL

| | 2002/2003 ACT | TUAL | 2003/2004 ACTUAL | | | |
|------------------------|--------------------------------------|-----------|------------------------|-----------|--|--|
| DIVISION / DISTRICT | TOTAL EXPENDITURES ⁽¹⁾ | PER PUPIL | TOTAL EXPENDITURES (1) | PER PUPIL | | |
| BEAUTIFUL PLAINS | 11,166,615 | 6,882 | 11,410,532 | 7,305 | | |
| BORDER LAND | 17,883,408 | 7,610 | 18,659,056 | 7,856 | | |
| BRANDON | 46,472,088 | 6,372 | 48,865,720 | 6,874 | | |
| D.S.F.M. | 39,328,158 | 9,191 | 42,219,848 | 9,882 | | |
| EVERGREEN | 12,289,896 | 7,289 | 12,793,275 | 7,700 | | |
| FLIN FLON | 10,778,848 | 7,649 | 10,708,419 | 7,693 | | |
| FORT LA BOSSE | 12,256,252 | 7,803 | 12,322,093 | 7,804 | | |
| FRONTIER | 70,422,417 | 11,878 | 71,283,101 | 12,166 | | |
| GARDEN VALLEY | 17,680,628 | 6,040 | 18,335,713 | 6,092 | | |
| HANOVER | 33,325,751 | 5,444 | 36,566,368 | 5,779 | | |
| INTERLAKE | 23,180,659 | 7,004 | 23,995,673 | 7,220 | | |
| KELSEY | 12,353,028 | 7,309 | 12,989,054 | 7,677 | | |
| LAKESHORE | 10,509,778 | 7,665 | 11,050,302 | 8,324 | | |
| LORD SELKIRK | 32,770,433 | 7,106 | 34,227,180 | 7,344 | | |
| LOUIS RIEL | 102,995,915 | 6,917 | 110,029,956 | 7,328 | | |
| MOUNTAIN VIEW | 25,696,923 | 7,671 | 26,982,471 | 8,176 | | |
| MYSTERY LAKE | 25,682,002 | 7,740 | 27,082,264 | 8,338 | | |
| PARK WEST | 16,069,354 | 7,505 | 16,664,297 | 8,000 | | |
| PEMBINA TRAILS | 97,469,910 | 7,453 | 101,663,371 | 7,726 | | |
| PINE CREEK | 9,629,942 | 7,508 | 9,819,919 | 7,705 | | |
| PORTAGE LA PRAIRIE | 24,178,332 | 7,185 | 24,803,671 | 7,289 | | |
| PRAIRIE ROSE | 17,898,483 | 7,616 | 18,286,292 | 7,875 | | |
| PRAIRIE SPIRIT | 21,666,050 | 8,690 | 21,966,677 | 8,702 | | |
| RED RIVER VALLEY | 16,232,825 | 7,339 | 16,864,389 | 7,704 | | |
| RIVER EAST TRANSCONA | 121,068,113 | 6,795 | 124,682,410 | 6,988 | | |
| ROLLING RIVER | 15,786,108 | 7,432 | 16,550,797 | 7,906 | | |
| SEINE RIVER | 23,109,516 | 6,837 | 24,923,373 | 7,397 | | |
| SEVEN OAKS | 60,912,914 | 7,146 | 64,801,248 | 7,619 | | |
| SOUTHWEST HORIZON | 14,630,988 | 8,088 | 15,261,435 | 8,385 | | |
| ST. JAMES-ASSINIBOIA | 61,581,665 | 6,753 | 64,879,047 | 7,237 | | |
| SUNRISE | 36,338,724 | 7,392 | 37,948,216 | 7,936 | | |
| SWAN VALLEY | 14,462,324 | 7,691 | 15,065,598 | 8,054 | | |
| TURTLE MOUNTAIN | 8,911,455 | 7,310 | 9,064,878 | 7,498 | | |
| TURTLE RIVER | 6,538,212 | 7,988 | 6,895,181 | 8,723 | | |
| WESTERN | 9,620,939 | 6,599 | 10,000,935 | 6,840 | | |
| WINNIPEG | 245,372,716 | 7,961 | 254,759,568 | 8,213 | | |
| WPG. TECHNICAL COLLEGE | 5,210,381 | 8,448 | 5,527,574 | 8,887 | | |
| PROVINCE | 1,331,481,751 | 7,432 | 1,389,949,901 | 7,764 | | |
| PINE FALLS | 1,262,893 | 8,254 | 1,256,712 | 8,667 | | |
| WHITESHELL | 2,383,651 | 8,731 | 2,417,714 | 8,744 | | |

⁽²⁾ Operating fund transfers (i.e. payments to other school divisions, organizations and individuals) are excluded to provide more accurate per pupil costs. Also excluded are expenditures on educational services not provided to K-S4 pupils: Function 300 (Adult Learning Centres) and Function 400 (Community Education and Services).

2003/04 OPERATING FUND EXPENDITURE PER PUPIL



SCHOOL DIVISIONS

| | | | REG | ULAR INSTRUCTION | | | | |
|------------------------|-----------|-------------|-----------|---------------------------|----------|-----------|-----------|--|
| | s | INGLE TRACK | 1) | DUAL TRACK ⁽²⁾ | | | | |
| | ENGLISH | | FRENCH | ENGLISH | | FRENCH | OTHER | |
| DIVISION / DISTRICT | LANGUAGE | FRANÇAIS | IMMERSION | LANGUAGE | FRANÇAIS | IMMERSION | BILINGUAL | |
| BEAUTIFUL PLAINS | 1,523.0 | | | | | | | |
| BORDER LAND | 2,226.6 | | 30.2 | | | | | |
| BRANDON | 5,511.3 | | | 616.5 | | 433.5 | | |
| D.S.F.M. | | 4,200.2 | | | | | | |
| EVERGREEN | 1,661.5 | | | | | | | |
| FLIN FLON | 970.9 | | | 301.0 | | 100.0 | | |
| FORT LA BOSSE | 1,549.0 | | | | | | | |
| FRONTIER | 5,835.1 | | | | | | | |
| GARDEN VALLEY | 2,850.2 | | | | | | | |
| HANOVER | 6,014.9 | | | | | | | |
| INTERLAKE | 3,298.5 | | | | | | | |
| KELSEY | 1,133.5 | | | 366.5 | | 140.0 | | |
| LAKESHORE | 1,287.5 | | | 000.0 | | | | |
| LORD SELKIRK | 3,007.5 | | 202.0 | 960.0 | | 64.0 | 107.0 | |
| LOUIS RIEL | 10,972.5 | 369.0 | 3,275.0 | 500.0 | | 04.0 | 107.0 | |
| MOUNTAIN VIEW | 2,631.5 | 303.0 | 111.0 | 226.0 | | 40.0 | 94.0 | |
| MYSTERY LAKE | 2,518.1 | | 111.0 | 232.0 | | 227.0 | 54.0 | |
| PARK WEST | 2,083.0 | | | 232.0 | | 221.0 | | |
| PEMBINA TRAILS | 8,865.5 | | 1,245.0 | 2,300.5 | | 700.0 | | |
| | | | 1,245.0 | 2,300.3 | | 700.0 | | |
| PINE CREEK | 1,274.5 | | | 200.0 | | 400.0 | | |
| PORTAGE LA PRAIRIE | 2,766.4 | | 400.5 | 288.0 | | 182.0 | | |
| PRAIRIE ROSE | 2,027.5 | | 102.5 | 122.0 | 454.0 | 70.0 | | |
| PRAIRIE SPIRIT | 2,085.2 | | 54.0 | 163.1 | 154.0 | 68.0 | | |
| RED RIVER VALLEY | 1,793.9 | 114.0 | 249.3 | | | | | |
| RIVER EAST TRANSCONA | 11,098.0 | | 1,026.0 | 3,312.5 | | 1,169.5 | 611.5 | |
| ROLLING RIVER | 2,073.9 | | | | | | | |
| SEINE RIVER | 1,566.8 | | 604.0 | 778.5 | | 420.0 | | |
| SEVEN OAKS | 4,493.0 | | 198.5 | 2,734.5 | | 742.0 | 156.5 | |
| SOUTHWEST HORIZON | 1,820.0 | | | | | | | |
| ST. JAMES-ASSINIBOIA | 6,049.5 | | 748.0 | 899.5 | | 517.0 | | |
| SUNRISE | 3,148.6 | | | 1,114.0 | | 428.0 | 70.0 | |
| SWAN VALLEY | 1,428.9 | | | 196.0 | | 106.0 | | |
| TURTLE MOUNTAIN | 1,209.0 | | | | | | | |
| TURTLE RIVER | 739.0 | 51.5 | | | | | | |
| WESTERN | 627.1 | | | 694.1 | | 116.0 | | |
| WINNIPEG | 22,962.6 | | 847.0 | 3,556.5 | | 1,773.5 | 281.0 | |
| WPG. TECHNICAL COLLEGE | 27.6 | | | | | | | |
| PROVINCE | 131,131.7 | 4,734.7 | 8,692.5 | 18,861.2 | 154.0 | 7,296.5 | 1,320.0 | |
| PINE FALLS | 145.0 | | | | | | | |
| WHITESHELL | 276.5 | | | | | | | |

^{(1) 90%} or more of Regular Instruction enrolment is in one language program.

⁽²⁾ No one language program comprises 90% or more of Regular Instruction enrolment.

FRAME STUDENT STATISTICS ACTUAL SEPTEMBER 30, 2003

| | REGULAR IN | STRUCTION | EXCEPTIONAL | TOTAL |
|------------------------|--------------|-----------|---------------|-------------|
| | SENIOR YEARS | | SPECIAL NEEDS | K-S4 F.T.E. |
| DIVISION / DISTRICT | TECHNOLOGY | TOTAL | CLASSES | ENROLMENT |
| BEAUTIFUL PLAINS | | 1,523.0 | 39.0 | 1,562.0 |
| BORDER LAND | 118.4 | 2,375.2 | | 2,375.2 |
| BRANDON | 325.7 | 6,887.0 | 222.0 | 7,109.0 |
| D.S.F.M. | | 4,200.2 | 72.0 | 4,272.2 |
| EVERGREEN | | 1,661.5 | | 1,661.5 |
| FLIN FLON | 12.0 | 1,383.9 | 8.0 | 1,391.9 |
| FORT LA BOSSE | 30.0 | 1,579.0 | | 1,579.0 |
| FRONTIER | 20.0 | 5,855.1 | 4.0 | 5,859.1 |
| GARDEN VALLEY | 91.3 | 2,941.5 | 68.4 | 3,009.9 |
| HANOVER | 306.6 | 6,321.5 | 6.0 | 6,327.5 |
| INTERLAKE | | 3,298.5 | 25.0 | 3,323.5 |
| KELSEY | | 1,640.0 | 52.0 | 1,692.0 |
| LAKESHORE | 40.0 | 1,327.5 | | 1,327.5 |
| LORD SELKIRK | 278.0 | 4,618.5 | 42.0 | 4,660.5 |
| LOUIS RIEL | 230.0 | 14,846.5 | 169.0 | 15,015.5 |
| MOUNTAIN VIEW | 176.7 | 3,279.2 | 21.0 | 3,300.2 |
| MYSTERY LAKE | 172.9 | 3,150.0 | 98.0 | 3,248.0 |
| PARK WEST | | 2,083.0 | | 2,083.0 |
| PEMBINA TRAILS | | 13,111.0 | 48.0 | 13,159.0 |
| PINE CREEK | | 1,274.5 | | 1,274.5 |
| PORTAGE LA PRAIRIE | 60.4 | 3,296.8 | 106.0 | 3,402.8 |
| PRAIRIE ROSE | | 2,322.0 | | 2,322.0 |
| PRAIRIE SPIRIT | | 2,524.3 | | 2,524.3 |
| RED RIVER VALLEY | 22.8 | 2,180.0 | 9.0 | 2,189.0 |
| RIVER EAST TRANSCONA | 388.0 | 17,605.5 | 236.0 | 17,841.5 |
| ROLLING RIVER | 16.4 | 2,090.3 | 3.2 | 2,093.5 |
| SEINE RIVER | | 3,369.3 | | 3,369.3 |
| SEVEN OAKS | 136.5 | 8,461.0 | 44.0 | 8,505.0 |
| SOUTHWEST HORIZON | | 1,820.0 | | 1,820.0 |
| ST. JAMES-ASSINIBOIA | 616.4 | 8,830.4 | 134.0 | 8,964.4 |
| SUNRISE | | 4,760.6 | 21.4 | 4,782.0 |
| SWAN VALLEY | 139.7 | 1,870.6 | | 1,870.6 |
| TURTLE MOUNTAIN | | 1,209.0 | | 1,209.0 |
| TURTLE RIVER | | 790.5 | | 790.5 |
| WESTERN | 18.0 | 1,455.2 | 7.0 | 1,462.2 |
| WINNIPEG | 586.0 | 30,006.6 | 1,012.0 | 31,018.6 |
| WPG. TECHNICAL COLLEGE | 594.4 | 622.0 | | 622.0 |
| PROVINCE | 4,380.1 | 176,570.7 | 2,447.0 | 179,017.7 |
| PINE FALLS | | 145.0 | | 145.0 |
| WHITESHELL | | 276.5 | | 276.5 |

$\label{eq:encount} \textbf{ENROLMENTS-HEADCOUNT}, \textbf{FRAME AND ELIGIBLE} \\ \textbf{ACTUAL}$

| | | SEPT. 30, 2003 | | SEPT. 30, 2003 | SEPT. 30, 2002 | SEPT. 30, 2001 |
|------------------------|-----------|----------------|-----------|----------------|----------------|----------------|
| | | HEADCOUNT (1) | | FRAME (2) | ELIGIBLE (3) | ELIGIBLE (3) |
| | N-S4 | NURSERY | K-S4 | K-S4 F.T.E. | K-S4 | K-S4 |
| DIVISION / DISTRICT | ENROLMENT | ENROLMENT | ENROLMENT | ENROLMENT | ENROLMENT | ENROLMENT |
| BEAUTIFUL PLAINS | 1,617 | | 1,617 | 1,562.0 | 1,618.5 | 1,647.1 |
| BORDER LAND | 2,463 | | 2,463 | 2,375.2 | 2,315.0 | 2,325.5 |
| BRANDON | 7,364 | | 7,364 | 7,109.0 | 7,177.7 | 7,304.5 |
| D.S.F.M. | 4,468 | | 4,468 | 4,272.2 | 4,272.2 | 4,256.7 |
| EVERGREEN | 1,720 | | 1,720 | 1,661.5 | 1,648.4 | 1,634.4 |
| FLIN FLON | 1,437 | | 1,437 | 1,391.9 | 1,250.1 | 1,281.1 |
| FORT LA BOSSE | 1,615 | | 1,615 | 1,579.0 | 1,485.4 | 1,558.9 |
| FRONTIER | 6,455 | 358 | 6,097 | 5,859.1 | 3,260.0 | 3,371.4 |
| GARDEN VALLEY | 3,123 | | 3,123 | 3,009.9 | 2,927.2 | 2,834.9 |
| HANOVER | 6,585 | | 6,585 | 6,327.5 | 6,114.6 | 5,979.7 |
| INTERLAKE | 3,427 | | 3,427 | 3,323.5 | 3,309.1 | 3,417.1 |
| KELSEY | 1,764 | | 1,764 | 1,692.0 | 1,653.7 | 1,695.1 |
| LAKESHORE | 1,363 | | 1,363 | 1,327.5 | 1,371.1 | 1,381.5 |
| LORD SELKIRK | 4,805 | | 4,805 | 4,660.5 | 4,571.9 | 4,664.9 |
| LOUIS RIEL | 15,565 | | 15,565 | 15,015.5 | 14,933.0 | 14,848.0 |
| MOUNTAIN VIEW | 3,432 | | 3,432 | 3,300.2 | 3,203.1 | 3,284.0 |
| MYSTERY LAKE | 3,380 | | 3,380 | 3,248.0 | 3,266.5 | 3,259.6 |
| PARK WEST | 2,147 | | 2,147 | 2,083.0 | 1,990.2 | 1,999.5 |
| PEMBINA TRAILS | 14,307 | | 14,307 | 13,159.0 | 13,631.1 | 13,583.7 |
| PINE CREEK | 1,325 | | 1,325 | 13,139.0 | 1,282.5 | 1,300.2 |
| PORTAGE LA PRAIRIE | | | | | | |
| | 3,539 | | 3,539 | 3,402.8 | 3,298.9 | 3,407.6 |
| PRAIRIE ROSE | 2,421 | | 2,421 | 2,322.0 | 2,346.2 | 2,408.5 |
| PRAIRIE SPIRIT | 2,620 | | 2,620 | 2,524.3 | 2,493.2 | 2,603.6 |
| RED RIVER VALLEY | 2,254 | | 2,254 | 2,189.0 | 2,199.1 | 2,227.1 |
| RIVER EAST TRANSCONA | 18,291 | | 18,291 | 17,841.5 | 17,710.6 | 17,828.8 |
| ROLLING RIVER | 2,159 | | 2,159 | 2,093.5 | 2,023.5 | 2,035.6 |
| SEINE RIVER | 3,500 | | 3,500 | 3,369.3 | 3,380.4 | 3,492.7 |
| SEVEN OAKS | 8,829 | | 8,829 | 8,505.0 | 8,502.7 | 8,506.9 |
| SOUTHWEST HORIZON | 1,885 | | 1,885 | 1,820.0 | 1,812.7 | 1,833.6 |
| ST. JAMES-ASSINIBOIA | 9,326 | | 9,326 | 8,964.4 | 9,105.1 | 9,083.2 |
| SUNRISE | 4,977 | | 4,977 | 4,782.0 | 4,863.6 | 4,925.1 |
| SWAN VALLEY | 1,933 | | 1,933 | 1,870.6 | 1,804.0 | |
| TURTLE MOUNTAIN | 1,240 | | 1,240 | 1,209.0 | 1,217.0 | 1,240.7 |
| TURTLE RIVER | 825 | | 825 | 790.5 | 811.8 | 823.5 |
| WESTERN | 1,520 | | 1,520 | 1,462.2 | 1,448.0 | 1,443.5 |
| WINNIPEG | 34,381 | 1,853 | 32,528 | 31,018.6 | 30,428.1 | 30,416.1 |
| WPG. TECHNICAL COLLEGE | | | | 622.0 | | |
| PROVINCE | 188,062 | 2,211 | 185,851 | 179,017.7 | 174,726.2 | 175,746.5 |
| PINE FALLS | 151 | | 151 | 145.0 | 75.0 | 66.5 |
| WHITESHELL | 285 | | 285 | 276.5 | 241.5 | 238.1 |

⁽¹⁾ Pupils taught in schools, whether or not they are counted for grant purposes.

⁽²⁾ The total number of pupils enrolled in schools adjusted for full time equivalence (F.T.E.). Full time equivalent means pupils are counted on the basis of time attending school - eg. Kindergarten as 1/2. This total is the same as reported on page 7.

⁽³⁾ Provincially supported pupils (actual September 30, 2002 for 2003/04 and actual September 30, 2001 for 2002/03).

PUPIL / TEACHER RATIOS ACTUAL SEPTEMBER 30, 2003

| | FRAME PUPIL / T | EACHER RATIOS |
|------------------------|-----------------|---------------|
| | REGULAR | |
| DIVISION / DISTRICT | INSTRUCTION (1) | EDUCATOR (2) |
| BEAUTIFUL PLAINS | 17.4 | 14.9 |
| BORDER LAND | 16.6 | 14.1 |
| BRANDON | 18.1 | 14.5 |
| D.S.F.M. | 14.9 | 11.9 |
| EVERGREEN | 19.1 | 15.7 |
| FLIN FLON | 18.1 | 15.1 |
| FORT LA BOSSE | 16.5 | 13.9 |
| FRONTIER | 15.3 | 12.2 |
| GARDEN VALLEY | 19.1 | 16.4 |
| HANOVER | 20.5 | 17.8 |
| INTERLAKE | 18.8 | 15.0 |
| KELSEY | 17.5 | 14.3 |
| LAKESHORE | 17.3 | 14.1 |
| LORD SELKIRK | 18.4 | 15.3 |
| LOUIS RIEL | 19.3 | 15.2 |
| MOUNTAIN VIEW | 17.0 | 14.1 |
| MYSTERY LAKE | 16.6 | 13.3 |
| PARK WEST | 16.3 | 13.7 |
| PEMBINA TRAILS | 18.3 | 14.5 |
| PINE CREEK | 17.0 | 14.4 |
| PORTAGE LA PRAIRIE | 17.9 | 14.7 |
| PRAIRIE ROSE | 16.5 | 14.1 |
| PRAIRIE SPIRIT | 15.7 | 13.5 |
| RED RIVER VALLEY | 18.5 | 15.4 |
| RIVER EAST TRANSCONA | 18.7 | 15.0 |
| ROLLING RIVER | 16.3 | 13.8 |
| SEINE RIVER | 19.1 | 15.5 |
| SEVEN OAKS | 18.5 | 15.1 |
| SOUTHWEST HORIZON | 16.8 | 14.2 |
| ST. JAMES-ASSINIBOIA | 18.0 | 15.0 |
| SUNRISE | 17.7 | 14.1 |
| SWAN VALLEY | 17.6 | 15.1 |
| TURTLE MOUNTAIN | 15.8 | 13.7 |
| TURTLE RIVER | 16.4 | 13.8 |
| WESTERN | 19.3 | 16.3 |
| WINNIPEG | 18.9 | 15.1 |
| WPG. TECHNICAL COLLEGE | 18.1 | 16.6 |
| PROVINCE | 18.1 | 14.7 |
| PINE FALLS | 14.1 | 12.9 |
| WHITESHELL | 14.3 | 11.7 |

⁽¹⁾ Based on object code 330 instructional-teaching personnel and F.T.E. students in Function 100. Included are teachers in physical education, music, ESL, etc. in addition to regular classroom teachers. School-based administrative personnel are excluded.

⁽²⁾ Based on total instructional-teaching (excluding Community Education and Adult Learning Centres) as well as school-based administrative staff - eg. department heads, coordinators, principals and vice-principals - and K-S4 F.T.E. enrolment. Division administrators (Function 500) are excluded. While this definition is consistent with Statistics Canada's, the provincial ratio may not agree exactly due to different data sources.

CONSOLIDATED EXPENDITURES BY FUNCTION AND OBJECT

OBJECT

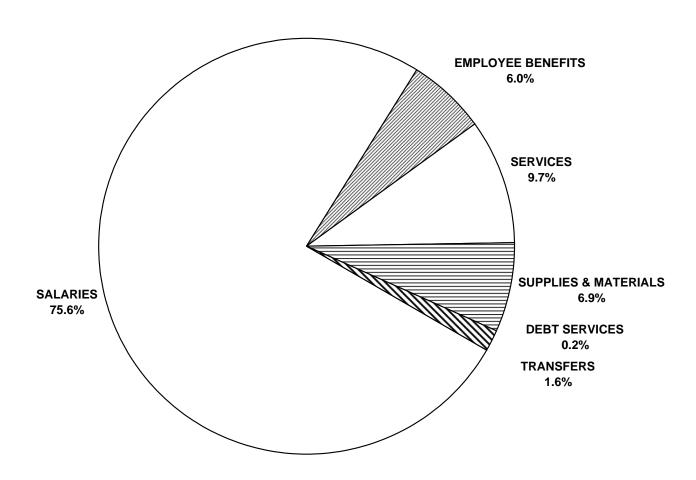
| | | EMPLOYEE | | SUPPLIES AND | DEBT | | 1 |
|-------------------------------------|---------------|-------------|-------------|-----------------|--------------|---------------------------|---------------|
| FUNCTION | SALARIES | BENEFITS | SERVICES | MATERIALS | SERVICES | TRANSFERS | TOTALS |
| 1 511511511 | 0,12,11120 | 52.112.11.0 | 02:(1:020 | III/(I EI(I)(EG | 02.1(1).02.0 | 110.0001 2000 | 1017120 |
| 100 REGULAR INSTRUCTION | 695,933,687 | 45,839,460 | 19,848,116 | 57,136,784 | | | 818,758,047 |
| 200 EXCEPTIONAL | 173,355,349 | 16,247,088 | 9,159,606 | 3,094,398 | | | 201,856,441 |
| 300 ADULT LEARNING CENTRES | 4,647,348 | 382,144 | 1,176,126 | 496,885 | | 34,800 ⁽¹⁾ | 6,737,303 |
| 400 COMMUNITY EDUCATION & SERVICES | 7,816,587 | 646,355 | 1,034,065 | 602,503 | | | 10,099,510 |
| 500 DIVISIONAL ADMINISTRATION | 30,672,932 | 3,638,218 | 10,757,648 | 3,323,145 | | (34,800) ⁽¹⁾ | 48,357,143 |
| 600 INSTRUCTIONAL AND PUPIL SUPPORT | | | | | | | |
| SERVICES | 53,218,835 | 4,028,917 | 8,110,809 | 6,747,176 | | | 72,105,738 |
| 700 TRANSPORTATION OF PUPILS | 25,991,268 | 3,379,158 | 14,846,337 | 10,185,788 | | | 54,402,551 |
| 800 OPERATIONS AND MAINTENANCE | 71,543,992 | 10,388,485 | 72,199,122 | 15,630,228 | | | 169,761,826 |
| 900 FISCAL | | | | | 2,189,250 | 22,518,905 ⁽²⁾ | 24,708,155 |
| | l l | l | | | | l | 1 |
| TOTALS | 1,063,179,998 | 84,549,824 | 137,131,829 | 97,216,907 | 2,189,250 | 22,518,905 | 1,406,786,714 |

⁽¹⁾ Reallocation of administration costs associated with Adult Learning Centre operations from Function 500 to Function 300.

⁽²⁾ Health and Education Support Levy.

.

2003/04 OPERATING FUND EXPENDITURE BY OBJECT



CONSOLIDATED EXPENDITURES BY 2ND LEVEL OBJECT AS A PERCENTAGE OF TOTAL OPERATING FUND EXPENDITURES

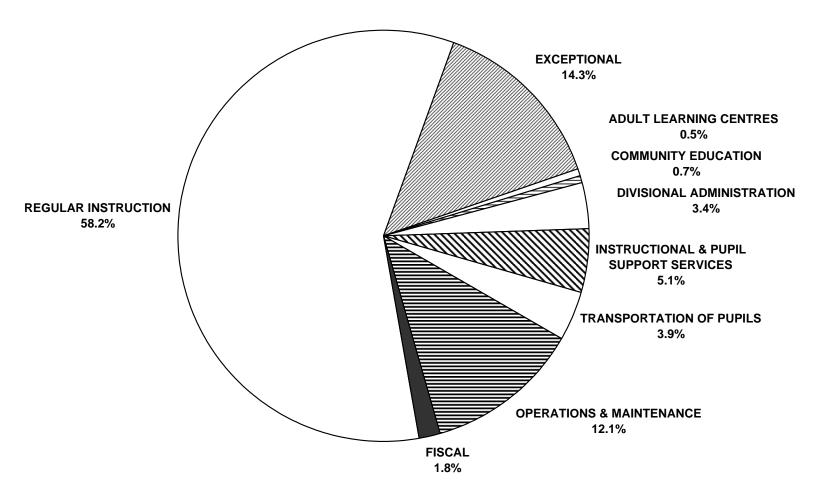
| | FUNCTION | | | | | | | | | |
|---------------------------------------|-------------|-------|-------------|-------|----------------|------|------------|-------|-------------|------|
| | REGULA | R | | | ADULT LEARNING | | COMMUNI | TY | DIVISIONA | ιL |
| | INSTRUCTI | ON | EXCEPTION | NAL | CENTRE | S | EDUCATIO | ON | ADMINISTRA' | TION |
| OBJECT | AMOUNT | % | AMOUNT | % | AMOUNT | % | AMOUNT | % | AMOUNT | % |
| SALARIES | | | | | | | | | | |
| TRUSTEES REMUNERATION | | | | | | | | | 2,877,273 | |
| EXECUTIVE, MANAGERIAL & SUPERVISORY | 56,556,432 | 4.0% | 5,347,717 | 0.4% | 501,657 | 0.0% | 785,026 | 0.1% | 13,950,009 | 1.0% |
| INSTRUCTIONAL - TEACHING | 586,520,901 | 41.7% | 67,773,525 | 4.8% | 2,654,350 | 0.2% | 4,525,390 | 0.3% | | |
| INSTRUCTIONAL - OTHER | 17,345,577 | 1.2% | 80,668,670 | 5.7% | 1,125,053 | 0.1% | 821,232 | 0.1% | | |
| TECHNICAL, SPECIALIZED AND SERVICE | 2,751,117 | 0.2% | 1,485,388 | 0.1% | 140,081 | 0.0% | 981,709 | 0.1% | 2,585,035 | 0.2% |
| SECRETARIAL, CLERICAL AND OTHER | 25,448,299 | 1.8% | 1,995,455 | 0.1% | 219,939 | 0.0% | 527,108 | 0.0% | 10,684,536 | 0.8% |
| CLINICIAN | | | 16,067,206 | 1.1% | | | 142,777 | | | |
| INFORMATION TECHNOLOGY | 7,311,361 | 0.5% | 17,388 | 0.0% | 6,268 | 0.0% | 33,345 | 0.0% | 576,079 | 0.0% |
| TOTAL SALARIES | 695,933,687 | 49.5% | 173,355,349 | 12.3% | 4,647,348 | 0.3% | 7,816,587 | 0.6% | 30,672,932 | 2.2% |
| EMPLOYEE BENEFITS AND ALLOWANCES | 45,839,460 | 3.3% | 16,247,088 | 1.2% | 382,144 | 0.0% | 646,355 | 0.0% | 3,638,218 | 0.3% |
| SERVICES | | | | | | | | | | |
| PROFESSIONAL, TECHNICAL & SPECIALIZED | 2,619,983 | 0.2% | 7,198,282 | 0.5% | 487,072 | 0.0% | 658,283 | 0.0% | 2,555,383 | 0.2% |
| COMMUNICATIONS | 3,560,941 | 0.3% | 205,527 | 0.0% | 45,226 | 0.0% | 42,283 | 0.0% | 1,160,695 | 0.1% |
| UTILITY SERVICES | | | | | 39,673 | 0.0% | | | | |
| TRAVEL AND MEETINGS | 1,655,101 | 0.1% | 1,236,788 | 0.1% | 64,595 | 0.0% | 71,603 | 0.0% | 1,927,440 | 0.1% |
| TRANSPORTATION OF PUPILS | | | | | | | | | | |
| TUITION | 357,110 | 0.0% | 71,344 | 0.0% | 6.298 | 0.0% | | | | |
| PRINTING AND BINDING | 854,829 | 0.1% | 26,575 | 0.0% | 549 | 0.0% | 119.805 | 0.0% | 246.473 | 0.0% |
| INSURANCE AND BOND PREMIUMS | , | | | 0.070 | 4,404 | 0.0% | , | 0.070 | 1,207,112 | 0.1% |
| MAINTENANCE AND REPAIR SERVICES | 2,432,525 | 0.2% | 51,830 | 0.0% | 18,411 | 0.0% | 4.443 | 0.0% | 370,099 | 0.0% |
| RENTALS | 3,550,345 | 0.3% | 97,709 | 0.0% | 466,785 | 0.0% | 28,256 | 0.0% | 169,724 | 0.0% |
| TAXES | .,,. | | - , | | 2,611 | 0.0% | -, | | , | |
| ADVERTISING | 394,515 | 0.0% | 43,446 | 0.0% | 13,179 | 0.0% | 74.763 | 0.0% | 352,315 | 0.0% |
| DUES AND FEES | 457,363 | 0.0% | 69,665 | 0.0% | 1,730 | 0.0% | 10,118 | 0.0% | 1,404,334 | 0.1% |
| PROFESSIONAL AND STAFF DEVELOPMENT | 422,130 | 0.0% | 135,023 | 0.0% | 5,493 | 0.0% | 17,622 | 0.0% | 693,439 | 0.0% |
| INFORMATION TECHNOLOGY SERVICES | 3,543,274 | 0.3% | 23,417 | 0.0% | 20,100 | 0.0% | 6,889 | 0.0% | 670,634 | 0.0% |
| TOTAL SERVICES | 19,848,116 | 1.4% | 9,159,606 | 0.7% | 1,176,126 | 0.1% | 1,034,065 | 0.1% | 10,757,648 | 0.8% |
| SUPPLIES AND EQUIPMENT | | | | | | | | | | |
| SUPPLIES | 21,395,331 | 1.5% | 1,771,848 | 0.1% | 135,105 | 0.0% | 373,065 | 0.0% | 1,459,403 | 0.1% |
| CURRICULAR AND MEDIA MATERIALS | 9,315,491 | 0.7% | 655,169 | 0.0% | 74,575 | 0.0% | 95,678 | 0.0% | 115,826 | 0.0% |
| MINOR EQUIPMENT | 8,058,472 | 0.6% | 265,380 | 0.0% | 114,974 | 0.0% | 31,225 | 0.0% | 439,141 | 0.0% |
| INVENTORY ADJUSTMENT | -6,481 | 0.0% | 120 | 0.0% | 9,630 | 0.0% | | | 40,738 | 0.0% |
| INFORMATION TECHNOLOGY EQUIPMENT | 18,373,971 | 1.3% | 401,881 | 0.0% | 162,601 | 0.0% | 102,535 | 0.0% | 1,268,037 | 0.1% |
| TOTAL SUPPLIES AND EQUIPMENT | 57,136,784 | 4.1% | 3,094,398 | 0.2% | 496,885 | 0.0% | 602,503 | 0.0% | 3,323,145 | 0.2% |
| TRANSFERS | | | | | | T | | | | |
| RECHARGE (1) | | | | | 34,800 | | | | -34,800 | |
| TOTAL TRANSFERS | | | | | 34,800 | | | | -34,800 | |
| PROVINCE | 818,758,047 | 58.2% | 201,856,441 | 14.3% | 6,737,303 | 0.5% | 10,099,510 | 0.7% | 48,357,143 | 3.4% |

⁽¹⁾ Reallocation of administration costs associated with Adult Learning Centre operations from Function 500 to Function 300.

CONSOLIDATED EXPENDITURES BY 2ND LEVEL OBJECT AS A PERCENTAGE OF TOTAL OPERATING FUND EXPENDITURES

| | | | FU | NCTION | | | | | | |
|---------------------------------------|-------------------|------|------------|--------|-------------|-------|------------|------|---------------|--------|
| | INSTRUCTIONAL & P | UPIL | TRANSPORTA | TION | OPERATIONS | AND | | | | |
| | SUPPORT SERVIC | ES | OF PUPILS | s | MAINTENAN | CE | FISCA | L | TOTAL | |
| OBJECT | AMOUNT | % | AMOUNT | % | AMOUNT | % | AMOUNT | % | AMOUNT | % |
| SALARIES | | | | | | | | | | |
| TRUSTEES REMUNERATION | | | | | | | | | 2,877,273 | 0.2% |
| EXECUTIVE, MANAGERIAL & SUPERVISORY | 1,772,414 | 0.1% | 1,537,827 | 0.1% | 3,059,013 | 0.2% | | | 83,510,095 | 5.9% |
| INSTRUCTIONAL - TEACHING | 36,265,332 | 2.6% | | | | | | | 697,739,498 | 49.6% |
| INSTRUCTIONAL - OTHER | 7,209,372 | 0.5% | 162,241 | 0.0% | | | | | 107,332,145 | 7.6% |
| TECHNICAL, SPECIALIZED AND SERVICE | 4,904,447 | 0.3% | 23,488,502 | 1.7% | 67,522,561 | 4.8% | | | 103,858,840 | 7.4% |
| SECRETARIAL, CLERICAL AND OTHER | 2,805,162 | 0.2% | 802,698 | 0.1% | 923,367 | 0.1% | | | 43,406,564 | 3.1% |
| CLINICIAN | | | | | | | | | 16,209,983 | 1.2% |
| INFORMATION TECHNOLOGY | 262,108 | 0.0% | | | 39,051 | 0.0% | | | 8,245,600 | 0.6% |
| TOTAL SALARIES | 53,218,835 | 3.8% | 25,991,268 | 1.8% | 71,543,992 | 5.1% | | | 1,063,179,998 | 75.6% |
| EMPLOYEE BENEFITS AND ALLOWANCES | 4,028,917 | 0.3% | 3,379,158 | 0.2% | 10,388,485 | 0.7% | | | 84,549,824 | 6.0% |
| SERVICES | | | | | | | | | | |
| PROFESSIONAL, TECHNICAL & SPECIALIZED | 1,369,554 | 0.1% | 165,778 | 0.0% | 3,198,580 | 0.2% | | | 18,252,915 | 1.3% |
| COMMUNICATIONS | 122,180 | 0.0% | 237,192 | 0.0% | 554,185 | 0.0% | | | 5,928,229 | 0.4% |
| UTILITY SERVICES | | | | | 38,587,102 | 2.7% | | | 38,626,775 | 2.7% |
| TRAVEL AND MEETINGS | 736,271 | 0.1% | 802,735 | 0.1% | 500,289 | 0.0% | | | 6,994,821 | 0.5% |
| TRANSPORTATION OF PUPILS | | | 11,076,891 | 0.8% | | | | | 11,076,891 | 0.8% |
| TUITION | | | | | | | | | 434,752 | 0.0% |
| PRINTING AND BINDING | 88,343 | 0.0% | | | | | | | 1,336,574 | 0.1% |
| INSURANCE AND BOND PREMIUMS | 4,403 | 0.0% | 869,453 | 0.1% | 5,344,950 | 0.4% | | | 7,430,322 | 0.5% |
| MAINTENANCE AND REPAIR SERVICES | 455,922 | 0.0% | 1,249,334 | 0.1% | 18,065,403 | 1.3% | | | 22,647,967 | 1.6% |
| RENTALS | 140,838 | 0.0% | 243,843 | 0.0% | 1,953,826 | 0.1% | | | 6,651,327 | 0.5% |
| TAXES | | | | | 3,717,206 | 0.3% | | | 3,719,817 | 0.3% |
| ADVERTISING | 26,434 | 0.0% | 28,303 | 0.0% | 41,377 | 0.0% | | | 974,332 | 0.1% |
| DUES AND FEES | 130,331 | 0.0% | 36,208 | 0.0% | 41,851 | 0.0% | | | 2,151,600 | 0.2% |
| PROFESSIONAL AND STAFF DEVELOPMENT | 4,733,596 | 0.3% | 115,195 | 0.0% | 156,307 | 0.0% | | | 6,278,805 | 0.4% |
| INFORMATION TECHNOLOGY SERVICES | 302,937 | 0.0% | 21,405 | 0.0% | 38,046 | 0.0% | | | 4,626,702 | 0.3% |
| TOTAL SERVICES | 8,110,809 | 0.6% | 14,846,337 | 1.1% | 72,199,122 | 5.1% | | | 137,131,829 | 9.7% |
| SUPPLIES AND EQUIPMENT | | | | | | | | | | |
| SUPPLIES | 2,904,617 | 0.2% | 9,801,788 | 0.7% | 13,576,071 | 1.0% | | | 51,417,228 | 3.7% |
| CURRICULAR AND MEDIA MATERIALS | 2,736,063 | 0.2% | 13,057 | 0.0% | 32,920 | 0.0% | | | 13,038,779 | 0.9% |
| MINOR EQUIPMENT | 272,269 | 0.0% | 296,266 | 0.0% | 1,908,214 | 0.1% | | | 11,385,941 | 0.8% |
| INVENTORY ADJUSTMENT | | | -13,796 | 0.0% | 21,352 | 0.0% | | | 51,563 | 0.0% |
| INFORMATION TECHNOLOGY EQUIPMENT | 834,227 | 0.1% | 88,473 | 0.0% | 91,671 | 0.0% | | | 21,323,396 | 1.5% |
| TOTAL SUPPLIES AND EQUIPMENT | 6,747,176 | 0.5% | 10,185,788 | 0.7% | 15,630,228 | 1.1% | | | 97,216,907 | 6.9% |
| TRANSFERS | | | | | | | | [| | |
| DEBT SERVICES | | | | | | | 2,189,250 | 0.2% | 2,189,250 | 0.2% |
| OTHER GOVERNMENT AUTHORITIES | | | | | | | 22,518,905 | 1.6% | 22,518,905 | 1.6% |
| TOTAL TRANSFERS | | | | | | | 24,708,155 | 1.8% | 24,708,155 | 1.8% |
| PROVINCE | 72,105,738 | 5.1% | 54,402,551 | 3.9% | 169,761,826 | 12.1% | 24,708,155 | 1.8% | 1,406,786,714 | 100.0% |

2003/04 OPERATING FUND EXPENDITURE BY FUNCTION



| | | | | | | | ADULT LEARN | IING |
|------------------------|-------------|---------|-------|-------------|--------|-------|-------------|------|
| | REGULAR IN | ISTRUCT | ION | EXCEP | TIONAL | | CENTRES | |
| | | | PER | | | PER | | |
| DIVISION / DISTRICT | AMOUNT | % | PUPIL | AMOUNT | % | PUPIL | AMOUNT | % |
| BEAUTIFUL PLAINS | 6,857,214 | 60.1% | 4,502 | 1,381,579 | 12.1% | 884 | | |
| BORDER LAND | 11,014,669 | 57.4% | 4,637 | 2,437,404 | 12.7% | 1,026 | 496,711 | 2.6% |
| BRANDON | 29,647,436 | 60.6% | 4,305 | 7,378,504 | 15.1% | 1,038 | | |
| D.S.F.M. | 24,256,979 | 57.3% | 5,775 | 4,968,176 | 11.7% | 1,163 | | |
| EVERGREEN | 7,455,736 | 57.1% | 4,487 | 1,538,199 | 11.8% | 926 | 105,628 | 0.8% |
| FLIN FLON | 6,539,276 | 61.0% | 4,725 | 1,204,091 | 11.2% | 865 | | |
| FORT LA BOSSE | 7,217,579 | 58.5% | 4,571 | 1,455,064 | 11.8% | 922 | 813 | 0.0% |
| FRONTIER | 33,305,832 | 45.3% | 5,688 | 9,857,105 | 13.4% | 1,682 | 1,220,097 | 1.7% |
| GARDEN VALLEY | 11,858,366 | 64.6% | 4,031 | 2,505,794 | 13.7% | 833 | | |
| HANOVER | 23,851,881 | 65.0% | 3,773 | 3,747,160 | 10.2% | 592 | | |
| INTERLAKE | 14,124,543 | 58.7% | 4,282 | 2,908,806 | 12.1% | 875 | | |
| KELSEY | 7,268,856 | 53.9% | 4,432 | 2,096,416 | 15.5% | 1,239 | 437,569 | 3.2% |
| LAKESHORE | 6,384,500 | 56.4% | 4,809 | 1,410,006 | 12.5% | 1,062 | 147,683 | 1.3% |
| LORD SELKIRK | 20,979,917 | 60.2% | 4,543 | 4,530,525 | 13.0% | 972 | 305,980 | 0.9% |
| LOUIS RIEL | 66,840,056 | 60.5% | 4,502 | 16,742,647 | 15.2% | 1,115 | | |
| MOUNTAIN VIEW | 15,600,546 | 57.6% | 4,757 | 3,391,284 | 12.5% | 1,028 | 70,000 | 0.3% |
| MYSTERY LAKE | 16,073,976 | 59.3% | 5,103 | 4,133,392 | 15.2% | 1,273 | | |
| PARK WEST | 9,829,478 | 59.0% | 4,719 | 1,612,692 | 9.7% | 774 | | |
| PEMBINA TRAILS | 61,304,743 | 60.2% | 4,676 | 16,253,571 | 16.0% | 1,235 | | |
| PINE CREEK | 5,760,777 | 58.6% | 4,520 | 1,017,005 | 10.4% | 798 | | |
| PORTAGE LA PRAIRIE | 14,842,405 | 59.5% | 4,502 | 3,601,866 | 14.5% | 1,059 | 107,485 | 0.4% |
| PRAIRIE ROSE | 11,555,544 | 62.4% | 4,977 | 1,780,843 | 9.6% | 767 | 221,357 | 1.2% |
| PRAIRIE SPIRIT | 13,227,813 | 60.2% | 5,240 | 2,563,630 | 11.7% | 1,016 | | |
| RED RIVER VALLEY | 10,105,145 | 59.5% | 4,635 | 1,741,853 | 10.3% | 796 | 96,691 | 0.6% |
| RIVER EAST TRANSCONA | 76,200,539 | 60.4% | 4,328 | 18,513,126 | 14.7% | 1,038 | 769,141 | 0.6% |
| ROLLING RIVER | 10,384,896 | 62.2% | 4,968 | 1,476,555 | 8.8% | 705 | 132,476 | 0.8% |
| SEINE RIVER | 14,501,297 | 57.5% | 4,304 | 3,276,009 | 13.0% | 972 | 287,590 | 1.1% |
| SEVEN OAKS | 38,939,882 | 59.7% | 4,602 | 9,193,016 | 14.1% | 1,081 | 37,577 | 0.1% |
| SOUTHWEST HORIZON | 8,824,725 | 57.6% | 4,849 | 1,787,724 | 11.7% | 982 | 15,425 | 0.1% |
| ST. JAMES-ASSINIBOIA | 41,521,073 | 63.2% | 4,702 | 8,499,220 | 12.9% | 948 | 341,000 | 0.5% |
| SUNRISE | 22,877,690 | 58.5% | 4,806 | 4,442,049 | 11.4% | 929 | 1,037,251 | 2.7% |
| SWAN VALLEY | 8,890,228 | 58.8% | 4,753 | 1,913,004 | 12.7% | 1,023 | | |
| TURTLE MOUNTAIN | 5,308,552 | 57.5% | 4,391 | 1,251,286 | 13.5% | 1,035 | 165,296 | 1.8% |
| TURTLE RIVER | 3,834,362 | 55.6% | 4,851 | 831,610 | 12.1% | 1,052 | | |
| WESTERN | 6,092,661 | 58.3% | 4,187 | 1,192,024 | 11.4% | 815 | 318,599 | 3.0% |
| WINNIPEG | 142,247,712 | 54.7% | 4,741 | 49,113,196 | 18.9% | 1,583 | 422,934 | 0.2% |
| WPG. TECHNICAL COLLEGE | 3,231,163 | 55.2% | 5,195 | 110,010 | 1.9% | 177 | | |
| PROVINCE | 818,758,047 | 58.2% | 4,637 | 201,856,441 | 14.3% | 1,128 | 6,737,303 | 0.5% |
| PINE FALLS | 863,165 | 68.7% | 5,953 | 96,827 | 7.7% | 668 | | |
| WHITESHELL | 1,529,848 | 63.2% | | 270,036 | 11.2% | 977 | | |

| | COMMUNITY EDU | CATION | DIVIS | SIONAL | | INSTRUCTIO | NAL & P | JPIL |
|------------------------|---------------|--------|------------|----------|-------|------------|---------|-------|
| | AND SERVIC | ES | ADMINIS | STRATION | ١ | SUPPORT | SERVICE | S |
| | | | | | PER | | | PER |
| DIVISION / DISTRICT | AMOUNT | % | AMOUNT | % | PUPIL | AMOUNT | % | PUPIL |
| BEAUTIFUL PLAINS | 2,932 | 0.0% | 430,327 | 3.8% | 275 | 375,054 | 3.3% | 240 |
| BORDER LAND | 18,089 | 0.1% | 661,902 | 3.5% | 279 | 539,597 | 2.8% | 227 |
| BRANDON | 69,001 | 0.1% | 1,864,841 | 3.8% | 262 | 2,972,371 | 6.1% | 418 |
| D.S.F.M. | 140,270 | 0.3% | 1,693,998 | 4.0% | 397 | 2,524,579 | 6.0% | 591 |
| EVERGREEN | 169,427 | 1.3% | 516,521 | 4.0% | 311 | 530,462 | 4.1% | 319 |
| FLIN FLON | 5,000 | 0.0% | 497,154 | 4.6% | 357 | 484,055 | 4.5% | 348 |
| FORT LA BOSSE | 21,937 | 0.2% | 492,036 | 4.0% | 312 | 447,338 | 3.6% | 283 |
| FRONTIER | 986,331 | 1.3% | 4,069,375 | 5.5% | 695 | 4,335,810 | 5.9% | 740 |
| GARDEN VALLEY | 10,895 | 0.1% | 577,432 | 3.1% | 192 | 690,935 | 3.8% | 230 |
| HANOVER | 115,185 | 0.3% | 1,004,545 | 2.7% | 159 | 1,361,598 | 3.7% | 215 |
| INTERLAKE | 76,869 | 0.3% | 823,416 | 3.4% | 248 | 1,250,014 | 5.2% | 376 |
| KELSEY | 55,204 | 0.4% | 476,359 | 3.5% | 282 | 845,273 | 6.3% | 500 |
| LAKESHORE | 114,574 | 1.0% | 379,506 | 3.4% | 286 | 450,969 | 4.0% | 340 |
| LORD SELKIRK | 297,351 | 0.9% | 1,010,400 | 2.9% | 217 | 1,423,093 | 4.1% | 305 |
| LOUIS RIEL | 450,709 | 0.4% | 3,254,784 | 2.9% | 217 | 7,302,111 | 6.6% | 486 |
| MOUNTAIN VIEW | 22,961 | 0.1% | 1,005,200 | 3.7% | 305 | 1,387,783 | 5.1% | 421 |
| MYSTERY LAKE | 25,379 | 0.1% | 994,088 | 3.7% | 306 | 1,726,805 | 6.4% | 532 |
| PARK WEST | 9,558 | 0.1% | 683,989 | 4.1% | 328 | 602,842 | 3.6% | 289 |
| PEMBINA TRAILS | 191,657 | 0.2% | 3,344,065 | 3.3% | 254 | 6,769,715 | 6.6% | 514 |
| PINE CREEK | 4,702 | 0.0% | 426,541 | 4.3% | 335 | 397,038 | 4.0% | 312 |
| PORTAGE LA PRAIRIE | 14,819 | 0.1% | 813,908 | 3.3% | 239 | 1,177,112 | 4.7% | 346 |
| PRAIRIE ROSE | 15,642 | 0.1% | 672,710 | 3.6% | 290 | 619,216 | 3.3% | 267 |
| PRAIRIE SPIRIT | 11,730 | 0.1% | 665,494 | 3.0% | 264 | 683,608 | 3.1% | 271 |
| RED RIVER VALLEY | 13,142 | 0.1% | 602,924 | 3.6% | 275 | 595,071 | 3.5% | 272 |
| RIVER EAST TRANSCONA | 726,560 | 0.6% | 3,902,442 | 3.1% | 219 | 7,509,076 | 6.0% | 421 |
| ROLLING RIVER | 9,359 | 0.1% | 601,643 | 3.6% | 287 | 735,438 | 4.4% | 351 |
| SEINE RIVER | 13,310 | 0.1% | 1,008,684 | 4.0% | 299 | 1,109,087 | 4.4% | 329 |
| SEVEN OAKS | 427,416 | 0.7% | 2,041,450 | 3.1% | 240 | 3,737,840 | 5.7% | 439 |
| SOUTHWEST HORIZON | 54,246 | 0.4% | 641,786 | 4.2% | 353 | 608,197 | 4.0% | 334 |
| ST. JAMES-ASSINIBOIA | 484,276 | 0.7% | 2,332,415 | 3.5% | 260 | 2,654,210 | 4.0% | 296 |
| SUNRISE | 109,231 | 0.3% | 1,348,700 | 3.4% | 282 | 1,779,414 | 4.6% | 372 |
| SWAN VALLEY | 47,950 | 0.3% | 568,164 | 3.8% | 304 | 480,538 | 3.2% | 257 |
| TURTLE MOUNTAIN | 5,198 | 0.1% | 441,233 | 4.8% | 365 | 326,199 | 3.5% | 270 |
| TURTLE RIVER | | | 264,098 | 3.8% | 334 | 228,629 | 3.3% | 289 |
| WESTERN | 133,736 | 1.3% | 367,596 | 3.5% | 251 | 582,116 | 5.6% | 398 |
| WINNIPEG | 4,915,163 | 1.9% | 7,224,285 | 2.8% | 233 | 12,114,688 | 4.7% | 391 |
| WPG. TECHNICAL COLLEGE | 329,701 | 5.6% | 687,932 | 11.7% | 1,106 | 747,857 | 12.8% | 1,202 |
| PROVINCE | 10,099,510 | 0.7% | 48,391,943 | 3.4% | 270 | 72,105,738 | 5.1% | 403 |
| PINE FALLS | 478 | 0.0% | 56,913 | 4.5% | 393 | 32,283 | 2.6% | 223 |
| WHITESHELL | 2,939 | 0.1% | 127,928 | 5.3% | 463 | 111,989 | 4.6% | 405 |

| | TRANSP | ORTATIO | ON | OPERAT | IONS AN | ID | | | |
|------------------------|------------|---------|-------|-------------|---------|-------|------------|------|-------|
| | OF P | UPILS | | MAINT | ENANCE | | FI | SCAL | |
| | | | PER | | | PER | | | PER |
| DIVISION / DISTRICT | AMOUNT | % | PUPIL | AMOUNT | % | PUPIL | AMOUNT | % | PUPIL |
| BEAUTIFUL PLAINS | 831,561 | 7.3% | 532 | 1,328,139 | 11.6% | 850 | 206,658 | 1.8% | 132 |
| BORDER LAND | 1,411,481 | 7.4% | 594 | 2,232,067 | 11.6% | 940 | 361,936 | 1.9% | 152 |
| BRANDON | 1,250,559 | 2.6% | 176 | 4,907,886 | 10.0% | 690 | 844,123 | 1.7% | 119 |
| D.S.F.M. | 3,503,911 | 8.3% | 820 | 4,588,256 | 10.8% | 1,074 | 683,949 | 1.6% | 160 |
| EVERGREEN | 874,804 | 6.7% | 527 | 1,633,400 | 12.5% | 983 | 244,153 | 1.9% | 147 |
| FLIN FLON | 190,485 | 1.8% | 137 | 1,580,624 | 14.8% | 1,136 | 212,734 | 2.0% | 153 |
| FORT LA BOSSE | 1,077,968 | 8.7% | 683 | 1,380,764 | 11.2% | 874 | 251,344 | 2.0% | 159 |
| FRONTIER | 5,294,484 | 7.2% | 904 | 13,266,918 | 18.1% | 2,264 | 1,153,577 | 1.6% | 197 |
| GARDEN VALLEY | 704,972 | 3.8% | 234 | 1,650,133 | 9.0% | 548 | 348,081 | 1.9% | 116 |
| HANOVER | 1,899,638 | 5.2% | 300 | 4,021,687 | 11.0% | 636 | 679,859 | 1.9% | 107 |
| INTERLAKE | 1,657,985 | 6.9% | 499 | 2,772,572 | 11.5% | 834 | 458,337 | 1.9% | 138 |
| KELSEY | 367,505 | 2.7% | 217 | 1,674,983 | 12.4% | 990 | 259,662 | 1.9% | 153 |
| LAKESHORE | 1,174,390 | 10.4% | 885 | 1,047,241 | 9.3% | 789 | 203,690 | 1.8% | 153 |
| LORD SELKIRK | 1,729,179 | 5.0% | 371 | 3,885,013 | 11.2% | 834 | 669,053 | 1.9% | 144 |
| LOUIS RIEL | 1,555,028 | 1.4% | 104 | 12,654,539 | 11.5% | 843 | 1,680,792 | 1.5% | 112 |
| MOUNTAIN VIEW | 1,915,225 | 7.1% | 580 | 3,149,825 | 11.6% | 954 | 532,608 | 2.0% | 161 |
| MYSTERY LAKE | 122,976 | 0.5% | 38 | 3,538,489 | 13.1% | 1,089 | 492,538 | 1.8% | 152 |
| PARK WEST | 1,792,072 | 10.7% | 860 | 1,876,226 | 11.3% | 901 | 266,998 | 1.6% | 128 |
| PEMBINA TRAILS | 1,419,789 | 1.4% | 108 | 10,600,325 | 10.4% | 806 | 1,971,163 | 1.9% | 150 |
| PINE CREEK | 921,799 | 9.4% | 723 | 1,126,554 | 11.5% | 884 | 170,205 | 1.7% | 134 |
| PORTAGE LA PRAIRIE | 749,497 | 3.0% | 220 | 3,181,787 | 12.8% | 935 | 437,096 | 1.8% | 128 |
| PRAIRIE ROSE | 1,317,461 | 7.1% | 567 | 2,033,844 | 11.0% | 876 | 306,674 | 1.7% | 132 |
| PRAIRIE SPIRIT | 1,991,015 | 9.1% | 789 | 2,447,650 | 11.1% | 970 | 387,467 | 1.8% | 153 |
| RED RIVER VALLEY | 1,672,538 | 9.9% | 764 | 1,840,658 | 10.8% | 841 | 306,200 | 1.8% | 140 |
| RIVER EAST TRANSCONA | 2,344,103 | 1.9% | 131 | 14,099,024 | 11.2% | 790 | 2,114,100 | 1.7% | 118 |
| ROLLING RIVER | 1,197,948 | 7.2% | 572 | 1,827,125 | 10.9% | 873 | 327,192 | 2.0% | 156 |
| SEINE RIVER | 1,631,655 | 6.5% | 484 | 2,978,716 | 11.8% | 884 | 417,925 | 1.7% | 124 |
| SEVEN OAKS | 1,932,952 | 3.0% | 227 | 7,797,239 | 11.9% | 917 | 1,158,869 | 1.8% | 136 |
| SOUTHWEST HORIZON | 1,425,106 | 9.3% | 783 | 1,682,488 | 11.0% | 924 | 291,409 | 1.9% | 160 |
| ST. JAMES-ASSINIBOIA | 1,018,094 | 1.5% | 114 | 7,713,573 | 11.7% | 860 | 1,140,462 | 1.7% | 127 |
| SUNRISE | 3,162,086 | 8.1% | 661 | 3,606,913 | 9.2% | 754 | 759,764 | 1.9% | 159 |
| SWAN VALLEY | 1,161,680 | 7.7% | 621 | 1,814,214 | 12.0% | 970 | 237,770 | 1.6% | 127 |
| TURTLE MOUNTAIN | 696,974 | 7.5% | 576 | 859,919 | 9.3% | 711 | 180,715 | 2.0% | 149 |
| TURTLE RIVER | 704,406 | 10.2% | 891 | 920,756 | 13.4% | 1,165 | 111,320 | 1.6% | 141 |
| WESTERN | 424,180 | 4.1% | 290 | 1,157,819 | 11.1% | 792 | 190,939 | 1.8% | 131 |
| WINNIPEG | 3,277,045 | 1.3% | 106 | 36,241,394 | 13.9% | 1,168 | 4,541,248 | 1.7% | 146 |
| WPG. TECHNICAL COLLEGE | | | | 643,067 | 11.0% | 1,034 | 107,545 | 1.8% | 173 |
| PROVINCE | 54,402,551 | 3.9% | 304 | 169,761,826 | 12.1% | 948 | 24,708,155 | 1.8% | 138 |
| PINE FALLS | 52,736 | 4.2% | 364 | 154,788 | 12.3% | 1,068 | | | |
| WHITESHELL | 26,211 | 1.1% | 95 | 313,997 | 13.0% | | 37,705 | 1.6% | 136 |

| | FUNCTION 100: REGUL | _AR INSTRUCT | TION | | | |
|------------------------|---------------------|--------------|-------|-------------|--------------|-------|
| | | | | | R YEARS | |
| | ADMIN | IISTRATION | | TECHNOLO | GY EDUCATION | ON |
| | | | PER | | | PER |
| DIVISION / DISTRICT | AMOUNT | % | PUPIL | AMOUNT | % | PUPIL |
| BEAUTIFUL PLAINS | 619,664 | 5.4% | 407 | | | |
| BORDER LAND | 1,280,244 | 6.7% | 539 | 562,338 | 2.9% | 4,749 |
| BRANDON | 2,993,627 | 6.1% | 435 | 1,899,209 | 3.9% | 5,831 |
| D.S.F.M. | 3,496,678 | 8.3% | 833 | | | |
| EVERGREEN | 937,962 | 7.2% | 565 | | | |
| FLIN FLON | 921,572 | 8.6% | 666 | 68,788 | 0.6% | 5,732 |
| FORT LA BOSSE | 776,252 | 6.3% | 492 | 134,375 | 1.1% | 4,479 |
| FRONTIER | 3,794,805 | 5.2% | 648 | 176,030 | 0.2% | 8,802 |
| GARDEN VALLEY | 1,023,657 | 5.6% | 348 | 549,880 | 3.0% | 6,024 |
| HANOVER | 2,312,950 | 6.3% | 366 | 1,300,818 | 3.5% | 4,243 |
| INTERLAKE | 1,781,904 | 7.4% | 540 | | | |
| KELSEY | 782,505 | 5.8% | 477 | | | |
| LAKESHORE | 695,205 | 6.1% | 524 | 230,151 | 2.0% | 5,754 |
| LORD SELKIRK | 2,341,744 | 6.7% | 507 | 1,293,440 | 3.7% | 4,653 |
| LOUIS RIEL | 9,191,334 | 8.3% | 619 | 1,058,450 | 1.0% | 4,602 |
| MOUNTAIN VIEW | 1,854,607 | 6.8% | 566 | 761,301 | 2.8% | 4,308 |
| MYSTERY LAKE | 1,877,959 | 6.9% | 596 | 828,656 | 3.1% | 4,793 |
| PARK WEST | 880,140 | 5.3% | 423 | , | 0,0 | , |
| PEMBINA TRAILS | 7,543,980 | 7.4% | 575 | | | |
| PINE CREEK | 578,071 | 5.9% | 454 | | | |
| PORTAGE LA PRAIRIE | 1,830,736 | 7.3% | 555 | 391,534 | 1.6% | 6,482 |
| PRAIRIE ROSE | 1,171,205 | 6.3% | 504 | ,,,,,,, | 110,70 | -, - |
| PRAIRIE SPIRIT | 1,313,623 | 6.0% | 520 | | | |
| RED RIVER VALLEY | 1,317,357 | 7.8% | 604 | 174,956 | 1.0% | 7,674 |
| RIVER EAST TRANSCONA | 9,257,561 | 7.3% | 526 | 2,197,994 | 1.7% | 5,665 |
| ROLLING RIVER | 1,060,016 | 6.4% | 507 | 116,819 | 0.7% | 7,123 |
| SEINE RIVER | 2,080,905 | 8.2% | 618 | 1,1 | J., 70 | , - |
| SEVEN OAKS | 5,170,897 | 7.9% | 611 | 480,343 | 0.7% | 3,519 |
| SOUTHWEST HORIZON | 778,567 | 5.1% | 428 | , | J., 70 | -,- |
| ST. JAMES-ASSINIBOIA | 3,436,101 | 5.2% | 389 | 2,613,010 | 4.0% | 4,239 |
| SUNRISE | 2,364,126 | 6.0% | 497 | , , , , , , | | , |
| SWAN VALLEY | 967,347 | 6.4% | 517 | 742,239 | 4.9% | 5,313 |
| TURTLE MOUNTAIN | 520,688 | 5.6% | 431 | , | | -,- |
| TURTLE RIVER | 361,211 | 5.2% | 457 | | | |
| WESTERN | 671,583 | 6.4% | 462 | 114,127 | 1.1% | 6,340 |
| WINNIPEG | 19,925,365 | 7.7% | 664 | 3,812,934 | 1.5% | 6,507 |
| WPG. TECHNICAL COLLEGE | 126,961 | 2.2% | 204 | 2,957,200 | 50.5% | 4,975 |
| PROVINCE | 98,039,109 | 7.0% | 555 | 22,464,592 | 1.6% | 5,129 |
| PINE FALLS | 36,801 | 2.9% | 254 | | i | |
| WHITESHELL | 207,030 | 8.6% | 749 | | | |

| | FUNCTION 100: | REGULA | R INSTRU | CTION (CONT'D |) | | | | |
|------------------------|---------------|--------|----------|---------------|--------|--------------------|------------|--------|-------|
| | | | | SINGLE TRAC | к ѕсно | OLS ⁽¹⁾ | | | |
| | ENGLISH | LANGUA | GE | FRA | NÇAIS | | FRENCH | IMMERS | ION |
| | | | PER | | | PER | | | PER |
| DIVISION / DISTRICT | AMOUNT | % | PUPIL | AMOUNT | % | PUPIL | AMOUNT | % | PUPIL |
| BEAUTIFUL PLAINS | 6,237,550 | 54.7% | 4,096 | | | | | | |
| BORDER LAND | 8,983,240 | 46.9% | 4,035 | | | | 188,847 | 1.0% | 6,253 |
| BRANDON | 20,878,652 | 42.7% | 3,788 | | | | | | |
| D.S.F.M. | | | | 20,760,301 | 49.0% | 4,943 | | | |
| EVERGREEN | 6,517,774 | 49.9% | 3,923 | | | | | | |
| FLIN FLON | 3,981,938 | 37.2% | 4,101 | | | | | | |
| FORT LA BOSSE | 6,306,952 | 51.1% | 4,072 | | | | | | |
| FRONTIER | 29,334,997 | 39.9% | 5,027 | | | | | | |
| GARDEN VALLEY | 10,284,829 | 56.1% | 3,608 | | | | | | |
| HANOVER | 20,238,113 | 55.2% | 3,365 | | | | | | |
| INTERLAKE | 12,342,639 | 51.3% | 3,742 | | | | | | |
| KELSEY | 4,306,613 | 31.9% | 3,799 | | | | | | |
| LAKESHORE | 5,459,144 | 48.3% | 4,240 | | | | | | |
| LORD SELKIRK | 12,551,473 | 36.0% | 4,173 | | | | 805,510 | 2.3% | 3,988 |
| LOUIS RIEL | 43,604,588 | 39.5% | 3,974 | 1,362,398 | 1.2% | 3,692 | 11,623,286 | 10.5% | 3,549 |
| MOUNTAIN VIEW | 11,257,250 | 41.6% | 4,278 | 1,002,000 | 1.2/0 | 0,002 | 413,834 | 1.5% | 3,728 |
| MYSTERY LAKE | 11,632,898 | 42.9% | 4,620 | | | | 410,004 | 1.576 | 0,720 |
| PARK WEST | 8,949,338 | 53.7% | 4,296 | | | | | | |
| PEMBINA TRAILS | 37,339,710 | | 4,290 | | | | 5,117,121 | 5.0% | 4,110 |
| PINE CREEK | 5,182,706 | 36.7% | 4,066 | | | | 5,117,121 | 5.0% | 4,110 |
| PORTAGE LA PRAIRIE | | 52.8% | | | | | | | |
| | 11,033,527 | 44.3% | 3,988 | | | | 400 500 | 0.00/ | 4 600 |
| PRAIRIE ROSE | 8,929,522 | 48.2% | 4,404 | | | | 480,562 | 2.6% | 4,688 |
| PRAIRIE SPIRIT | 9,902,379 | 45.1% | 4,749 | 0.45.000 | | 5 000 | 261,441 | 1.2% | 4,842 |
| RED RIVER VALLEY | 6,904,750 | 40.7% | 3,849 | 645,922 | 3.8% | 5,666 | 1,062,160 | 6.3% | 4,261 |
| RIVER EAST TRANSCONA | 41,781,699 | 33.1% | 3,765 | | | | 3,705,545 | 2.9% | 3,612 |
| ROLLING RIVER | 9,208,061 | 55.2% | 4,440 | | | | | | |
| SEINE RIVER | 5,803,629 | 23.0% | 3,704 | | | | 2,316,341 | 9.2% | 3,835 |
| SEVEN OAKS | 18,246,918 | 28.0% | 4,061 | | | | 853,081 | 1.3% | 4,298 |
| SOUTHWEST HORIZON | 8,046,158 | 52.5% | 4,421 | | | | | | |
| ST. JAMES-ASSINIBOIA | 26,556,021 | 40.4% | 4,390 | | | | 3,174,894 | 4.8% | 4,245 |
| SUNRISE | 14,157,614 | 36.2% | 4,496 | | | | | | |
| SWAN VALLEY | 6,009,929 | 39.8% | 4,206 | | | | | | |
| TURTLE MOUNTAIN | 4,787,864 | 51.8% | 3,960 | | | | | | |
| TURTLE RIVER | 3,256,940 | 47.2% | 4,407 | 216,211 | 3.1% | 4,198 | | | |
| WESTERN | 2,422,168 | 23.2% | 3,862 | | | | | | |
| WINNIPEG | 94,890,700 | 36.5% | 4,132 | | | | 3,509,332 | 1.3% | 4,143 |
| WPG. TECHNICAL COLLEGE | 147,002 | 2.5% | 5,326 | | | | | | |
| PROVINCE | 537,475,285 | 38.2% | 4,099 | 22,984,832 | 1.6% | 4,855 | 33,511,954 | 2.4% | 3,855 |
| PINE FALLS | 826,364 | 65.7% | 5,699 | | | | | | |
| WHITESHELL | 1,322,818 | | | | | | | | |

⁽¹⁾ 90% or more of Regular Instruction enrolment is in one language.

| | FUNCTION 100 | : REGUL | AR INSTR | UCTION (C | O'TNC) | | | |
|------------------------|--------------|---------|----------|-----------|-------------|--------------------|--------------|-------|
| | | | | DUAL | TRACK SCHOO | DLS ⁽¹⁾ | | |
| | | | | NO. OF | | % IN DUAL TE | RACK SCHOOLS | |
| |] | | PER | F.T.E. | | | FRENCH | |
| DIVISION / DISTRICT | AMOUNT | % | PUPIL | PUPILS | ENGLISH | FRANÇAIS | IMMERSION | OTHER |
| BEAUTIFUL PLAINS | | | | | | | | |
| BORDER LAND | | | | | | | | |
| BRANDON | 3,875,948 | 7.9% | 3,691 | 1,050.0 | 58.7% | | 41.3% | |
| D.S.F.M. | | | | | | | | |
| EVERGREEN | | | | | | | | |
| FLIN FLON | 1,566,978 | 14.6% | 3,908 | 401.0 | 75.1% | | 24.9% | |
| FORT LA BOSSE | | | | | | | | |
| FRONTIER | | | | | | | | |
| GARDEN VALLEY | | | | | | | | |
| HANOVER | | | | | | | | |
| INTERLAKE | | | | | | | | |
| KELSEY | 2,179,738 | 16.2% | 4,304 | 506.5 | 72.4% | | 27.6% | |
| LAKESHORE | | | | | | | | |
| LORD SELKIRK | 3,987,750 | 11.4% | 3,526 | 1,131.0 | 84.9% | | 5.7% | 9.5% |
| LOUIS RIEL | | | | | | | | |
| MOUNTAIN VIEW | 1,313,554 | 4.9% | 3,649 | 360.0 | 62.8% | | 11.1% | 26.1% |
| MYSTERY LAKE | 1,734,463 | 6.4% | 3,779 | 459.0 | 50.5% | | 49.5% | |
| PARK WEST | | | | | | | | |
| PEMBINA TRAILS | 11,303,932 | 11.1% | 3,767 | 3,000.5 | 76.7% | | 23.3% | |
| PINE CREEK | | | | | | | | |
| PORTAGE LA PRAIRIE | 1,586,608 | 6.4% | 3,376 | 470.0 | 61.3% | | 38.7% | |
| PRAIRIE ROSE | 974,255 | 5.3% | 5,074 | 192.0 | 63.5% | | 36.5% | |
| PRAIRIE SPIRIT | 1,750,370 | 8.0% | 4,545 | 385.1 | 42.4% | 40.0% | 17.7% | |
| RED RIVER VALLEY | | | | | | | | |
| RIVER EAST TRANSCONA | 19,257,740 | 15.3% | 3,781 | 5,093.5 | 65.0% | | 23.0% | 12.0% |
| ROLLING RIVER | | | | | | | | |
| SEINE RIVER | 4,300,422 | 17.0% | 3,588 | 1,198.5 | 65.0% | | 35.0% | |
| SEVEN OAKS | 14,188,643 | 21.7% | 3,905 | 3,633.0 | 75.3% | | 20.4% | 4.3% |
| SOUTHWEST HORIZON | 5 744 047 | | 4.050 | 4 440 5 | | | 00.50/ | |
| ST. JAMES-ASSINIBOIA | 5,741,047 | 8.7% | 4,053 | 1,416.5 | 63.5% | | 36.5% | |
| SUNRISE | 6,355,950 | 16.3% | 3,943 | 1,612.0 | 69.1% | | 26.6% | 4.3% |
| SWAN VALLEY | 1,170,713 | 7.7% | 3,877 | 302.0 | 64.9% | | 35.1% | |
| TURTLE MOUNTAIN | | | | | | | | |
| TURTLE RIVER | 2 004 702 | 07.00/ | 2 564 | 040.4 | 05.70/ | | 4.4.20/ | |
| WESTERN WINNIPEG | 2,884,783 | 27.6% | 3,561 | 810.1 | 85.7% | | 14.3% | E 00/ |
| WPG. TECHNICAL COLLEGE | 20,109,381 | 7.7% | 3,584 | 5,611.0 | 63.4% | | 31.6% | 5.0% |
| | | | | | | | | |
| PROVINCE | 104,282,275 | 7.4% | 3,774 | 27,631.7 | 68.3% | 0.6% | 26.4% | 4.8% |
| PINE FALLS | | | | | | | | |
| WHITESHELL | | | | | | | | |

⁽¹⁾ No one language program comprises 90% or more of Regular Instruction enrolment.

| | FUNCTION 200: | EXCEPT | IONAL | | | | | | |
|------------------------|---------------|---------|-------|-----------|---------|-------------------|------------|--------|-------|
| | ADMINIS | TRATIO | ٧/ | | | | CLINIC | AL AND | |
| | COORD | INATION | 1 | GIFTED EI | DUCATIO | ON ⁽¹⁾ | RELATED | SERVIC | ES |
| | | | PER | | | PER | | | PER |
| DIVISION / DISTRICT | AMOUNT | % | PUPIL | AMOUNT | % | PUPIL | AMOUNT | % | PUPIL |
| BEAUTIFUL PLAINS | 95,108 | 0.8% | 61 | | | | 135,577 | 1.2% | 87 |
| BORDER LAND | 178,042 | 0.9% | 75 | 9,193 | 0.0% | 4 | 473,320 | 2.5% | 199 |
| BRANDON | 198,657 | 0.4% | 28 | 134,553 | 0.3% | 19 | 946,529 | 1.9% | 133 |
| D.S.F.M. | 223,792 | 0.5% | 52 | | | | 513,073 | 1.2% | 120 |
| EVERGREEN | 140,057 | 1.1% | 84 | | | | 163,513 | 1.3% | 98 |
| FLIN FLON | 130,716 | 1.2% | 94 | | | | 88,655 | 0.8% | 64 |
| FORT LA BOSSE | 98,090 | 0.8% | 62 | | | | 261,758 | 2.1% | 166 |
| FRONTIER | 95,302 | 0.1% | 16 | | | | 1,759,468 | 2.4% | 300 |
| GARDEN VALLEY | 95,178 | 0.5% | 32 | 6,385 | 0.0% | 2 | 261,468 | 1.4% | 87 |
| HANOVER | 217,364 | 0.6% | 34 | 5,160 | 0.0% | 1 | 514,369 | 1.4% | 81 |
| INTERLAKE | 102,036 | 0.4% | 31 | | | | 343,716 | 1.4% | 103 |
| KELSEY | 95,589 | 0.7% | 56 | | | | 115,399 | 0.9% | 68 |
| LAKESHORE | 83,563 | 0.7% | 63 | | | | 171,775 | 1.5% | 129 |
| LORD SELKIRK | 130,252 | 0.4% | 28 | 8,108 | 0.0% | 2 | 687,276 | 2.0% | 147 |
| LOUIS RIEL | 514,836 | 0.5% | 34 | 140,359 | 0.1% | 9 | 2,141,984 | 1.9% | 143 |
| MOUNTAIN VIEW | 124,997 | 0.5% | 38 | | | | 359,095 | 1.3% | 109 |
| MYSTERY LAKE | 144,004 | 0.5% | 44 | | | | 481,256 | 1.8% | 148 |
| PARK WEST | 90,696 | 0.5% | 44 | | | | 207,110 | 1.2% | 99 |
| PEMBINA TRAILS | 411,953 | 0.4% | 31 | 652,994 | 0.6% | 50 | 1,944,466 | 1.9% | 148 |
| PINE CREEK | 100,931 | 1.0% | 79 | | | | 197,135 | 2.0% | 155 |
| PORTAGE LA PRAIRIE | 94,978 | 0.4% | 28 | 859 | 0.0% | 0 | 436,807 | 1.8% | 128 |
| PRAIRIE ROSE | 88,404 | 0.5% | 38 | 4,234 | 0.0% | 2 | 229,445 | 1.2% | 99 |
| PRAIRIE SPIRIT | 163,522 | 0.7% | 65 | | | | 236,992 | 1.1% | 94 |
| RED RIVER VALLEY | 120,232 | 0.7% | 55 | | | | 217,099 | 1.3% | 99 |
| RIVER EAST TRANSCONA | 525,026 | 0.4% | 29 | | | | 2,051,545 | 1.6% | 115 |
| ROLLING RIVER | 121,299 | 0.7% | 58 | | | | 132,333 | 0.8% | 63 |
| SEINE RIVER | 136,009 | 0.5% | 40 | | | | 343,119 | 1.4% | 102 |
| SEVEN OAKS | 233,513 | 0.4% | 27 | | | | 1,193,020 | 1.8% | 140 |
| SOUTHWEST HORIZON | 146,964 | 1.0% | 81 | 4,373 | 0.0% | 2 | 166,831 | 1.1% | 92 |
| ST. JAMES-ASSINIBOIA | 304,703 | 0.5% | 34 | 84,034 | 0.1% | 9 | 1,277,037 | 1.9% | 142 |
| SUNRISE | 114,905 | 0.3% | 24 | 128,701 | 0.3% | 27 | 452,716 | 1.2% | 95 |
| SWAN VALLEY | 103,179 | 0.7% | 55 | | | | 217,890 | 1.4% | 116 |
| TURTLE MOUNTAIN | 103,723 | 1.1% | 86 | 2,000 | 0.0% | 2 | 104,416 | 1.1% | 86 |
| TURTLE RIVER | 62,865 | 0.9% | 80 | | | | 84,237 | 1.2% | 107 |
| WESTERN | 63,446 | 0.6% | 43 | | | | 114,580 | 1.1% | 78 |
| WINNIPEG | 1,603,229 | 0.6% | 52 | 85,336 | 0.0% | 3 | 7,352,574 | 2.8% | 237 |
| WPG. TECHNICAL COLLEGE | | | | | | | | | |
| PROVINCE | 7,257,160 | 0.5% | 41 | 1,266,289 | 0.1% | 7 | 26,377,583 | 1.9% | 147 |
| PINE FALLS | | | | 32,446 | 2.6% | 224 | 24,839 | 2.0% | 171 |
| WHITESHELL | 31,785 | 1.3% | 115 | 32, 0 | 2.070 | 22-1 | 41,287 | 1.7% | |

⁽¹⁾ Does not include generalized enrichment activities undertaken by school divisions.

| | FUNCTION 200: | EXCEPT | IONAL (C | ONT'D) | | | | | |
|------------------------|----------------------|---------|----------|--------------|----------|--------|------------|--------|-------|
| | SPECIA | L NEEDS | s | STUDENTS V | VITH SPI | ECIAL | OTHER F | RESOUR | CE |
| | CLA | SSES | | NEEDS IN REG | ULAR C | LASSES | SER | VICES | |
| | | | PER | | | PER | | | PER |
| DIVISION / DISTRICT | AMOUNT | % | PUPIL | AMOUNT | % | PUPIL | AMOUNT | % | PUPIL |
| BEAUTIFUL PLAINS | 541,325 | 4.7% | 13,880 | 399,547 | 3.5% | 256 | 210,022 | 1.8% | 134 |
| BORDER LAND | | | | 876,857 | 4.6% | 369 | 899,992 | 4.7% | 379 |
| BRANDON | 2,075,948 | 4.2% | 9,351 | 2,025,019 | 4.1% | 285 | 1,997,798 | 4.1% | 281 |
| D.S.F.M. | 621,206 | 1.5% | 8,628 | 1,987,702 | 4.7% | 465 | 1,622,403 | 3.8% | 380 |
| EVERGREEN | | | | 603,815 | 4.6% | 363 | 630,814 | 4.8% | 380 |
| FLIN FLON | 114,569 | 1.1% | 14,321 | 412,283 | 3.8% | 296 | 457,868 | 4.3% | 329 |
| FORT LA BOSSE | | | | 387,188 | 3.1% | 245 | 708,028 | 5.7% | 448 |
| FRONTIER | 67,234 | 0.1% | 16,809 | 5,022,128 | 6.8% | 857 | 2,912,973 | 4.0% | 497 |
| GARDEN VALLEY | 728,542 | 4.0% | 10,651 | 747,873 | 4.1% | 248 | 666,348 | 3.6% | 221 |
| HANOVER | 155,421 | 0.4% | 25,904 | 1,432,205 | 3.9% | 226 | 1,422,641 | 3.9% | 225 |
| INTERLAKE | 504,085 | 2.1% | 20,163 | 570,953 | 2.4% | 172 | 1,388,016 | 5.8% | 418 |
| KELSEY | 591,092 | 4.4% | 11,367 | 809,050 | 6.0% | 478 | 485,286 | 3.6% | 287 |
| LAKESHORE | | | | 754,850 | 6.7% | 569 | 399,818 | 3.5% | 301 |
| LORD SELKIRK | 596,521 | 1.7% | 14,203 | 1,918,052 | 5.5% | 412 | 1,190,316 | 3.4% | 255 |
| LOUIS RIEL | 3,518,459 | 3.2% | 20,819 | 4,685,607 | 4.2% | 312 | 5,741,402 | 5.2% | 382 |
| MOUNTAIN VIEW | 291,714 | 1.1% | 13,891 | 1,572,281 | 5.8% | 476 | 1,043,197 | 3.9% | 316 |
| MYSTERY LAKE | 1,235,411 | 4.6% | 12,606 | 1,255,541 | 4.6% | 387 | 1,017,180 | 3.8% | 313 |
| PARK WEST | | | | 816,951 | 4.9% | 392 | 497,935 | 3.0% | 239 |
| PEMBINA TRAILS | 1,352,745 | 1.3% | 28,182 | 6,470,396 | 6.4% | 492 | 5,421,017 | 5.3% | 412 |
| PINE CREEK | | | | 321,333 | 3.3% | 252 | 397,606 | 4.0% | 312 |
| PORTAGE LA PRAIRIE | 973,473 | 3.9% | 9,184 | 1,248,688 | 5.0% | 367 | 847,061 | 3.4% | 249 |
| PRAIRIE ROSE | | | | 657,764 | 3.6% | 283 | 800,996 | 4.3% | 345 |
| PRAIRIE SPIRIT | | | | 957,580 | 4.4% | 379 | 1,205,536 | 5.5% | 478 |
| RED RIVER VALLEY | 192,531 | 1.1% | 21,392 | 551,963 | 3.3% | 252 | 660,028 | 3.9% | 302 |
| RIVER EAST TRANSCONA | 4,811,020 | 3.8% | 20,386 | 4,519,737 | 3.6% | 253 | 6,605,798 | 5.2% | 370 |
| ROLLING RIVER | 85,264 | 0.5% | 26,645 | 688,992 | 4.1% | 329 | 448,667 | 2.7% | 214 |
| SEINE RIVER | | | | 2,009,319 | 8.0% | 596 | 787,562 | 3.1% | 234 |
| SEVEN OAKS | 1,443,296 | 2.2% | 32,802 | 3,990,588 | 6.1% | 469 | 2,332,599 | 3.6% | 274 |
| SOUTHWEST HORIZON | | | | 953,938 | 6.2% | 524 | 515,618 | 3.4% | 283 |
| ST. JAMES-ASSINIBOIA | 2,669,713 | 4.1% | 19,923 | 2,574,789 | 3.9% | 287 | 1,588,944 | 2.4% | 177 |
| SUNRISE | 389,723 | 1.0% | 18,211 | 2,052,809 | 5.3% | 429 | 1,303,195 | 3.3% | 273 |
| SWAN VALLEY | | | | 1,172,256 | 7.8% | 627 | 419,679 | 2.8% | 224 |
| TURTLE MOUNTAIN | | | | 328,531 | 3.6% | 272 | 712,616 | 7.7% | 589 |
| TURTLE RIVER | | | | 359,400 | 5.2% | 455 | 325,108 | 4.7% | 411 |
| WESTERN | 142,276 | 1.4% | 20,325 | 366,173 | 3.5% | 250 | 505,549 | 4.8% | 346 |
| WINNIPEG | 18,453,689 | 7.1% | 18,235 | 5,566,566 | 2.1% | 179 | 16,051,802 | 6.2% | 517 |
| WPG. TECHNICAL COLLEGE | | | - | 110,010 | 1.9% | 177 | • | | |
| PROVINCE | 41,555,257 | 3.0% | 16,982 | 61,178,734 | 4.3% | 342 | 64,221,418 | 4.6% | 359 |
| PINE FALLS | | | | 3,029 | 0.2% | 21 | 36,513 | 2.9% | 252 |
| WHITESHELL | | | | 162,100 | 6.7% | | 34,864 | 1.4% | 126 |

| | FUNCTION 300: ADULT I | LEARNING CE | NTRES | |
|------------------------|-----------------------|-------------|------------|------|
| | ADMINISTRATI | | | |
| | AND OTHER | | INSTRUCTIO | N |
| | 72 611.2. | | | •• |
| DIVISION / DISTRICT | AMOUNT | % | AMOUNT | % |
| BEAUTIFUL PLAINS | | | | |
| BORDER LAND | 91,977 | 0.5% | 404,734 | 2.1% |
| BRANDON | | | | |
| D.S.F.M. | | | | |
| EVERGREEN | | | 105,628 | 0.8% |
| FLIN FLON | | | | |
| FORT LA BOSSE | | | 813 | 0.0% |
| FRONTIER | | | 1,220,097 | 1.7% |
| GARDEN VALLEY | | | | |
| HANOVER | | | | |
| INTERLAKE | | | | |
| KELSEY | 111,424 | 0.8% | 326,145 | 2.4% |
| LAKESHORE | 16,099 | 0.1% | 131,584 | 1.2% |
| LORD SELKIRK | 127,233 | 0.4% | 178,747 | 0.5% |
| LOUIS RIEL | | | | |
| MOUNTAIN VIEW | 4,900 | 0.0% | 65,100 | 0.2% |
| MYSTERY LAKE | | | | |
| PARK WEST | | | | |
| PEMBINA TRAILS | | | | |
| PINE CREEK | | | | |
| PORTAGE LA PRAIRIE | 26,748 | 0.1% | 80,737 | 0.3% |
| PRAIRIE ROSE | 58,753 | 0.3% | 162,604 | 0.9% |
| PRAIRIE SPIRIT | | | | |
| RED RIVER VALLEY | 96,691 | 0.6% | | |
| RIVER EAST TRANSCONA | 140,856 | 0.1% | 628,285 | 0.5% |
| ROLLING RIVER | 9,282 | 0.1% | 123,194 | 0.7% |
| SEINE RIVER | 100,412 | 0.4% | 187,178 | 0.7% |
| SEVEN OAKS | 37,577 | 0.1% | · | |
| SOUTHWEST HORIZON | | | 15,425 | 0.1% |
| ST. JAMES-ASSINIBOIA | | | 341,000 | 0.5% |
| SUNRISE | 319,107 | 0.8% | 718,144 | 1.8% |
| SWAN VALLEY | | | | |
| TURTLE MOUNTAIN | 25,934 | 0.3% | 139,362 | 1.5% |
| TURTLE RIVER | | | | |
| WESTERN | 93,712 | 0.9% | 224,887 | 2.2% |
| WINNIPEG | 104,424 | 0.0% | 318,510 | 0.1% |
| WPG. TECHNICAL COLLEGE | | | | |
| PROVINCE | 1,365,129 | 0.1% | 5,372,174 | 0.4% |
| PINE FALLS | | | | |
| WHITESHELL | | | | |

| | FUNCTION 400 | D: COMM | UNITY EDUCATI | ON AND | SERVICES | | | |
|------------------------|--------------|---------------|---------------|----------|---------------|----------|------------------|--------------|
| | CONTINU | ING | ENGLISH A | AS A | COMMUNITY SER | VICES | | |
| | EDUCATI | ON | SECOND LAN | GUAGE | & RECREATION | ON | PRE-KINDERGA | ARTEN |
| DIVISION / DISTRICT | AMOUNT | % | AMOUNT | % | AMOUNT | % | AMOUNT | % |
| BEAUTIFUL PLAINS | | | | | | | 2,932 | 0.0% |
| BORDER LAND | | | | | | | 18,089 | 0.1% |
| BRANDON | | | | | 41,623 | 0.1% | 27,378 | 0.1% |
| D.S.F.M. | | | | | | | 140,270 | 0.3% |
| EVERGREEN | 162,229 | 1.2% | | | | | 7,198 | 0.1% |
| FLIN FLON | , | | | | | | 5,000 | 0.0% |
| FORT LA BOSSE | | | | | | | 21,937 | 0.2% |
| FRONTIER | 14,774 | 0.0% | | | 280,503 | 0.4% | 691,054 | 0.9% |
| GARDEN VALLEY | , | 0.07.0 | | | | | 10,895 | 0.1% |
| HANOVER | 12,595 | 0.0% | | | | | 102,590 | 0.3% |
| INTERLAKE | 65,206 | 0.3% | | | | | 11,663 | 0.0% |
| KELSEY | 00,200 | 0.070 | | | 55,204 | 0.4% | 11,000 | 0.070 |
| LAKESHORE | 98,412 | 0.9% | | | 12,799 | 0.1% | 3,363 | 0.0% |
| LORD SELKIRK | 179,291 | 0.5% | | | 118,060 | 0.1% | 3,303 | 0.070 |
| LOUIS RIEL | 248,794 | 0.2% | 6,985 | 0.0% | 65,155 | 0.5% | 129,775 | 0.1% |
| MOUNTAIN VIEW | 240,734 | 0.270 | 0,505 | 0.070 | 05,105 | 0.170 | 22,961 | 0.1% |
| MYSTERY LAKE | | | | | 14,214 | 0.1% | 11,165 | 0.1% |
| PARK WEST | | | | | 14,214 | 0.176 | 9,558 | 0.0% |
| PEMBINA TRAILS | | | | | 152,008 | 0.1% | 39,649 | 0.1% |
| PINE CREEK | | | | | 132,000 | 0.176 | 4,702 | 0.0% |
| PORTAGE LA PRAIRIE | | | | | | | 14,819 | 0.0% |
| PRAIRIE ROSE | | | | | | | 15,642 | 0.1% |
| PRAIRIE SPIRIT | | | | | | | 11,730 | 0.1% |
| RED RIVER VALLEY | | | | | | | · | 0.1% |
| RIVER EAST TRANSCONA | 419,443 | 0.3% | 14,042 | 0.0% | 258,499 | 0.2% | 13,142 34,576 | 0.1% |
| ROLLING RIVER | 419,443 | 0.3% | 14,042 | 0.0% | 250,499 | 0.276 | · | |
| SEINE RIVER | | | | | | | 9,359 | 0.1% 0.1% |
| SEVEN OAKS | FC 177 | 0.40/ | | | 70 474 | 0.40/ | 13,310 | |
| SOUTHWEST HORIZON | 56,177 | 0.1% | | | 72,174 | 0.1% | 299,065 | 0.5% |
| ST. JAMES-ASSINIBOIA | 222 540 | 0.50/ | | | 00.460 | 0.40/ | 54,246 | 0.4% |
| | 332,549 | 0.5% | | | 98,462 | 0.1% | 53,265 | 0.1% |
| SUNRISE | 0.045 | 0.007 | | | | | 109,231 | 0.3% |
| SWAN VALLEY | 2,045 | 0.0% | | | | | 45,905 | 0.3% |
| TURTLE MOUNTAIN | | | | | | | 5,198 | 0.1% |
| TURTLE RIVER | | | | | 445 455 | 4 40 | 40.500 | 0.001 |
| WESTERN | | | 4.045.015 | 0.70 | 115,176 | 1.1% | 18,560 | 0.2% |
| WINNIPEG | 000 =5 / | 5.0 00 | 1,815,242 | 0.7% | 149,122 | 0.1% | 2,950,799 | 1.1% |
| WPG. TECHNICAL COLLEGE | 329,701 | 5.6% | | <u> </u> | | <u> </u> | | |
| PROVINCE | 1,921,216 | 0.1% | 1,836,269 | 0.1% | 1,432,999 | 0.1% | 4,909,026 | 0.3% |
| PINE FALLS | | | | | 478 | 0.0% | | |
| WHITESHELL | 2,939 | 0.1% | | | | | | |

| | FUNCTION 500 | : DIVISIO | NAL ADMI | NISTRATION | | | | | |
|------------------------|---------------------|-----------|----------|------------|---------|-------|------------|---------|-------|
| | | | | INSTRUCTIO | NAL MO | SMT. | BUSIN | ESS AND |) |
| | BOARD O | F TRUST | EES | AND ADMIN | IISTRAT | ION | ADMIN. | SERVICE | ≣S |
| | | | PER | | | PER | | | PER |
| DIVISION / DISTRICT | AMOUNT | % | PUPIL | AMOUNT | % | PUPIL | AMOUNT | % | PUPIL |
| BEAUTIFUL PLAINS | 86,945 | 0.8% | 56 | 97,859 | 0.9% | 63 | 234,922 | 2.1% | 150 |
| BORDER LAND | 130,681 | 0.7% | 55 | 105,009 | 0.5% | 44 | 420,305 | 2.2% | 177 |
| BRANDON | 212,250 | 0.4% | 30 | 549,643 | 1.1% | 77 | 910,302 | 1.9% | 128 |
| D.S.F.M. | 464,161 | 1.1% | 109 | 430,100 | 1.0% | 101 | 665,744 | 1.6% | 156 |
| EVERGREEN | 115,543 | 0.9% | 70 | 90,118 | 0.7% | 54 | 310,860 | 2.4% | 18 |
| FLIN FLON | 75,865 | 0.7% | 55 | 145,413 | 1.4% | 104 | 270,146 | 2.5% | 19 |
| FORT LA BOSSE | 132,724 | 1.1% | 84 | 125,285 | 1.0% | 79 | 200,421 | 1.6% | 12 |
| FRONTIER | 667,771 | 0.9% | 114 | 1,368,927 | 1.9% | 234 | 1,913,395 | 2.6% | 32 |
| GARDEN VALLEY | 116,147 | 0.6% | 39 | 106,050 | 0.6% | 35 | 345,996 | 1.9% | 115 |
| HANOVER | 145,069 | 0.4% | 23 | 256,049 | 0.7% | 40 | 577,956 | 1.6% | 9 |
| INTERLAKE | 149,077 | 0.6% | 45 | 276,090 | 1.1% | 83 | 389,326 | 1.6% | 117 |
| KELSEY | 67,365 | 0.5% | 40 | 52,073 | 0.4% | 31 | 356,921 | 2.6% | 21 |
| LAKESHORE | 69,387 | 0.6% | 52 | 96,223 | 0.9% | 72 | 213,896 | 1.9% | 16 |
| LORD SELKIRK | 182,274 | 0.5% | 39 | 238,697 | 0.7% | 51 | 582,449 | 1.7% | 12 |
| LOUIS RIEL | 396,730 | 0.4% | 26 | 652,211 | 0.6% | 43 | 2,076,123 | 1.9% | 13 |
| MOUNTAIN VIEW | 142,839 | 0.5% | 43 | 364,368 | 1.3% | 110 | 451,386 | 1.7% | 13 |
| MYSTERY LAKE | 163,876 | 0.6% | 50 | 237,479 | 0.9% | 73 | 592,733 | 2.2% | 18 |
| PARK WEST | 120,322 | 0.7% | 58 | 279,149 | 1.7% | 134 | 276,930 | 1.7% | 13 |
| PEMBINA TRAILS | 298,629 | 0.3% | 23 | 1,209,885 | 1.2% | 92 | 1,364,900 | 1.3% | 10 |
| PINE CREEK | 84,902 | 0.9% | 67 | 138,433 | 1.4% | 109 | 190,443 | 1.9% | 14 |
| PORTAGE LA PRAIRIE | 123,840 | 0.5% | 36 | 254,016 | 1.0% | 75 | 429,323 | 1.7% | 120 |
| PRAIRIE ROSE | 125,652 | 0.7% | 54 | 169,090 | 0.9% | 73 | 363,703 | 2.0% | 15 |
| PRAIRIE SPIRIT | 186,319 | 0.8% | 74 | 235,396 | 1.1% | 93 | 237,829 | 1.1% | 9 |
| RED RIVER VALLEY | 118,758 | 0.7% | 54 | 134,105 | 0.8% | 61 | 327,739 | 1.9% | 15 |
| RIVER EAST TRANSCONA | 310,653 | 0.2% | 17 | 1,201,127 | 1.0% | 67 | 1,747,874 | 1.4% | 9 |
| ROLLING RIVER | 150,073 | 0.9% | 72 | 149,654 | 0.9% | 71 | 301,916 | 1.8% | 14 |
| SEINE RIVER | 136,451 | 0.5% | 40 | 244,925 | 1.0% | 73 | 550,729 | 2.2% | 16 |
| SEVEN OAKS | 210,503 | 0.3% | 25 | 597,328 | 0.9% | 70 | 1,018,253 | 1.6% | 12 |
| SOUTHWEST HORIZON | 201,594 | 1.3% | 111 | 157,980 | 1.0% | 87 | 266,817 | 1.7% | 14 |
| ST. JAMES-ASSINIBOIA | 333,692 | 0.5% | 37 | 790,883 | 1.2% | 88 | 1,097,177 | 1.7% | 12 |
| SUNRISE | 147,535 | 0.4% | 31 | 423,410 | 1.1% | 89 | 719,548 | 1.8% | 15 |
| SWAN VALLEY | 110,794 | 0.7% | 59 | 155,933 | 1.0% | 83 | 275,550 | 1.8% | 14 |
| TURTLE MOUNTAIN | 93,967 | 1.0% | 78 | 101,773 | 1.1% | 84 | 245,493 | 2.7% | 20 |
| TURTLE RIVER | 57,535 | 0.8% | 73 | 38,082 | 0.6% | 48 | 160,370 | 2.3% | 20 |
| WESTERN | 73,066 | 0.7% | 50 | 103,302 | 1.0% | 71 | 176,966 | 1.7% | 12 |
| WINNIPEG | 576,693 | 0.2% | | 1,483,939 | 0.6% | 48 | 4,111,665 | 1.6% | 13 |
| WPG. TECHNICAL COLLEGE | 6,425 | 0.1% | | 99,655 | 1.7% | 160 | 338,774 | 5.8% | 54 |
| PROVINCE | 6,786,107 | 0.5% | 38 | 13,159,659 | 0.9% | 74 | 24,714,880 | 1.8% | 13 |
| PINE FALLS | 15,672 | 1.2% | 108 | 22,015 | 1.8% | 152 | 19,226 | 1.5% | 133 |
| WHITESHELL | 32,431 | 1.3% | | 34,166 | 1.4% | | 55,330 | 2.3% | 20 |

| FUNCTION 500: (CONT'D) | | | | | | | |
|---------------------------------|-------------------|----------------|-------|--|--|--|--|
| | MANAGEMENT | | | | | | |
| | INFORM | MATION SERVICE | s | | | | |
| | | | PER | | | | |
| DIVISION / DISTRICT | AMOUNT | % | PUPIL | | | | |
| BEAUTIFUL PLAINS | 10,601 | 0.1% | 7 | | | | |
| BORDER LAND | 5,907 | 0.0% | 2 | | | | |
| BRANDON | 192,646 | 0.4% | 27 | | | | |
| D.S.F.M. | 133,993 | 0.3% | 31 | | | | |
| EVERGREEN | | | | | | | |
| FLIN FLON | 5,730 | 0.1% | 4 | | | | |
| FORT LA BOSSE | 33,606 | 0.3% | 21 | | | | |
| FRONTIER | 119,282 | 0.2% | 20 | | | | |
| GARDEN VALLEY | 9,239 | 0.1% | 3 | | | | |
| HANOVER | 25,471 | 0.1% | 4 | | | | |
| INTERLAKE | 8,923 | 0.0% | 3 | | | | |
| KELSEY | | | | | | | |
| LAKESHORE | | | | | | | |
| LORD SELKIRK | 6,980 | 0.0% | 1 | | | | |
| LOUIS RIEL | 129,720 | 0.1% | 9 | | | | |
| MOUNTAIN VIEW | 46,607 | 0.2% | 14 | | | | |
| MYSTERY LAKE | | | | | | | |
| PARK WEST | 7,588 | 0.0% | 4 | | | | |
| PEMBINA TRAILS | 470,651 | 0.5% | 36 | | | | |
| PINE CREEK | 12,763 | 0.1% | 10 | | | | |
| PORTAGE LA PRAIRIE | 6,729 | 0.0% | 2 | | | | |
| PRAIRIE ROSE | 14,265 | 0.1% | 6 | | | | |
| PRAIRIE SPIRIT RED RIVER VALLEY | 5,950 | 0.0% | 10 | | | | |
| RIVER EAST TRANSCONA | 22,322 642,788 | 0.1% 0.5% | 36 | | | | |
| ROLLING RIVER | 042,700 | 0.5% | 30 | | | | |
| SEINE RIVER | 76,579 | 0.3% | 23 | | | | |
| SEVEN OAKS | 215,366 | 0.3% | 25 | | | | |
| SOUTHWEST HORIZON | 15,395 | 0.1% | 8 | | | | |
| ST. JAMES-ASSINIBOIA | 110,663 | 0.2% | 12 | | | | |
| SUNRISE | 58,207 | 0.1% | 12 | | | | |
| SWAN VALLEY | 25,887 | 0.2% | 14 | | | | |
| TURTLE MOUNTAIN | , | | | | | | |
| TURTLE RIVER | 8,111 | 0.1% | 10 | | | | |
| WESTERN | 14,262 | 0.1% | 10 | | | | |
| WINNIPEG | 1,051,988 | 0.4% | 34 | | | | |
| WPG. TECHNICAL COLLEGE | 243,078 | 4.2% | 391 | | | | |
| PROVINCE | 3,731,297 | 0.3% | 21 | | | | |
| PINE FALLS | | | | | | | |
| WHITESHELL | 6,001 | 0.2% | 22 | | | | |

| | FUNCTION 600: | INSTRU | CTIONAL 8 | & PUPIL SUPPOR | T SERVI | CES | | | |
|------------------------|---------------|---------|-----------|----------------|---------|--------|------------|--------|----------|
| | CURRICULUM | I CONSU | JLTING | CURRICULUN | I CONSU | ILTING | LIBI | RARY/ | |
| | AND DEVELO | PMENT A | ADMIN. | AND DEV | ELOPME | NT | MEDIA | CENTRE | <u> </u> |
| | | | PER | | | PER | | | PER |
| DIVISION / DISTRICT | AMOUNT | % | PUPIL | AMOUNT | % | PUPIL | AMOUNT | % | PUPIL |
| BEAUTIFUL PLAINS | | | | | | | 142,301 | 1.2% | 91 |
| BORDER LAND | | | | | | | 217,632 | 1.1% | 92 |
| BRANDON | | | | 121,106 | 0.2% | 17 | 1,008,966 | 2.1% | 142 |
| D.S.F.M. | 108,217 | 0.3% | 25 | 417,672 | 1.0% | 98 | 1,023,025 | 2.4% | 239 |
| EVERGREEN | | | | 132,304 | 1.0% | 80 | 144,844 | 1.1% | 87 |
| FLIN FLON | | | | | | | 132,222 | 1.2% | 95 |
| FORT LA BOSSE | 32,602 | 0.3% | 21 | 37,795 | 0.3% | 24 | 191,592 | 1.6% | 121 |
| FRONTIER | | | | 1,335,358 | 1.8% | 228 | 1,357,034 | 1.8% | 232 |
| GARDEN VALLEY | | | | | | | 278,305 | 1.5% | 92 |
| HANOVER | 11,838 | 0.0% | 2 | 49,255 | 0.1% | 8 | 496,532 | 1.4% | 78 |
| INTERLAKE | | | | | | | 432,144 | 1.8% | 130 |
| KELSEY | 53,017 | 0.4% | 31 | 208,196 | 1.5% | 123 | 202,773 | 1.5% | 120 |
| LAKESHORE | | | | | | | 154,585 | 1.4% | 116 |
| LORD SELKIRK | | | | 278,697 | 0.8% | 60 | 490,212 | 1.4% | 105 |
| LOUIS RIEL | 103,567 | 0.1% | 7 | 542,384 | 0.5% | 36 | 2,727,426 | 2.5% | 182 |
| MOUNTAIN VIEW | 10,475 | 0.0% | 3 | 74,771 | 0.3% | 23 | 370,850 | 1.4% | 112 |
| MYSTERY LAKE | 19,996 | 0.1% | 6 | 169,820 | 0.6% | 52 | 719,552 | 2.7% | 222 |
| PARK WEST | | | | 69,063 | 0.4% | 33 | 191,391 | 1.1% | 92 |
| PEMBINA TRAILS | 266,947 | 0.3% | 20 | 356,552 | 0.4% | 27 | 2,668,397 | 2.6% | 203 |
| PINE CREEK | | | | | | | 232,104 | 2.4% | 182 |
| PORTAGE LA PRAIRIE | | | | 55,883 | 0.2% | 16 | 434,556 | 1.7% | 128 |
| PRAIRIE ROSE | 38,238 | 0.2% | 16 | 46,482 | 0.3% | 20 | 222,302 | 1.2% | 96 |
| PRAIRIE SPIRIT | 18,610 | 0.1% | 7 | 68,328 | 0.3% | 27 | 288,770 | 1.3% | 114 |
| RED RIVER VALLEY | 13,870 | 0.1% | 6 | | | | 200,760 | 1.2% | 92 |
| RIVER EAST TRANSCONA | 206,631 | 0.2% | 12 | 1,181,236 | 0.9% | 66 | 3,208,212 | 2.5% | 180 |
| ROLLING RIVER | 31,387 | 0.2% | 15 | 117,852 | 0.7% | 56 | 205,544 | 1.2% | 98 |
| SEINE RIVER | | | | 61,593 | 0.2% | 18 | 414,675 | 1.6% | 123 |
| SEVEN OAKS | 51,583 | 0.1% | 6 | 137,352 | 0.2% | 16 | 1,486,117 | 2.3% | 175 |
| SOUTHWEST HORIZON | | | | 49,546 | 0.3% | 27 | 229,114 | 1.5% | 126 |
| ST. JAMES-ASSINIBOIA | 35,706 | 0.1% | 4 | 371,896 | 0.6% | 41 | 918,722 | 1.4% | 102 |
| SUNRISE | 26,643 | 0.1% | 6 | 394,154 | 1.0% | 82 | 427,569 | 1.1% | 89 |
| SWAN VALLEY | 17,281 | 0.1% | 9 | | | | 206,552 | 1.4% | 110 |
| TURTLE MOUNTAIN | | | | 3,680 | 0.0% | 3 | 122,029 | 1.3% | 101 |
| TURTLE RIVER | | | | | | | 89,260 | 1.3% | 113 |
| WESTERN | | | | 18,215 | 0.2% | 12 | 164,938 | 1.6% | 113 |
| WINNIPEG | 74,308 | 0.0% | 2 | 300,895 | 0.1% | 10 | 3,494,676 | 1.3% | 113 |
| WPG. TECHNICAL COLLEGE | | | | 82,186 | 1.4% | 132 | 40,321 | 0.7% | 65 |
| PROVINCE | 1,120,916 | 0.1% | 6 | 6,682,271 | 0.5% | 37 | 25,336,004 | 1.8% | 142 |
| PINE FALLS | | | | | | | 12,305 | 1.0% | 85 |
| WHITESHELL | | | | 540 | 0.0% | 2 | 23,813 | 1.0% | 86 |

| | FUNCTION 600: I | NSTRUC | CTIONAL 8 | PUPIL SUPPOR | T SERVI | CES (CON | Γ'D) | | |
|------------------------|-----------------|---------|-----------|--------------|----------|----------|---------|--------|-------|
| | PROFESS | IONAL A | ND | COUNSE | LLING AI | ND | HEALTH | SERVIC | ES |
| | STAFF DE | /ELOPM | ENT | GUID | ANCE | | AND AT | ΓENDAN | CE |
| | | | PER | | | PER | | | PER |
| DIVISION / DISTRICT | AMOUNT | % | PUPIL | AMOUNT | % | PUPIL | AMOUNT | % | PUPIL |
| BEAUTIFUL PLAINS | 84,604 | 0.7% | 54 | 125,264 | 1.1% | 80 | | | |
| BORDER LAND | 94,498 | 0.5% | 40 | 164,089 | 0.9% | 69 | | | |
| BRANDON | 564,781 | 1.2% | 79 | 1,235,564 | 2.5% | 174 | 15,587 | 0.0% | 2 |
| D.S.F.M. | 186,887 | 0.4% | 44 | 759,569 | 1.8% | 178 | | | |
| EVERGREEN | 74,737 | 0.6% | 45 | 171,108 | 1.3% | 103 | | | |
| FLIN FLON | 42,901 | 0.4% | 31 | 232,257 | 2.2% | 167 | | | |
| FORT LA BOSSE | 63,410 | 0.5% | 40 | 113,974 | 0.9% | 72 | | | |
| FRONTIER | 321,765 | 0.4% | 55 | 471,484 | 0.6% | 80 | 84,314 | 0.1% | 14 |
| GARDEN VALLEY | 101,733 | 0.6% | 34 | 273,707 | 1.5% | 91 | | | |
| HANOVER | 169,821 | 0.5% | 27 | 451,179 | 1.2% | 71 | | | |
| INTERLAKE | 262,642 | 1.1% | 79 | 467,569 | 1.9% | 141 | | | |
| KELSEY | 80,475 | 0.6% | 48 | 282,064 | 2.1% | 167 | 17,587 | 0.1% | 10 |
| LAKESHORE | 82,581 | 0.7% | 62 | 202,152 | 1.8% | 152 | | | |
| LORD SELKIRK | 176,437 | 0.5% | 38 | 430,585 | 1.2% | 92 | | | |
| LOUIS RIEL | 1,801,883 | 1.6% | 120 | 2,023,387 | 1.8% | 135 | 37,189 | 0.0% | 2 |
| MOUNTAIN VIEW | 142,054 | 0.5% | 43 | 485,373 | 1.8% | 147 | 20,990 | 0.1% | 6 |
| MYSTERY LAKE | 183,664 | 0.7% | 57 | 614,458 | 2.3% | 189 | 1,887 | 0.0% | 1 |
| PARK WEST | 78,690 | 0.5% | 38 | 252,899 | 1.5% | 121 | | | |
| PEMBINA TRAILS | 923,786 | 0.9% | 70 | 2,372,799 | 2.3% | 180 | | | |
| PINE CREEK | 86,981 | 0.9% | 68 | 71,287 | 0.7% | 56 | 1,372 | 0.0% | 1 |
| PORTAGE LA PRAIRIE | 116,786 | 0.5% | 34 | 466,026 | 1.9% | 137 | 49,520 | 0.2% | 15 |
| PRAIRIE ROSE | 98,886 | 0.5% | 43 | 197,159 | 1.1% | 85 | 1,392 | 0.0% | 1 |
| PRAIRIE SPIRIT | 112,457 | 0.5% | 45 | 163,177 | 0.7% | 65 | | | |
| RED RIVER VALLEY | 118,213 | 0.7% | 54 | 249,054 | 1.5% | 114 | | | |
| RIVER EAST TRANSCONA | 736,173 | 0.6% | 41 | 1,749,383 | 1.4% | 98 | 44,445 | 0.0% | 2 |
| ROLLING RIVER | 117,424 | 0.7% | 56 | 241,252 | 1.4% | 115 | 1,225 | 0.0% | 1 |
| SEINE RIVER | 243,123 | 1.0% | 72 | 357,485 | 1.4% | 106 | | | |
| SEVEN OAKS | 441,152 | 0.7% | 52 | 1,472,470 | 2.3% | 173 | | | |
| SOUTHWEST HORIZON | 72,992 | 0.5% | 40 | 221,379 | 1.4% | 122 | | | |
| ST. JAMES-ASSINIBOIA | 766,944 | 1.2% | 86 | 478,900 | 0.7% | 53 | | | |
| SUNRISE | 166,470 | 0.4% | 35 | 735,463 | 1.9% | 154 | 1,811 | 0.0% | 0 |
| SWAN VALLEY | 97,880 | 0.6% | 52 | 152,120 | 1.0% | 81 | | | |
| TURTLE MOUNTAIN | 50,729 | 0.5% | 42 | 138,215 | 1.5% | 114 | | | |
| TURTLE RIVER | 27,981 | 0.4% | 35 | 108,539 | 1.6% | 137 | 1,040 | 0.0% | 1 |
| WESTERN | 77,505 | 0.7% | 53 | 197,606 | 1.9% | 135 | | | |
| WINNIPEG | 2,042,083 | 0.8% | 66 | 4,281,842 | 1.6% | 138 | 136,960 | 0.1% | 4 |
| WPG. TECHNICAL COLLEGE | 116,223 | 2.0% | 187 | 509,127 | 8.7% | 819 | | | |
| PROVINCE | 10,927,351 | 0.8% | 61 | 22,919,965 | 1.6% | 128 | 415,319 | 0.0% | 2 |
| PINE FALLS | 2,706 | 0.2% | 19 | 17,272 | 1.4% | 119 | | | |
| WHITESHELL | 8,545 | 0.4% | 31 | 70,917 | 2.9% | 256 | | | |

| | FUNCTION 600: (| CONT'D) | | | | |
|---------------------------|-----------------|---------|-------|------------------|--------------|--------|
| | | | | | | |
| | FOOD S | ERVICES | | OT | HER | |
| | | | PER | | | PER |
| DIVISION / DISTRICT | AMOUNT | % | PUPIL | AMOUNT | % | PUPIL |
| BEAUTIFUL PLAINS | | | | 22,885 | 0.2% | 15 |
| BORDER LAND | 35,272 | 0.2% | 15 | 28,106 | 0.1% | 12 |
| BRANDON | 12,473 | 0.0% | 2 | 13,894 | 0.0% | 2 |
| D.S.F.M. | | | | 29,209 | 0.1% | 7 |
| EVERGREEN | | | | 7,469 | 0.1% | 4 |
| FLIN FLON | 22,352 | 0.2% | 16 | 54,323 | 0.5% | 39 |
| FORT LA BOSSE | | | | 7,965 | 0.1% | 5 |
| FRONTIER | 718,162 | 1.0% | 123 | 47,693 | 0.1% | 8 |
| GARDEN VALLEY | | | | 37,190 | 0.2% | 12 |
| HANOVER | 119,684 | 0.3% | 19 | 63,289 | 0.2% | 10 |
| INTERLAKE | 29,341 | 0.1% | 9 | 58,318 | 0.2% | 18 |
| KELSEY | | | | 1,161 | 0.0% | 1 |
| LAKESHORE | | | | 11,651 | 0.1% | 9 |
| LORD SELKIRK | | | | 47,162 | 0.1% | 10 |
| LOUIS RIEL | | | | 66,275 | 0.1% | 4 |
| MOUNTAIN VIEW | 158,917 | 0.6% | 48 | 124,353 | 0.5% | 38 |
| MYSTERY LAKE | | | | 17,428 | 0.1% | 5 |
| PARK WEST | | | | 10,799 | 0.1% | 5 |
| PEMBINA TRAILS | | | | 181,234 | 0.2% | 14 |
| PINE CREEK | | | | 5,294 | 0.1% | 4 |
| PORTAGE LA PRAIRIE | | | | 54,341 | 0.2% | 16 |
| PRAIRIE ROSE | | | | 14,757 | 0.1% | 6 |
| PRAIRIE SPIRIT | | | | 32,266 | 0.1% | 13 |
| RED RIVER VALLEY | 200 424 | 0.00/ | 17 | 13,174 | 0.1% | 6 |
| RIVER EAST TRANSCONA | 298,424 | 0.2% | 17 | 84,572 | 0.1% | 5 |
| ROLLING RIVER | F10 | 0.00/ | 0 | 20,754 | 0.1% | 10 |
| SEINE RIVER SEVEN OAKS | 516 | 0.0% | 0 | 31,695 | 0.1% | 9 |
| SOUTHWEST HORIZON | | | | 149,166 | 0.2% | 18 |
| ST. JAMES-ASSINIBOIA | 31,901 | 0.00/ | 4 | 35,166 50,141 | 0.2% 0.1% | 19 |
| SUNRISE | 31,901 | 0.0% | 4 | 27,304 | | 6 6 |
| SWAN VALLEY | | | | | 0.1% | |
| TURTLE MOUNTAIN | 996 | 0.0% | 1 | 6,705 10,550 | 0.0% 0.1% | 9 |
| TURTLE RIVER | 990 | 0.0% | | 1,809 | 0.1% | 2 |
| WESTERN | 99,790 | 1.0% | 68 | 24,062 | 0.0% | 16 |
| WINNIPEG | 983,402 | 0.4% | 32 | 800,522 | 0.2% | 26 |
| WPG. TECHNICAL COLLEGE | 505,402 | 0.470 | 52 | 000,022 | 0.576 | 20 |
| PROVINCE | 2 544 220 | 0.00/ | 4.4 | 2 402 602 | 0.00/ | 42 |
| | 2,511,230 | 0.2% | 14 | 2,192,682 | 0.2% | 12 |
| PINE FALLS | | | | 0.474 | 0.004 | 20 |
| WHITESHELL | | | | 8,174 | 0.3% | 30 |

| | FUNCTION 700: TRA | ANSPORTATION | I OF PUPILS | | | | |
|---------------------------------|-------------------|--------------|------------------------|--------------|-------------------|--------------|--|
| | | | | | ALLOWANCES | IN LIEU | |
| | ADMINISTR A | ATION | REGULA | R | OF TRANSPORTATION | | |
| DIVISION / DISTRICT | AMOUNT | % | AMOUNT | % | AMOUNT | % | |
| BEAUTIFUL PLAINS | 43,738 | 0.4% | 694,783 | 6.1% | 3,071 | 0.0% | |
| BORDER LAND | 57,045 | 0.3% | 1,300,177 | 6.8% | | | |
| BRANDON | 109,724 | 0.2% | 1,106,373 | 2.3% | | | |
| D.S.F.M. | 118,506 | 0.3% | 2,978,367 | 7.0% | 247,263 | 0.6% | |
| EVERGREEN | 51,587 | 0.4% | 781,426 | 6.0% | 3,010 | 0.0% | |
| FLIN FLON | | | 133,012 | 1.2% | 510 | 0.0% | |
| FORT LA BOSSE | 28,864 | 0.2% | 1,023,760 | 8.3% | 644 | 0.0% | |
| FRONTIER | 124,315 | 0.2% | 2,962,074 | 4.0% | 47,766 | 0.1% | |
| GARDEN VALLEY | 40,702 | 0.2% | 594,391 | 3.2% | 17,930 | 0.1% | |
| HANOVER | 110,691 | 0.3% | 1,713,800 | 4.7% | 2,688 | 0.0% | |
| INTERLAKE | 129,891 | 0.5% | 1,453,485 | 6.0% | 6,308 | 0.0% | |
| KELSEY | 52,790 | 0.4% | 282,359 | 2.1% | 3,009 | 0.0% | |
| LAKESHORE | 43,539 | 0.4% | 1,130,851 | 10.0% | 0,000 | 0.070 | |
| LORD SELKIRK | 116,433 | 0.3% | 1,529,563 | 4.4% | 4,647 | 0.0% | |
| LOUIS RIEL | 188,835 | 0.2% | 1,080,791 | 1.0% | 4,041 | 0.070 | |
| MOUNTAIN VIEW | 108,509 | 0.4% | 1,697,972 | 6.3% | | | |
| MYSTERY LAKE | 100,000 | 0.470 | 7,101 | 0.0% | 80,952 | 0.3% | |
| PARK WEST | 36,909 | 0.2% | 1,697,283 | 10.2% | 5,972 | 0.0% | |
| PEMBINA TRAILS | 146,284 | 0.1% | 1,041,901 | 1.0% | 42,816 | 0.0% | |
| PINE CREEK | 34,371 | 0.3% | 854,538 | 8.7% | 42,010 | 0.070 | |
| PORTAGE LA PRAIRIE | 59,007 | 0.3% | 685,226 | 2.7% | 5,264 | 0.0% | |
| PRAIRIE ROSE | 44,207 | 0.2% | 1,220,631 | 6.6% | 3,204 | 0.078 | |
| PRAIRIE SPIRIT | 65,652 | 0.2 % | 1,883,677 | 8.6% | | | |
| RED RIVER VALLEY | 46,355 | 0.3% | 1,574,279 | 9.3% | 1,538 | 0.0% | |
| RIVER EAST TRANSCONA | 250,577 | 0.2% | 1,921,926 | 1.5% | 36,738 | 0.0% | |
| ROLLING RIVER | 39,562 | 0.2% | | 6.6% | 5,250 | 0.0% | |
| SEINE RIVER | 101,082 | 0.2% | 1,103,843 | 5.8% | 7,145 | 0.0% | |
| SEVEN OAKS | 190,184 | 0.4% | 1,474,082 1,602,737 | 2.5% | 7,145 | 0.0% | |
| SOUTHWEST HORIZON | | | | | 000 | 0.00/ | |
| ST. JAMES-ASSINIBOIA | 44,639 77,030 | 0.3% 0.1% | 1,333,802 | 8.7% 1.4% | 988 11,133 | 0.0% 0.0% | |
| SUNRISE | 260,333 | 0.1% | 929,931 | 7.5% | 5,767 | 0.0% | |
| SWAN VALLEY | · · | | 2,946,372 | | 5,767 | 0.0% | |
| TURTLE MOUNTAIN | 56,205 11,070 | 0.4% 0.1% | 1,105,475 676,867 | 7.3% 7.3% | | | |
| TURTLE RIVER | | | | | 4.700 | 0.00/ | |
| | 21,043 | 0.3% | 651,226 | 9.4% | 1,768 | 0.0% | |
| WESTERN | 18,612 | 0.2% | 358,137 | 3.4% | 5,386 | 0.1% | |
| WINNIPEG WPG. TECHNICAL COLLEGE | 188,284 | 0.1% | 2,818,198 | 1.1% | | | |
| | | | | | | | |
| PROVINCE | 3,016,575 | 0.2% | 46,350,416 | 3.3% | 547,563 | 0.0% | |
| PINE FALLS | 1,251 | 0.1% | 49,750 | 4.0% | | | |
| WHITESHELL | | | 10,635 | 0.4% | | | |

| | NSPORTATION (| CONT'D) | | |
|------------------------|---------------|---------|-----------|-------|
| | BOARDIN | G OF | FIELD TI | RIPS |
| | STUDEN | ITS | AND OT | HER |
| DIVISION / DISTRICT | AMOUNT | % | AMOUNT | % |
| BEAUTIFUL PLAINS | | | 89,969 | 0.8% |
| BORDER LAND | | | 54,259 | 0.3% |
| BRANDON | | | 34,462 | 0.1% |
| D.S.F.M. | 14,400 | 0.0% | 145,375 | 0.3% |
| EVERGREEN | , | | 38,781 | 0.3% |
| FLIN FLON | | | 56,963 | 0.5% |
| FORT LA BOSSE | | | 24,700 | 0.2% |
| FRONTIER | 1,724,243 | 2.3% | 436,086 | 0.6% |
| GARDEN VALLEY | , , , | | 51,949 | 0.3% |
| HANOVER | | | 72,459 | 0.2% |
| INTERLAKE | | | 68,301 | 0.3% |
| KELSEY | | | 29,347 | 0.2% |
| LAKESHORE | | | -,- | |
| LORD SELKIRK | | | 78,536 | 0.2% |
| LOUIS RIEL | | | 285,402 | 0.3% |
| MOUNTAIN VIEW | | | 108,744 | 0.4% |
| MYSTERY LAKE | | | 34,923 | 0.1% |
| PARK WEST | 4,610 | 0.0% | 47,298 | 0.3% |
| PEMBINA TRAILS | .,5.0 | 5.5,7 | 188,788 | 0.2% |
| PINE CREEK | | | 32,890 | 0.3% |
| PORTAGE LA PRAIRIE | | | 02,000 | 0.070 |
| PRAIRIE ROSE | | | 52,623 | 0.3% |
| PRAIRIE SPIRIT | | | 41,686 | 0.2% |
| RED RIVER VALLEY | | | 50,366 | 0.3% |
| RIVER EAST TRANSCONA | | | 134,862 | 0.1% |
| ROLLING RIVER | | | 49,293 | 0.3% |
| SEINE RIVER | | | 49,346 | 0.2% |
| SEVEN OAKS | | | 140,031 | 0.2% |
| SOUTHWEST HORIZON | | | 45,677 | 0.3% |
| ST. JAMES-ASSINIBOIA | | | 10,011 | 0.070 |
| SUNRISE | | | (50,386) | -0.1% |
| SWAN VALLEY | | | (00,000) | 0.170 |
| TURTLE MOUNTAIN | | | 9,037 | 0.1% |
| TURTLE RIVER | | | 30,369 | 0.4% |
| WESTERN | | | 42,045 | 0.4% |
| WINNIPEG | | | 270,563 | 0.1% |
| WPG. TECHNICAL COLLEGE | | | 2.0,000 | 3.170 |
| PROVINCE | 1,743,253 | 0.1% | 2,744,744 | 0.2% |
| PINE FALLS | | | 1,735 | 0.1% |
| WHITESHELL | | | 15,576 | 0.6% |

| | FUNCTION 800: O | PERATIONS AN | D MAINTENANCE | | | |
|------------------------|-------------------|--------------|---------------|--------------|--------------------|--------------|
| | | | | SCHOOL BU | JILDINGS | |
| | ADMINISTE | RATION | MAINTEN | ANCE | REPA | IRS |
| DIVISION / DISTRICT | AMOUNT | % | AMOUNT | % | AMOUNT | % |
| BEAUTIFUL PLAINS | 48,771 | 0.4% | 992,048 | 8.7% | 235,447 | 2.1% |
| BORDER LAND | 42,058 | 0.2% | 1,761,432 | 9.2% | 78,957 | 0.4% |
| BRANDON | 161,900 | 0.3% | 4,127,607 | 8.4% | 315,527 | 0.6% |
| D.S.F.M. | 154,100 | 0.4% | 3,653,519 | 8.6% | 525,661 | 1.2% |
| EVERGREEN | 52,326 | 0.4% | 1,332,804 | 10.2% | 138,865 | 1.1% |
| FLIN FLON | 49,160 | 0.5% | 1,402,872 | 13.1% | 86,527 | 0.8% |
| FORT LA BOSSE | 68,149 | 0.6% | 1,124,756 | 9.1% | 103,899 | 0.8% |
| FRONTIER | 98,877 | 0.1% | 10,476,922 | 14.3% | 746,387 | 1.0% |
| GARDEN VALLEY | 50,355 | 0.3% | 1,504,913 | 8.2% | 56,880 | 0.3% |
| HANOVER | 87,661 | 0.2% | 3,522,810 | 9.6% | 221,187 | 0.6% |
| INTERLAKE | 124,633 | 0.5% | 2,040,901 | 8.5% | 360,006 | 1.5% |
| KELSEY | 52,548 | 0.4% | 1,518,871 | 11.3% | 63,627 | 0.5% |
| LAKESHORE | 39,631 | 0.4% | 825,614 | 7.3% | 137,066 | 1.2% |
| LORD SELKIRK | 75,759 | 0.2% | 3,458,467 | 9.9% | 183,398 | 0.5% |
| LOUIS RIEL | 529,605 | 0.5% | 11,351,150 | 10.3% | 343,801 | 0.3% |
| MOUNTAIN VIEW | 105,188 | 0.4% | 2,758,562 | 10.2% | 125,043 | 0.5% |
| MYSTERY LAKE | 176,468 | 0.7% | 2,992,165 | 11.0% | 146,109 | 0.5% |
| PARK WEST | 40,550 | 0.2% | 1,636,608 | 9.8% | 82,991 | 0.5% |
| PEMBINA TRAILS | 635,691 | 0.2 % | 8,584,069 | 8.4% | 754,216 | 0.7% |
| PINE CREEK | 34,399 | 0.4% | 868,829 | 8.8% | 162,094 | 1.6% |
| PORTAGE LA PRAIRIE | 155,844 | 0.4% | 2,804,684 | 11.3% | 128,255 | 0.5% |
| PRAIRIE ROSE | 49,440 | 0.0% | 1,614,096 | 8.7% | 209,262 | 1.1% |
| PRAIRIE SPIRIT | 95,100 | 0.3 % | 2,040,407 | 9.3% | 158,181 | 0.7% |
| RED RIVER VALLEY | | 0.4% | 1,448,816 | 9.5% 8.5% | 189,242 | 1.1% |
| RIVER EAST TRANSCONA | 47,961 452,198 | 0.3% | 12,319,127 | 9.8% | 720,981 | 0.6% |
| ROLLING RIVER | · · | | | | , | |
| SEINE RIVER | 39,865 102,941 | 0.2% 0.4% | 1,642,841 | 9.8% 9.9% | 100,655 225,903 | 0.6% 0.9% |
| SEVEN OAKS | · | | 2,509,551 | | • | |
| SOUTHWEST HORIZON | 309,560 | 0.5% | 6,293,638 | 9.6% | 725,667 | 1.1% |
| ST. JAMES-ASSINIBOIA | 39,420 | 0.3% | 1,298,642 | 8.5% | 280,104 | 1.8% |
| | 243,704 | 0.4% | 5,943,578 | 9.0% | 887,610 | 1.4% |
| SUNRISE | 159,138 | 0.4% | 3,056,908 | 7.8% | 168,481 | 0.4% |
| SWAN VALLEY | 46,338 | 0.3% | 1,477,381 | 9.8% | 141,561 | 0.9% |
| TURTLE MOUNTAIN | 33,412 | 0.4% | 693,781 | 7.5% | 82,146 | 0.9% |
| TURTLE RIVER | 20,955 | 0.3% | 727,269 | 10.5% | 131,212 | 1.9% |
| WESTERN | 55,133 | 0.5% | 891,658 | 8.5% | 181,180 | 1.7% |
| WINNIPEG | 761,520 | 0.3% | 23,330,937 | 9.0% | 9,894,841 | 3.8% |
| WPG. TECHNICAL COLLEGE | | | 577,178 | 9.9% | 37,603 | 0.6% |
| PROVINCE | 5,240,358 | 0.4% | 134,605,411 | 9.6% | 19,130,572 | 1.4% |
| PINE FALLS | | | 129,474 | 10.3% | 23,281 | 1.9% |
| WHITESHELL | 17,801 | 0.7% | 288,014 | 11.9% | | |

| | FUNCTION 800: (CONT'D) | | | | | | | |
|------------------------|------------------------|------|------------|-------|--|--|--|--|
| | | | | | | | | |
| DIVIDION / DIOTRIOT | OTHER BUIL | | GROUNDS 0/ | | | | | |
| DIVISION / DISTRICT | AMOUNT | % | AMOUNT | % | | | | |
| BEAUTIFUL PLAINS | 40,789 | 0.4% | 11,084 | 0.1% | | | | |
| BORDER LAND | 270,319 | 1.4% | 79,301 | 0.4% | | | | |
| BRANDON | 226,495 | 0.5% | 76,357 | 0.2% | | | | |
| D.S.F.M. | 176,373 | 0.4% | 78,603 | 0.2% | | | | |
| EVERGREEN | 83,160 | 0.6% | 26,245 | 0.2% | | | | |
| FLIN FLON | 11,389 | 0.1% | 30,676 | 0.3% | | | | |
| FORT LA BOSSE | 49,618 | 0.4% | 34,342 | 0.3% | | | | |
| FRONTIER | 1,912,476 | 2.6% | 32,256 | 0.0% | | | | |
| GARDEN VALLEY | 18,399 | 0.1% | 19,586 | 0.1% | | | | |
| HANOVER | 71,562 | 0.2% | 118,467 | 0.3% | | | | |
| INTERLAKE | 142,837 | 0.6% | 104,195 | 0.4% | | | | |
| KELSEY | 38,137 | 0.3% | 1,800 | 0.0% | | | | |
| LAKESHORE | 44,930 | 0.4% | | | | | | |
| LORD SELKIRK | 142,013 | 0.4% | 25,376 | 0.1% | | | | |
| LOUIS RIEL | 148,769 | 0.1% | 281,214 | 0.3% | | | | |
| MOUNTAIN VIEW | 126,195 | 0.5% | 34,837 | 0.1% | | | | |
| MYSTERY LAKE | 130,962 | 0.5% | 92,785 | 0.3% | | | | |
| PARK WEST | 61,387 | 0.4% | 54,690 | 0.3% | | | | |
| PEMBINA TRAILS | 415,619 | 0.4% | 210,730 | 0.2% | | | | |
| PINE CREEK | 35,175 | 0.4% | 26,057 | 0.3% | | | | |
| PORTAGE LA PRAIRIE | 56,523 | 0.2% | 36,481 | 0.1% | | | | |
| PRAIRIE ROSE | 106,920 | 0.6% | 54,126 | 0.3% | | | | |
| PRAIRIE SPIRIT | 86,020 | 0.4% | 67,942 | 0.3% | | | | |
| RED RIVER VALLEY | 63,816 | 0.4% | 90,823 | 0.5% | | | | |
| RIVER EAST TRANSCONA | 320,344 | 0.3% | 286,374 | 0.2% | | | | |
| ROLLING RIVER | 43,764 | 0.3% | 200,01 | 0.270 | | | | |
| SEINE RIVER | 59,247 | 0.2% | 81,074 | 0.3% | | | | |
| SEVEN OAKS | 338,881 | 0.5% | 129,493 | 0.2% | | | | |
| SOUTHWEST HORIZON | 23,810 | 0.2% | 40,512 | 0.3% | | | | |
| ST. JAMES-ASSINIBOIA | 421,191 | 0.6% | 217,490 | 0.3% | | | | |
| SUNRISE | 148,722 | 0.4% | 73,664 | 0.2% | | | | |
| SWAN VALLEY | 86,399 | 0.6% | 62,535 | 0.4% | | | | |
| TURTLE MOUNTAIN | 44,752 | 0.5% | 5,828 | 0.1% | | | | |
| TURTLE RIVER | 27,316 | 0.4% | 14,004 | 0.1% | | | | |
| WESTERN | 10,753 | 0.4% | 19,095 | 0.2% | | | | |
| WINNIPEG | 1,664,620 | 0.1% | 589,476 | 0.2% | | | | |
| WPG. TECHNICAL COLLEGE | 1,004,020 | 0.0% | 28,286 | 0.2% | | | | |
| PROVINCE | 7,649,682 | 0.5% | 3,135,804 | 0.2% | | | | |
| | 7,049,082 | 0.3% | | | | | | |
| PINE FALLS | | | 2,033 | 0.2% | | | | |
| WHITESHELL | | | 8,182 | 0.3% | | | | |

| BORDER LAND BRANDON 14,391 0,0% BRANDON 15,6% 1596,964 11 EVERCREEN 141,686 0,3% 202,467 17 FLIN FLON 38,225 0,4% 174,509 11 FORT LA BOSSE 57,125 0,5% 194,219 11 FRONTIER 110,407 0,2% 10,43,170 17 GARDEN VALLEY 36,255 0,2% 311,826 11 HANOVER 76,740 0,2% 603,119 11 INTERLAKE 65,234 0,3% 393,103 11 KELSEY 36,077 0,3% 223,585 11 LAKESHORE 131,806 0,1% 1,548,986 11 LOUIS RIEL 131,806 0,1% 1,548,986 11 MOUNTAIN VIEW 100,424 0,4% 432,184 14 MYSTERY LAKE 90,471 0,3% 402,067 17 PARK WEST 47,071 0,3% 219,927 PEMBINA TRAILS 260,188 0,3% 1,710,975 17 PEMBINA TRAILS 260,188 0,3% 1,710,975 17 PEMBINA TRAILS 260,188 0,3% 1,710,975 17 PEMBINA TRAILS 29,786 0,1% 407,310 17 PRAIRIE ROSE 20,921 0,1% 285,753 11 RED RIVER VALLEY 46,096 0,3% 260,104 17 RIVER EAST TRANSCONA 105,181 0,1% 2,008,919 17 ROLLING RIVER 60,965 0,4% 266,227 11 RED RIVER VALLEY 46,096 0,3% 260,104 11 RIVER EAST TRANSCONA 105,181 0,1% 2,008,919 17 ROLLING RIVER 60,965 0,4% 266,227 12 SEINE RIVER 6,583 0,0% 411,342 15 SEVEN OAKS 74,938 0,1% 1,083,931 17 SUMNISE 99,345 0,3% 660,419 15 SWAN VALLEY 1,103 0,0% 236,667 11 TURTLE MOUNTAIN 30,860 0,3% 1,432,129 14 WESTERN 29,576 0,3% 68,946 1 | | FUNCTION 900: FISCAL | | | | | | | |
|--|---------------------|---------------------------------------|--------|-----------|--------|--|--|--|--|
| DIVISION / DISTRICT | | | | HEALTH | I AND | | | | |
| BEAUTIFUL PLAINS | | DEBT SE | RVICES | EDUCATIO | N LEVY | | | | |
| BORDER LAND BRANDON 14,391 0.0% 829,732 1 D.S.F.M. 86,985 0.2% 596,964 1 EVERGREEN 41,686 0.3% 202,467 1 FLIN FLON 38,225 0.4% 174,509 1 FORT LA BOSSE 57,125 0.5% 194,219 1 FRONTIER 110,407 0.2% 1,043,170 1 GARDEN VALLEY 36,255 0.2% 603,119 1 INTERLAKE 65,234 0.3% 393,103 1 INTERLAKE 66,234 0.3% 393,103 1 INTERLAKE 66,234 0.3% 1393,103 1 INTERLAKE 66,234 0.3% 1393,103 1 INTERLAKE 10,007 0.2% 10,143,470 0.2% 603,119 1 INTERLAKE 66,234 0.3% 393,103 1 INTERLAKE 10,007 0.2% 10,143,470 0.2% 10,043,170 10,042% | DIVISION / DISTRICT | AMOUNT | % | AMOUNT | % | | | | |
| BRANDON | BEAUTIFUL PLAINS | 24,105 | 0.2% | 182,553 | 1.6% | | | | |
| D.S.F.M. | BORDER LAND | 69,148 | 0.4% | 292,788 | 1.5% | | | | |
| EVERGREEN | BRANDON | 14,391 | 0.0% | 829,732 | 1.7% | | | | |
| FLIN FLON 188,225 10.4% 174,509 11 FORT LA BOSSE 57,125 0.5% 194,219 11 FRONTIER 110,407 0.2% 1,043,170 11 RANOVER 16,740 0.2% 311,826 11 RANOVER 76,740 0.2% 311,826 11 RELSEY 36,077 0.3% 393,103 11 RELSEY 36,077 0.3% 223,585 12 LAKESHORE 10,005 LORD SELKIRK 131,806 0.1% 1,548,986 11 LOUIS RIEL 131,806 0.1% 1,548,986 11 MOUNTAIN VIEW 100,424 0.4% 432,184 11 MYSTERY LAKE 90,471 0.3% 402,067 11 PARK WEST 47,071 0.3% 219,927 11 PORTAGE LA PRAIRIE 29,786 0.1% PRAIRIE ROSE 20,921 0.1% 158,535 1PRAIRIE ROSE 20,921 0.1% 1285,753 1PRAIRIE ROSE 20,921 0.1% 1285,753 1R PRAIRIE ROSE 10,941 0.3% 200,8919 1R ROLLING RIVER 60,965 0.4% 266,227 1R ROLLING RIVER 60,965 0.4% 266,227 1R SUNRISE 99,345 0.3% 1,083,931 1,083,931 1,083,931 1,083,931 1,083,931 1,083,931 1,083,931 1,083,931 1,083,931 1,087,928 1 SWAN VALLEY 1,103 0.0% 236,667 1 VINTLE MOUNTAIN 30,860 0.3% 141,363 1 VINTLE RIVER 1,806 0.0% 109,514 11 WESTERN 29,576 0.3% 161,363 1 WINNIPEG 109,119 0.0% 4,432,129 1 WPG. TECHNICAL COLLEGE 18,599 0.3% 88,946 1 | D.S.F.M. | 86,985 | 0.2% | 596,964 | 1.4% | | | | |
| FORT LA BOSSE 57,125 0.5% 194,219 1 FRONTIER 110,407 0.2% 1,043,170 1 GARDEN VALLEY 36,255 0.2% 311,826 1 HANOVER 76,740 0.2% 603,119 1 INTERLAKE 65,234 0.3% 393,103 1 KELSEY 36,077 0.3% 223,585 1 LAKESHORE 26,907 0.2% 176,783 1 LORD SELKIRK 88,989 0.3% 580,064 1 LOUIS RIEL 131,806 0.1% 1,548,986 1 MOUNTAIN VIEW 100,424 0.4% 432,184 1 MYSTERY LAKE 90,471 0.3% 402,067 1 PARK WEST 47,071 0.3% 219,927 1 PEMBINA TRAILS 260,188 0.3% 1,710,975 1 PINE CREEK 11,670 0.1% 158,535 1 PORTAGE LA PRAIRIE 29,786 0.1% 407,310 1 PRAIRIE ROSE 20,921 0.1% 285,753 1 PRAIRIE SPIRIT 34,412 0.2% 353,055 1 RED RIVER VALLEY 46,096 0.3% 260,104 1 RIVER EAST TRANSCONA 105,181 0.1% 2,008,919 1 ROLLING RIVER 6,583 0.0% 411,342 1 SEVEN OAKS 74,938 0.1% 1,083,931 1 SOUTHWEST HORIZON 53,521 0.3% 260,419 1 SEVEN OAKS 74,938 0.1% 1,083,931 1 SOUTHWEST HORIZON 53,521 0.3% 260,419 1 SWAN VALLEY 1,103 0.0% 266,67 1 TURTLE MOUNTAIN 30,860 0.3% 161,363 1 TURTLE RIVER 1,806 0.0% 109,514 1 WESTERN 29,576 0.3% 86,946 1 | EVERGREEN | 41,686 | 0.3% | 202,467 | 1.5% | | | | |
| FRONTIER 110,407 0.2% 1,043,170 1 GARDEN VALLEY 36,255 0.2% 311,826 1 HANOVER 76,740 0.2% 603,119 1 INTERLAKE 65,234 0.3% 393,103 1 KELSEY 36,077 0.3% 223,585 1 LAKESHORE 26,907 0.2% 176,783 1 LORD SELKIRK 88,989 0.3% 580,064 1 LOUIS RIEL 131,806 0.1% 1,548,986 1 MOUNTAIN VIEW 100,424 0.4% 432,184 1 MYSTERY LAKE 90,471 0.3% 402,067 1 PARK WEST 47,071 0.3% 219,927 1 PEMBINA TRAILS 260,188 0.3% 1,710,975 1 PINE CREEK 11,670 0.1% 158,535 1 PORTAGE LA PRAIRIE 29,786 0.1% 407,310 1 PRAIRIE ROSE 20,921 0.1% 285,753 1 PRAIRIE SPIRIT 34,412 0.2% 353,055 1 RED RIVER VALLEY 46,096 0.3% 260,104 1 RIVER EAST TRANSCONA 105,181 0.1% 2,008,919 1 ROLLING RIVER 60,965 0.4% 266,227 1 SEINE RIVER 65,83 0.0% 411,342 1 SEVEN OAKS 74,938 0.1% 1,087,928 1 SUNRISE 99,345 0.3% 660,419 1 SWAN VALLEY 1,103 0.0% 236,667 1 TURTLE MOUNTAIN 30,860 0.3% 149,855 1 TURTLE RIVER 1,806 0.0% 109,514 1 WESTERN 29,576 0.3% 161,363 1 WINNIPEG 109,119 0.0% 4,432,129 1 WPG. TECHNICAL COLLEGE 18,599 0.3% 88,946 1 | FLIN FLON | 38,225 | 0.4% | 174,509 | 1.6% | | | | |
| FRONTIER 110,407 0.2% 1,043,170 11 GARDEN VALLEY 36,255 0.2% 311,826 11 HANOVER 76,740 0.2% 603,119 1 INTERLAKE 65,234 0.3% 393,103 11 KELSEY 36,077 0.3% 223,585 1 LAKESHORE 26,907 0.2% 176,783 1 LORD SELKIRK 88,989 0.3% 580,064 11 LOUIS RIEL 131,806 0.1% 1,548,986 1 MOUNTAIN VIEW 100,424 0.4% 432,184 1 MYSTERY LAKE 90,471 0.3% 402,067 1 PARK WEST 47,071 0.3% 219,927 1 PEMBINA TRAILS 260,188 0.3% 1,710,975 1 PINE CREEK 11,670 0.1% 158,535 1 PORTAGE LA PRAIRIE 29,786 0.1% 407,310 1 PRAIRIE ROSE 20,921 0.1% 285,753 1 PRAIRIE SPIRIT 34,412 0.2% 353,055 1 RED RIVER VALLEY 46,096 0.3% 260,104 1 RIVER EAST TRANSCONA 105,181 0.1% 2,008,919 1 ROLLING RIVER 60,965 0.4% 266,227 1 RSUPER RIVER 65,83 0.0% 411,342 1 SEVEN OAKS 74,938 0.1% 1,087,928 1 SUNTING RIVER 65,535 0.1% 1,087,928 1 SUNTING RIVER 65,535 0.1% 1,087,928 1 SUNTING RIVER 99,345 0.3% 660,419 1 SWAN VALLEY 1,103 0.0% 236,667 1 TURTLE MOUNTAIN 30,860 0.3% 161,363 1 WINNIPEG 109,119 0.0% 4,432,129 1 WPG. TECHNICAL COLLEGE 18,599 0.3% 88,946 1 | FORT LA BOSSE | 57,125 | 0.5% | 194,219 | 1.6% | | | | |
| GARDEN VALLEY 36,255 0.2% 311,826 1 HANOVER 76,740 0.2% 603,119 1 INTERLAKE 65,234 0.3% 393,103 1 KELSEY 36,077 0.3% 223,585 1 LAKESHORE 26,907 0.2% 176,783 1 LORD SELKIRK 88,989 0.3% 580,064 1 LOUIS RIEL 131,806 0.1% 1,548,986 1 MOUNTAIN VIEW 100,424 0.4% 432,184 1 MYSTERY LAKE 90,471 0.3% 402,067 1 PARK WEST 47,071 0.3% 219,927 1 PEMBINA TRAILS 260,188 0.3% 1,710,975 1 PINE CREEK 11,670 0.1% 158,535 1 PORTAGE LA PRAIRIE 29,786 0.1% 407,310 1 PRAIRIE ROSE 20,921 0.1% 285,753 1 PRAIRIE ROSE 0.921 0.1% 285,753 </td <td>FRONTIER</td> <td></td> <td></td> <td>1,043,170</td> <td>1.4%</td> | FRONTIER | | | 1,043,170 | 1.4% | | | | |
| HANOVER 76,740 0.2% 603,119 1 INTERLAKE 65,234 0.3% 393,103 1 KELSEY 36,077 0.3% 223,585 1 LAKESHORE 26,907 0.2% 176,783 1 LORD SELKIRK 88,989 0.3% 580,064 1 LOUIS RIEL 131,806 0.1% 1,548,986 1 MOUNTAIN VIEW 100,424 0.4% 432,184 1 MYSTERY LAKE 90,471 0.3% 402,067 1 PARK WEST 47,071 0.3% 219,927 1 PEMBINA TRAILS 260,188 0.3% 1,710,975 1 PINE CREEK 11,670 0.1% 158,535 1 PORTAGE LA PRAIRIE 29,786 0.1% 407,310 1 PRAIRIE ROSE 20,921 0.1% 285,753 1 PRAIRIE SPIRIT 34,412 0.2% 353,055 1 RED RIVER VALLEY 46,096 0.3% 260,104 1 RIVER EAST TRANSCONA 105,181 0.1% 2,008,919 1 ROLLING RIVER 60,965 0.4% 266,227 1 SEINE RIVER 6 | GARDEN VALLEY | | | | 1.7% | | | | |
| INTERLAKE 65,234 0.3% 393,103 1 1 KELSEY 36,077 0.3% 223,585 1 1 LAKESHORE 26,907 0.2% 176,783 1 1 LORD SELKIRK 88,989 0.3% 580,064 1 1 LOUIS RIEL 131,806 0.1% 1,548,986 1 1 MOUNTAIN VIEW 100,424 0.4% 432,184 1 1 MYSTERY LAKE 90,471 0.3% 219,927 1 PARK WEST 47,071 0.3% 219,927 1 PEMBINA TRAILS 260,188 0.3% 1,710,975 1 PINE CREEK 11,670 0.1% 158,535 1 PORTAGE LA PRAIRIE 29,786 0.1% 407,310 1 PRAIRIE SPIRIT 34,412 0.2% 353,055 1 RED RIVER VALLEY 46,096 0.3% 260,104 1 RIVER EAST TRANSCONA 105,181 0.1% 2,008,919 1 ROLLING RIVER 60,965 0.4% 266,227 1 SEINE RIVER 6,583 0.0% 411,342 1 SEVEN OAKS 74,938 0.1% 1,083,931 1 SOUTHWEST HORIZON 53,521 0.3% 237,888 1 ST. JAMES-ASSINIBOIA 52,535 0.1% 1,087,928 1 SWAN VALLEY 1,103 0.0% 236,667 1 TURTLE RIVER 1,806 0.3% 149,855 1 TURTLE RIVER 1,806 0.0% 109,514 1 WESTERN 29,576 0.3% 161,363 1 WINNIPEG 109,119 0.0% 4,432,129 1 WPG. TECHNICAL COLLEGE 18,599 0.3% 88,946 1 | HANOVER | | | | 1.6% | | | | |
| KELSEY 36,077 0.3% 223,585 1 LAKESHORE 26,907 0.2% 176,783 1 LORD SELKIRK 88,989 0.3% 580,064 1 LOUIS RIEL 131,806 0.1% 1,548,986 1 MOUNTAIN VIEW 100,424 0.4% 432,184 1 MYSTERY LAKE 90,471 0.3% 402,067 1 PARK WEST 47,071 0.3% 402,067 1 PARK WEST 47,071 0.3% 402,067 1 PEMBINA TRAILS 260,188 0.3% 1,710,975 1 PEMBINA TRAILS 260,188 0.3% 1,010,973 1 PRAIN TRAILS 29,786 0.1% <td>INTERLAKE</td> <td></td> <td></td> <td>·</td> <td>1.6%</td> | INTERLAKE | | | · | 1.6% | | | | |
| LAKESHORE 26,907 0.2% 176,783 1 LORD SELKIRK 88,989 0.3% 580,064 1 LOUIS RIEL 131,806 0.1% 1,548,986 1 MOUNTAIN VIEW 100,424 0.4% 432,184 1 MYSTERY LAKE 90,471 0.3% 402,067 1 PARK WEST 47,071 0.3% 1,710,975 1 PEMBINA TRAILS 260,188 0.3% 1,710,975 1 PINE CREEK 11,670 0.1% 158,535 1 PORTAGE LA PRAIRIE 29,786 0.1% 407,310 1 PRAIRIE ROSE 20,921 0.1% 285,753 1 PRAIRIE SPIRIT 34,412 0.2% 353,055 1 RED RIVER VALLEY 46,096 0.3% 260,104 1 RIVER EAST TRANSCONA 105,181 0.1% 2,008,919 1 ROLLING RIVER 60,965 0.4% 266,227 1 SEIVE RIVER 6,583 0.0% 411,342 1 SEVEN OAKS 74,938 0.1% 1,083,931 1 SOUTHWEST HORIZON 53,521 0.3% 237,888 1 ST. JAMES-ASSINIBOIA 52,535 0.1% 1,087,928 1 SUNRISE 99,345 0.3% 660,419 1 SWAN VALLEY 1,103 0.0% 236,667 1 TURTLE MOUNTAIN 30,860 0.3% 161,363 1 WINNIPEG 109,119 0.0% 4,432,129 1 WPG. TECHNICAL COLLEGE 18,599 0.3% 88,946 1 | KELSEY | 1 | | | 1.7% | | | | |
| LORD SELKIRK LOUIS RIEL 131,806 0.1% 1,548,986 1 MOUNTAIN VIEW 100,424 0.4% 432,184 1 MYSTERY LAKE 90,471 0.3% 402,067 1 PARK WEST 47,071 0.3% 1,710,975 1 PEMBINA TRAILS 260,188 0.3% 1,710,975 1 PRAIRIE ROSE 11,670 0.1% 158,535 1 PRAIRIE SPIRIT 34,412 0.2% 353,055 1 RED RIVER VALLEY 46,096 0.3% 260,104 1 RIVER EAST TRANSCONA 105,181 ROLLING RIVER 60,965 0.4% 266,227 1 SEINE RIVER 60,965 0.4% 266,227 1 SEINE RIVER 60,965 30,0% 411,342 1 SEVEN OAKS 74,938 0.1% 1,083,931 1 SOUTHWEST HORIZON 53,521 SJAMES-ASSINIBOIA 52,535 0.1% 1,087,928 1 SWAN VALLEY 1,103 0.0% 236,667 1 TURTLE MOUNTAIN 30,860 0.3% 109,514 1 WESTERN 29,576 0.3% 88,946 1 WINNIPEG 109,119 0.0% 4,432,129 1 WPG. TECHNICAL COLLEGE | LAKESHORE | | | · | 1.6% | | | | |
| LOUIS RIEL 131,806 0.1% 1,548,986 1 MOUNTAIN VIEW 100,424 0.4% 432,184 1 MYSTERY LAKE 90,471 0.3% 402,067 1 PARK WEST 47,071 0.3% 219,927 1 PEMBINA TRAILS 260,188 0.3% 1,710,975 1 PINE CREEK 11,670 0.1% 158,535 1 PORTAGE LA PRAIRIE 29,786 0.1% 407,310 1 PRAIRIE ROSE 20,921 0.1% 285,753 1 PRAIRIE SPIRIT 34,412 0.2% 353,055 1 RED RIVER VALLEY 46,096 0.3% 260,104 1 RIVER EAST TRANSCONA 105,181 0.1% 2,008,919 1 ROLLING RIVER 60,965 0.4% 266,227 1 SEINE RIVER 6,583 0.0% 411,342 1 SEVEN OAKS 74,938 0.1% 1,083,931 1 SUNRISE 99,345 0.3 | LORD SELKIRK | 1 | | | 1.7% | | | | |
| MOUNTAIN VIEW 100,424 0.4% 432,184 1 MYSTERY LAKE 90,471 0.3% 402,067 1 PARK WEST 47,071 0.3% 219,927 1 PEMBINA TRAILS 260,188 0.3% 1,710,975 1 PINE CREEK 11,670 0.1% 158,535 1 PORTAGE LA PRAIRIE 29,786 0.1% 407,310 1 PRAIRIE ROSE 20,921 0.1% 285,753 1 PRAIRIE SPIRIT 34,412 0.2% 353,055 1 RED RIVER VALLEY 46,096 0.3% 260,104 1 RIVER EAST TRANSCONA 105,181 0.1% 2,008,919 1 ROLLING RIVER 60,965 0.4% 266,227 1 SEINE RIVER 6,583 0.0% 411,342 1 SEVEN OAKS 74,938 0.1% 1,083,931 1 SOUTHWEST HORIZON 53,521 0.3% 237,888 1 ST. JAMES-ASSINIBOIA 52,535 <td>LOUIS RIEL</td> <td></td> <td></td> <td>·</td> <td>1.4%</td> | LOUIS RIEL | | | · | 1.4% | | | | |
| MYSTERY LAKE 90,471 0.3% 402,067 1 PARK WEST 47,071 0.3% 219,927 1 PEMBINA TRAILS 260,188 0.3% 1,710,975 1 PINE CREEK 11,670 0.1% 158,535 1 PORTAGE LA PRAIRIE 29,786 0.1% 407,310 1 PRAIRIE ROSE 20,921 0.1% 285,753 1 PRAIRIE SPIRIT 34,412 0.2% 353,055 1 RED RIVER VALLEY 46,096 0.3% 260,104 1 RIVER EAST TRANSCONA 105,181 0.1% 2,008,919 1 ROLLING RIVER 60,965 0.4% 266,227 1 SEINE RIVER 6,583 0.0% 411,342 1 SEVEN OAKS 74,938 0.1% 1,083,931 1 SOUTHWEST HORIZON 53,521 0.3% 237,888 1 ST. JAMES-ASSINIBOIA 52,535 0.1% 1,087,928 1 SUNRISE 99,345 | | 1 | | | 1.6% | | | | |
| PARK WEST 47,071 0.3% 219,927 1 PEMBINA TRAILS 260,188 0.3% 1,710,975 1 PINE CREEK 11,670 0.1% 158,535 1 PORTAGE LA PRAIRIE 29,786 0.1% 407,310 1 PRAIRIE ROSE 20,921 0.1% 285,753 1 PRAIRIE SPIRIT 34,412 0.2% 353,055 1 RED RIVER VALLEY 46,096 0.3% 260,104 1 RIVER EAST TRANSCONA 105,181 0.1% 2,008,919 1 ROLLING RIVER 6,583 0.0% 411,342 1 SEINE RIVER 6,583 0.0% 411,342 1 SEVEN OAKS 74,938 0.1% 1,083,931 1 SOUTHWEST HORIZON 53,521 0.3% 237,888 1 SUNRISE 99,345 0.3% 660,419 1 SWAN VALLEY 1,103 0.0% 236,667 1 TURTLE MOUNTAIN 30,860 0.3% 149,855 1 TURTLE RIVER 1,806 0.0% 109,514 1 WESTERN 29,576 0.3% 161,363 1 WINNIPEG 109,119 0.0% 4,432,129 1 WPG. TECHNICAL COLLEGE 18,599 0.3% 88,946 1 | MYSTERY LAKE | · · · · · · · · · · · · · · · · · · · | | · | 1.5% | | | | |
| PEMBINA TRAILS 260,188 0.3% 1,710,975 1 PINE CREEK 11,670 0.1% 158,535 1 PORTAGE LA PRAIRIE 29,786 0.1% 407,310 1 PRAIRIE ROSE 20,921 0.1% 285,753 1 PRAIRIE SPIRIT 34,412 0.2% 353,055 1 RED RIVER VALLEY 46,096 0.3% 260,104 1 RIVER EAST TRANSCONA 105,181 0.1% 2,008,919 1 ROLLING RIVER 60,965 0.4% 266,227 1 SEINE RIVER 6,583 0.0% 411,342 1 SEVEN OAKS 74,938 0.1% 1,083,931 1 SOUTHWEST HORIZON 53,521 0.3% 237,888 1 ST. JAMES-ASSINIBOIA 52,535 0.1% 1,087,928 1 SUNRISE 99,345 0.3% 660,419 1 SWAN VALLEY 1,103 0.0% 236,667 1 TURTLE RIVER 1,806 | | , | | · | 1.3% | | | | |
| PINE CREEK 11,670 0.1% 158,535 1 PORTAGE LA PRAIRIE 29,786 0.1% 407,310 1 PRAIRIE ROSE 20,921 0.1% 285,753 1 PRAIRIE SPIRIT 34,412 0.2% 353,055 1 RED RIVER VALLEY 46,096 0.3% 260,104 1 RIVER EAST TRANSCONA 105,181 0.1% 2,008,919 1 ROLLING RIVER 6,583 0.0% 411,342 1 SEVEN OAKS 74,938 0.1% 1,083,931 1 SOUTHWEST HORIZON 53,521 0.3% 237,888 1 ST. JAMES-ASSINIBOIA 52,535 0.1% 1,087,928 1 SUNRISE 99,345 0.3% 660,419 1 SWAN VALLEY 1,103 0.0% 236,667 1 TURTLE MOUNTAIN 30,860 0.3% 149,855 1 TURTLE RIVER 1,806 0.0% 109,514 1 WESTERN 29,576 0.3% 161,363 1 WINNIPEG 109,119 0.0% 4,432,129 1 WPG. TECHNICAL COLLEGE 18,599 0.3% 88,946 1 | | | | | 1.7% | | | | |
| PORTAGE LA PRAIRIE PRAIRIE ROSE 20,921 0.1% 285,753 1 PRAIRIE SPIRIT 34,412 0.2% 353,055 1 RED RIVER VALLEY 46,096 0.3% 260,104 1 RIVER EAST TRANSCONA 105,181 0.1% 2,008,919 1 ROLLING RIVER 60,965 0.4% 266,227 1 SEINE RIVER 6,583 0.0% 411,342 1 SEVEN OAKS 74,938 0.1% 1,083,931 1 SOUTHWEST HORIZON 53,521 0.3% 237,888 1 ST. JAMES-ASSINIBOIA 52,535 0.1% 1,087,928 1 SWAN VALLEY 1,103 0.0% 236,667 1 TURTLE MOUNTAIN 30,860 0.3% 149,855 1 TURTLE RIVER 1,806 0.0% 109,514 1 WESTERN 29,576 0.3% 161,363 1 WINNIPEG WPG. TECHNICAL COLLEGE 18,599 0.3% 88,946 | | 1 | | , , | 1.6% | | | | |
| PRAIRIE ROSE 20,921 0.1% 285,753 1 PRAIRIE SPIRIT 34,412 0.2% 353,055 1 RED RIVER VALLEY 46,096 0.3% 260,104 1 RIVER EAST TRANSCONA 105,181 0.1% 2,008,919 1 ROLLING RIVER 60,965 0.4% 266,227 1 SEINE RIVER 6,583 0.0% 411,342 1 SEVEN OAKS 74,938 0.1% 1,083,931 1 SOUTHWEST HORIZON 53,521 0.3% 237,888 1 ST. JAMES-ASSINIBOIA 52,535 0.1% 1,087,928 1 SUNRISE 99,345 0.3% 660,419 1 SWAN VALLEY 1,103 0.0% 236,667 1 TURTLE MOUNTAIN 30,860 0.3% 149,855 1 TURTLE RIVER 1,806 0.0% 109,514 1 WESTERN 29,576 0.3% 161,363 1 WINNIPEG 109,119 0.0%< | | | | · | 1.6% | | | | |
| PRAIRIE SPIRIT 34,412 0.2% 353,055 1 RED RIVER VALLEY 46,096 0.3% 260,104 1 RIVER EAST TRANSCONA 105,181 0.1% 2,008,919 1 ROLLING RIVER 60,965 0.4% 266,227 1 SEINE RIVER 6,583 0.0% 411,342 1 SEVEN OAKS 74,938 0.1% 1,083,931 1 SOUTHWEST HORIZON 53,521 0.3% 237,888 1 ST. JAMES-ASSINIBOIA 52,535 0.1% 1,087,928 1 SUNRISE 99,345 0.3% 660,419 1 SWAN VALLEY 1,103 0.0% 236,667 1 TURTLE MOUNTAIN 30,860 0.3% 149,855 1 TURTLE RIVER 1,806 0.0% 109,514 1 WESTERN 29,576 0.3% 161,363 1 WINNIPEG 109,119 0.0% 4,432,129 1 WPG. TECHNICAL COLLEGE 18,599 | | | | | 1.5% | | | | |
| RED RIVER VALLEY 46,096 0.3% 260,104 1 RIVER EAST TRANSCONA 105,181 0.1% 2,008,919 1 ROLLING RIVER 60,965 0.4% 266,227 1 SEINE RIVER 6,583 0.0% 411,342 1 SEVEN OAKS 74,938 0.1% 1,083,931 1 SOUTHWEST HORIZON 53,521 0.3% 237,888 1 ST. JAMES-ASSINIBOIA 52,535 0.1% 1,087,928 1 SUNRISE 99,345 0.3% 660,419 1 SWAN VALLEY 1,103 0.0% 236,667 1 TURTLE MOUNTAIN 30,860 0.3% 149,855 1 TURTLE RIVER 1,806 0.0% 109,514 1 WESTERN 29,576 0.3% 161,363 1 WINNIPEG 109,119 0.0% 4,432,129 1 WPG. TECHNICAL COLLEGE 18,599 0.3% 88,946 1 | | | | · | 1.6% | | | | |
| RIVER EAST TRANSCONA ROLLING RIVER 60,965 0.4% 2,008,919 1 ROLLING RIVER 60,965 0.4% 266,227 1 SEINE RIVER 6,583 0.0% 411,342 1 SEVEN OAKS 74,938 0.1% 1,083,931 1 SOUTHWEST HORIZON 53,521 0.3% 237,888 1 ST. JAMES-ASSINIBOIA 52,535 0.1% 1,087,928 1 SUNRISE 99,345 0.3% 660,419 1 SWAN VALLEY 1,103 0.0% 236,667 1 TURTLE MOUNTAIN 30,860 0.3% 149,855 1 TURTLE RIVER 1,806 0.0% 109,514 1 WESTERN 29,576 0.3% 161,363 1 WINNIPEG 109,119 0.0% 4,432,129 WPG. TECHNICAL COLLEGE 18,599 0.3% 88,946 | | · · | | | 1.5% | | | | |
| ROLLING RIVER 60,965 0.4% 266,227 1 SEINE RIVER 6,583 0.0% 411,342 1 SEVEN OAKS 74,938 0.1% 1,083,931 1 SOUTHWEST HORIZON 53,521 0.3% 237,888 1 ST. JAMES-ASSINIBOIA 52,535 0.1% 1,087,928 1 SUNRISE 99,345 0.3% 660,419 1 SWAN VALLEY 1,103 0.0% 236,667 1 TURTLE MOUNTAIN 30,860 0.3% 149,855 1 TURTLE RIVER 1,806 0.0% 109,514 1 WESTERN 29,576 0.3% 161,363 1 WINNIPEG 109,119 0.0% 4,432,129 1 WPG. TECHNICAL COLLEGE 18,599 0.3% 88,946 1 | | • | | | 1.6% | | | | |
| SEINE RIVER 6,583 0.0% 411,342 1 SEVEN OAKS 74,938 0.1% 1,083,931 1 SOUTHWEST HORIZON 53,521 0.3% 237,888 1 ST. JAMES-ASSINIBOIA 52,535 0.1% 1,087,928 1 SUNRISE 99,345 0.3% 660,419 1 SWAN VALLEY 1,103 0.0% 236,667 1 TURTLE MOUNTAIN 30,860 0.3% 149,855 1 TURTLE RIVER 1,806 0.0% 109,514 1 WESTERN 29,576 0.3% 161,363 1 WINNIPEG 109,119 0.0% 4,432,129 1 WPG. TECHNICAL COLLEGE 18,599 0.3% 88,946 1 | | | | | 1.6% | | | | |
| SEVEN OAKS 74,938 0.1% 1,083,931 1 SOUTHWEST HORIZON 53,521 0.3% 237,888 1 ST. JAMES-ASSINIBOIA 52,535 0.1% 1,087,928 1 SUNRISE 99,345 0.3% 660,419 1 SWAN VALLEY 1,103 0.0% 236,667 1 TURTLE MOUNTAIN 30,860 0.3% 149,855 1 TURTLE RIVER 1,806 0.0% 109,514 1 WESTERN 29,576 0.3% 161,363 1 WINNIPEG 109,119 0.0% 4,432,129 1 WPG. TECHNICAL COLLEGE 18,599 0.3% 88,946 1 | | · · | | · | 1.6% | | | | |
| SOUTHWEST HORIZON 53,521 0.3% 237,888 1 ST. JAMES-ASSINIBOIA 52,535 0.1% 1,087,928 1 SUNRISE 99,345 0.3% 660,419 1 SWAN VALLEY 1,103 0.0% 236,667 1 TURTLE MOUNTAIN 30,860 0.3% 149,855 1 TURTLE RIVER 1,806 0.0% 109,514 1 WESTERN 29,576 0.3% 161,363 1 WINNIPEG 109,119 0.0% 4,432,129 1 WPG. TECHNICAL COLLEGE 18,599 0.3% 88,946 1 | | · | | | 1.7% | | | | |
| ST. JAMES-ASSINIBOIA 52,535 0.1% 1,087,928 1 SUNRISE 99,345 0.3% 660,419 1 SWAN VALLEY 1,103 0.0% 236,667 1 TURTLE MOUNTAIN 30,860 0.3% 149,855 1 TURTLE RIVER 1,806 0.0% 109,514 1 WESTERN 29,576 0.3% 161,363 1 WINNIPEG 109,119 0.0% 4,432,129 1 WPG. TECHNICAL COLLEGE 18,599 0.3% 88,946 1 | | | | · | 1.6% | | | | |
| SUNRISE 99,345 0.3% 660,419 1 SWAN VALLEY 1,103 0.0% 236,667 1 TURTLE MOUNTAIN 30,860 0.3% 149,855 1 TURTLE RIVER 1,806 0.0% 109,514 1 WESTERN 29,576 0.3% 161,363 1 WINNIPEG 109,119 0.0% 4,432,129 1 WPG. TECHNICAL COLLEGE 18,599 0.3% 88,946 1 | | · · | | · | 1.7% | | | | |
| SWAN VALLEY 1,103 0.0% 236,667 1 TURTLE MOUNTAIN 30,860 0.3% 149,855 1 TURTLE RIVER 1,806 0.0% 109,514 1 WESTERN 29,576 0.3% 161,363 1 WINNIPEG 109,119 0.0% 4,432,129 1 WPG. TECHNICAL COLLEGE 18,599 0.3% 88,946 1 | | | | | 1.7% | | | | |
| TURTLE MOUNTAIN 30,860 0.3% 149,855 1 TURTLE RIVER 1,806 0.0% 109,514 1 WESTERN 29,576 0.3% 161,363 1 WINNIPEG 109,119 0.0% 4,432,129 1 WPG. TECHNICAL COLLEGE 18,599 0.3% 88,946 1 | | · | | | 1.6% | | | | |
| TURTLE RIVER 1,806 0.0% 109,514 1 WESTERN 29,576 0.3% 161,363 1 WINNIPEG 109,119 0.0% 4,432,129 1 WPG. TECHNICAL COLLEGE 18,599 0.3% 88,946 1 | | | | · | 1.6% | | | | |
| WESTERN 29,576 0.3% 161,363 1 WINNIPEG 109,119 0.0% 4,432,129 1 WPG. TECHNICAL COLLEGE 18,599 0.3% 88,946 1 | | | | | 1.6% | | | | |
| WINNIPEG 109,119 0.0% 4,432,129 1 WPG. TECHNICAL COLLEGE 18,599 0.3% 88,946 1 | | | | | 1.5% | | | | |
| WPG. TECHNICAL COLLEGE 18,599 0.3% 88,946 1 | | | | | 1.5% | | | | |
| 2000 | | | | | | | | | |
| | | <u>.</u> | | | 1.6% | | | | |
| PINE FALLS | | | 51270 | ,_,_,_ | | | | | |
| | | 61 | 0.0% | 27 644 | 1.6% | | | | |

ANALYSIS OF TRANSPORTATION EXPENDITURES OPERATING FUND 2003/2004 ACTUAL

| | | | | TRANSPORTATI OGRAM 720) | ON | | |
|------------------------|---|-------------|-------|----------------------------|---------|---------------|---------|
| | | TRANSPORTED | PER | TOTAL KM. | COST | LOADED | COST |
| DIVISION / DISTRICT | AMOUNT | PUPILS | PUPIL | (ROUTES) | PER KM. | KM. | PER KM. |
| BEAUTIFUL PLAINS | 694,783 | 861 | 807 | 700,086 | 0.99 | 476,768 | 1.46 |
| BORDER LAND | 1,300,177 | 1,424 | 913 | 1,257,732 | 1.03 | 880,208 | 1.48 |
| BRANDON | 1,106,373 | 1,722 | 642 | 804,301 | 1.38 | 470,025 | 2.35 |
| D.S.F.M. | 2,978,367 | 2,729 | 1,091 | 1,887,612 | 1.58 | 1,149,479 | 2.59 |
| EVERGREEN | 781,426 | 1,096 | 713 | 652,347 | 1.20 | 476,523 | 1.64 |
| FLIN FLON | 133,012 | 69 | 1,928 | 16,469 | 8.08 | 9,137 | 14.56 |
| FORT LA BOSSE | 1,023,760 | 793 | 1,291 | 1,107,092 | 0.92 | 729,161 | 1.40 |
| FRONTIER | 2,962,074 | 4,685 | 632 | 1,028,492 | 2.88 | 744,081 | 3.98 |
| GARDEN VALLEY | 594,391 | 1,501 | 396 | 397,380 | 1.50 | 278,980 | 2.13 |
| HANOVER | 1,713,800 | 4,093 | 419 | 1,133,179 | 1.51 | 717,335 | 2.39 |
| INTERLAKE | 1,453,485 | 1,894 | 767 | 1,148,605 | 1.27 | 647,570 | 2.24 |
| KELSEY | 282,359 | 509 | 555 | 206,388 | 1.37 | 122,623 | 2.30 |
| LAKESHORE | 1,130,851 | 937 | 1,207 | 1,164,622 | 0.97 | 686,355 | 1.65 |
| LORD SELKIRK | 1,529,563 | 2,956 | 517 | 1,025,441 | 1.49 | 666,414 | 2.30 |
| LOUIS RIEL | 1,080,791 | 2,016 | 536 | 471,768 | 2.29 | 280,634 | 3.85 |
| MOUNTAIN VIEW | 1,697,972 | 1,663 | 1,021 | 1,285,300 | 1.32 | 1,121,148 | 1.51 |
| MYSTERY LAKE | 7,101 | N/A | , | N/A | | N/A | |
| PARK WEST | 1,697,283 | 1,185 | 1,432 | 1,593,392 | 1.07 | 1,038,790 | 1.63 |
| PEMBINA TRAILS | 1,041,901 | 1,315 | 792 | 400,368 | 2.60 | 262,352 | 3.97 |
| PINE CREEK | 854,538 | 832 | 1,027 | 914,397 | 0.93 | 567,551 | 1.51 |
| PORTAGE LA PRAIRIE | 685,226 | 941 | 728 | 645,330 | 1.06 | 415,104 | 1.65 |
| PRAIRIE ROSE | 1,220,631 | 1,384 | 882 | 1,068,094 | 1.14 | 690,808 | 1.77 |
| PRAIRIE SPIRIT | 1,883,677 | 1,521 | 1,238 | 1,753,213 | 1.07 | 1,153,455 | 1.63 |
| RED RIVER VALLEY | 1,574,279 | 1,570 | 1,003 | 1,338,253 | 1.18 | 905,130 | 1.74 |
| RIVER EAST TRANSCONA | 1,921,926 | 3,222 | 597 | 868,500 | 2.21 | 455,673 | 4.22 |
| ROLLING RIVER | 1,103,843 | 1,235 | 894 | 1,046,834 | 1.05 | 681,442 | 1.62 |
| SEINE RIVER | 1,474,082 | 2,006 | 735 | 1,002,474 | 1.47 | 659,532 | 2.24 |
| SEVEN OAKS | 1,602,737 | 2,958 | 542 | 458,640 | 3.49 | 354,956 | 4.52 |
| SOUTHWEST HORIZON | 1,333,802 | 1,046 | 1,275 | 1,451,408 | 0.92 | 840,402 | 1.59 |
| ST. JAMES-ASSINIBOIA | 929,931 | 2,094 | 444 | 396,880 | 2.34 | 247,796 | 3.75 |
| SUNRISE | 2,946,372 | 3,908 | 754 | 2,339,138 | 1.26 | 1,499,326 | 1.97 |
| SWAN VALLEY | 1,105,475 | 1,531 | 722 | 847,729 | 1.30 | 698,060 | 1.58 |
| TURTLE MOUNTAIN | 676,867 | 635 | 1,066 | 737,261 | | 464,774 | 1.46 |
| TURTLE RIVER | 651,226 | 553 | 1,178 | 849,923 | 0.77 | 555,772 | 1.17 |
| WESTERN | 358,137 | 711 | 504 | 271,831 | 1.32 | 162,120 | 2.21 |
| WINNIPEG | 2,818,198 | 1,910 | 1,475 | 1,008,727 | 2.79 | 696,008 | 4.05 |
| WPG. TECHNICAL COLLEGE | _,,,,,,,,,,,,,,,,,,,,,,,,,,,,,,,,,,,,,, | 1,010 | ., | 1,000,10 | | , | |
| PROVINCE | 46,350,416 | 59,505 | 779 | 33,279,205 | 1.39 | 21,805,492 | 2.13 |
| PINE FALLS | 49,750 | 77 | 646 | 21,005 | | 18,612 | 2.67 |
| WHITESHELL | 10,635 | | 040 | | 2.37 | 16,612 N/A | 2.07 |
| WITHESPIELL | 10,635 | N/A | | N/A | | N/A | |

ANALYSIS OF TRANSPORTATION EXPENDITURES (CONT'D) OPERATING FUND 2003/2004 ACTUAL

| | ADMINISTRATION, REGULAR AND OTHER | | | | | | |
|------------------------|-----------------------------------|---------------------|---------|--|--|--|--|
| | (PROGRA | AMS 710, 720 AND 79 | 0) | | | | |
| | | TOTAL KM. | COST | | | | |
| DIVISION / DISTRICT | AMOUNT | (LOG BOOK) | PER KM. | | | | |
| BEAUTIFUL PLAINS | 828,490 | 690,840 | 1.20 | | | | |
| BORDER LAND | 1,411,481 | 1,127,864 | 1.25 | | | | |
| BRANDON | 1,250,559 | 770,020 | 1.62 | | | | |
| D.S.F.M. | 3,242,248 | N/A | | | | | |
| EVERGREEN | 871,794 | 722,706 | 1.21 | | | | |
| FLIN FLON | 189,975 | N/A | | | | | |
| FORT LA BOSSE | 1,077,324 | 1,056,719 | 1.02 | | | | |
| FRONTIER | 3,522,475 | 1,354,100 | 2.60 | | | | |
| GARDEN VALLEY | 687,042 | 469,916 | 1.46 | | | | |
| HANOVER | 1,896,950 | 1,377,483 | 1.38 | | | | |
| INTERLAKE | 1,651,677 | 1,076,427 | 1.53 | | | | |
| KELSEY | 364,496 | 224,248 | 1.63 | | | | |
| LAKESHORE | 1,174,390 | 1,099,600 | 1.07 | | | | |
| LORD SELKIRK | 1,724,532 | 1,077,564 | 1.60 | | | | |
| LOUIS RIEL | 1,555,028 | 623,404 | 2.49 | | | | |
| MOUNTAIN VIEW | 1,915,225 | 1,327,860 | 1.44 | | | | |
| MYSTERY LAKE | 42,024 | N/A | | | | | |
| PARK WEST | 1,781,490 | 1,515,368 | 1.18 | | | | |
| PEMBINA TRAILS | 1,376,973 | 537,357 | 2.56 | | | | |
| PINE CREEK | 921,799 | 951,213 | 0.97 | | | | |
| PORTAGE LA PRAIRIE | 744,233 | 655,200 | 1.14 | | | | |
| PRAIRIE ROSE | 1,317,461 | 1,096,892 | 1.20 | | | | |
| PRAIRIE SPIRIT | 1,991,015 | 1,665,646 | 1.20 | | | | |
| RED RIVER VALLEY | 1,671,000 | 1,331,412 | 1.26 | | | | |
| RIVER EAST TRANSCONA | 2,307,365 | 897,000 | 2.57 | | | | |
| ROLLING RIVER | 1,192,698 | 1,063,135 | 1.12 | | | | |
| SEINE RIVER | 1,624,510 | 1,012,474 | 1.60 | | | | |
| SEVEN OAKS | 1,932,952 | 674,447 | 2.87 | | | | |
| SOUTHWEST HORIZON | 1,424,118 | 1,451,408 | 0.98 | | | | |
| ST. JAMES-ASSINIBOIA | 1,006,961 | 478,283 | 2.11 | | | | |
| SUNRISE | 3,156,319 | 2,637,348 | 1.20 | | | | |
| SWAN VALLEY | 1,161,680 | 811,349 | 1.43 | | | | |
| TURTLE MOUNTAIN | 696,974 | 671,069 | 1.04 | | | | |
| TURTLE RIVER | 702,638 | 839,651 | 0.84 | | | | |
| WESTERN | 418,794 | 282,400 | 1.48 | | | | |
| WINNIPEG | 3,277,045 | 1,062,724 | 3.08 | | | | |
| WPG. TECHNICAL COLLEGE | | | | | | | |
| PROVINCE | 52,111,735 | 32,633,127 | 1.60 | | | | |
| PINE FALLS | 52,736 | 21,005 | 2.51 | | | | |
| WHITESHELL | 26,211 | N/A | | | | | |

ANALYSIS OF OPERATIONS AND MAINTENANCE EXPENDITURES FOR SCHOOL BUILDINGS OPERATING FUND 2003/2004 ACTUAL

| | | | | | REPAIR | S AND |
|------------------------|-------------|----------|------------------------|-------------|------------|------------------------|
| | | MAINTEN | ANCE | | REPLACE | MENTS |
| | | COST PER | COST PER | SQ. FT. PER | | COST PER |
| DIVISION / DISTRICT | AMOUNT | PUPIL | SQ. FT. ⁽¹⁾ | PUPIL (2) | AMOUNT | SQ. FT. ⁽¹⁾ |
| BEAUTIFUL PLAINS | 992,048 | 635 | 4.18 | 152 | 235,447 | 0.99 |
| BORDER LAND | 1,761,432 | 742 | 4.55 | 163 | 78,957 | 0.20 |
| BRANDON | 4,127,607 | 581 | 3.82 | 152 | 315,527 | 0.29 |
| D.S.F.M. | 3,653,519 | 855 | 5.11 | 167 | 525,661 | 0.74 |
| EVERGREEN | 1,332,804 | 802 | 4.66 | 172 | 138,865 | 0.49 |
| FLIN FLON | 1,402,872 | 1,008 | 6.05 | 167 | 86,527 | 0.37 |
| FORT LA BOSSE | 1,124,756 | 712 | 4.17 | 171 | 103,899 | 0.38 |
| FRONTIER | 10,476,922 | 1,788 | 8.55 | 209 | 746,387 | 0.61 |
| GARDEN VALLEY | 1,504,913 | 500 | 4.35 | 115 | 56,880 | 0.16 |
| HANOVER | 3,522,810 | 557 | 4.63 | 120 | 221,187 | 0.29 |
| INTERLAKE | 2,040,901 | 614 | 4.63 | 133 | 360,006 | 0.82 |
| KELSEY | 1,518,871 | 898 | 4.47 | 201 | 63,627 | 0.19 |
| LAKESHORE | 825,614 | 622 | 3.71 | 167 | 137,066 | 0.62 |
| LORD SELKIRK | 3,458,467 | 742 | 5.34 | 139 | 183,398 | 0.28 |
| LOUIS RIEL | 11,351,150 | 756 | 5.09 | 149 | 343,801 | 0.15 |
| MOUNTAIN VIEW | 2,758,562 | 836 | 3.08 | 272 | 125,043 | 0.14 |
| MYSTERY LAKE | 2,992,165 | 921 | 6.49 | 142 | 146,109 | 0.32 |
| PARK WEST | 1,636,608 | 786 | 4.09 | 192 | 82,991 | 0.21 |
| PEMBINA TRAILS | 8,584,069 | 652 | 5.08 | 128 | 754,216 | 0.45 |
| PINE CREEK | 868,829 | 682 | 4.16 | 164 | 162,094 | 0.78 |
| PORTAGE LA PRAIRIE | 2,804,684 | 824 | 4.48 | 184 | 128,255 | 0.20 |
| PRAIRIE ROSE | 1,614,096 | 695 | 4.05 | 172 | 209,262 | 0.53 |
| PRAIRIE SPIRIT | 2,040,407 | 808 | 4.06 | 199 | 158,181 | 0.31 |
| RED RIVER VALLEY | 1,448,816 | 662 | 4.00 | 166 | 189,242 | 0.52 |
| RIVER EAST TRANSCONA | 12,319,127 | 690 | 5.07 | 136 | 720,981 | 0.30 |
| ROLLING RIVER | 1,642,841 | 785 | 4.88 | 161 | 100,655 | 0.30 |
| SEINE RIVER | 2,509,551 | 745 | 4.71 | 158 | 225,903 | 0.42 |
| SEVEN OAKS | 6,293,638 | 740 | 5.78 | 128 | 725,667 | 0.67 |
| SOUTHWEST HORIZON | 1,298,642 | 714 | 4.03 | 177 | 280,104 | 0.87 |
| ST. JAMES-ASSINIBOIA | 5,943,578 | 663 | 4.01 | 165 | 887,610 | 0.60 |
| SUNRISE | 3,056,908 | 639 | 4.50 | 142 | 168,481 | 0.25 |
| SWAN VALLEY | 1,477,381 | 790 | 4.40 | 180 | 141,561 | 0.42 |
| TURTLE MOUNTAIN | 693,781 | 574 | 3.68 | 156 | 82,146 | 0.44 |
| TURTLE RIVER | 727,269 | 920 | 3.69 | 249 | 131,212 | 0.67 |
| WESTERN | 891,658 | 610 | 4.93 | 124 | 181,180 | 1.00 |
| WINNIPEG | 23,330,937 | 752 | 4.75 | 158 | 9,894,841 | 2.02 |
| WPG. TECHNICAL COLLEGE | 577,178 | 928 | 4.59 | 202 | 37,603 | 0.30 |
| PROVINCE | 134,605,411 | 752 | 4.85 | 155 | 19,130,572 | 0.69 |
| PINE FALLS | 129,474 | 893 | N/A | N/A | 23,281 | N/A |
| WHITESHELL | 288,014 | 1,042 | N/A | N/A | _==,_== . | N/A |

⁽¹⁾ Based on area (square footage) of active school buildings as at June 30, 2004. Includes rented and leased space.

⁽²⁾ Square footage (as per note above) divided by total F.T.E. enrolment (from page 7).

| | INFORMATION | INFORMATION TECHNOLOGY EXPENDITURES (1) | | | | | | | |
|------------------------|-------------|---|-------|-----------|-------|-------|------------|------|-------|
| | SALARIES | | | SERVICES | | | EQUIPMENT | | |
| | | | PER | | | PER | | | PER |
| DIVISION / DISTRICT | AMOUNT | % | PUPIL | AMOUNT | % | PUPIL | AMOUNT | % | PUPIL |
| BEAUTIFUL PLAINS | 92,609 | 0.8% | 59 | 44,556 | 0.4% | 29 | 177,729 | 1.6% | 114 |
| BORDER LAND | 107,682 | 0.6% | 45 | 20,091 | 0.1% | 8 | 154,670 | 0.8% | 65 |
| BRANDON | 196,149 | 0.4% | 28 | 101,754 | 0.2% | 14 | 622,291 | 1.3% | 88 |
| D.S.F.M. | 156,439 | 0.4% | 37 | 243,130 | 0.6% | 57 | 267,158 | 0.6% | 63 |
| EVERGREEN | 38,125 | 0.3% | 23 | 17,714 | 0.1% | 11 | 355,145 | 2.7% | 214 |
| FLIN FLON | 91,142 | 0.9% | 65 | 22,317 | 0.2% | 16 | 77,404 | 0.7% | 56 |
| FORT LA BOSSE | 73,765 | 0.6% | 47 | 36,175 | 0.3% | 23 | 240,865 | 2.0% | 153 |
| FRONTIER | 360,236 | 0.5% | 61 | 134,374 | 0.2% | 23 | 816,934 | 1.1% | 139 |
| GARDEN VALLEY | 126,834 | 0.7% | 42 | 36,583 | 0.2% | 12 | 251,879 | 1.4% | 84 |
| HANOVER | 207,180 | 0.6% | 33 | 68,786 | 0.2% | 11 | 639,411 | 1.7% | 101 |
| INTERLAKE | 146,578 | 0.6% | 44 | 153,322 | 0.6% | 46 | 182,800 | 0.8% | 55 |
| KELSEY | 76,499 | 0.6% | 45 | 42,220 | 0.3% | 25 | 108,873 | 0.8% | 64 |
| LAKESHORE | 45,000 | 0.4% | 34 | 50,620 | 0.4% | 38 | 319,289 | 2.8% | 241 |
| LORD SELKIRK | 104,853 | 0.3% | 22 | 158,779 | 0.5% | 34 | 462,648 | 1.3% | 99 |
| LOUIS RIEL | 548,912 | 0.5% | 37 | 657,104 | 0.6% | 44 | 3,463,634 | 3.1% | 231 |
| MOUNTAIN VIEW | 156,631 | 0.6% | 47 | 41,428 | 0.2% | 13 | 310,790 | 1.1% | 94 |
| MYSTERY LAKE | 115,754 | 0.4% | 36 | 23,771 | 0.1% | 7 | 272,791 | 1.0% | 84 |
| PARK WEST | 130,694 | 0.8% | 63 | 23,934 | 0.1% | 11 | 151,987 | 0.9% | 73 |
| PEMBINA TRAILS | 805,707 | 0.8% | 61 | 480,801 | 0.5% | 37 | 1,334,362 | 1.3% | 101 |
| PINE CREEK | 46,892 | 0.5% | 37 | 16,526 | 0.2% | 13 | 91,740 | 0.9% | 72 |
| PORTAGE LA PRAIRIE | 165,106 | 0.7% | 49 | 41,811 | 0.2% | 12 | 293,878 | 1.2% | 86 |
| PRAIRIE ROSE | 112,843 | 0.6% | 49 | 72,450 | 0.4% | 31 | 190,041 | 1.0% | 82 |
| PRAIRIE SPIRIT | 199,802 | 0.9% | 79 | 105,878 | 0.5% | 42 | 426,974 | 1.9% | 169 |
| RED RIVER VALLEY | 46,294 | 0.3% | 21 | 80,578 | 0.5% | 37 | 205,713 | 1.2% | 94 |
| RIVER EAST TRANSCONA | 488,520 | 0.4% | 27 | 92,313 | 0.1% | 5 | 1,262,608 | 1.0% | 71 |
| ROLLING RIVER | 120,698 | 0.7% | 58 | 32,767 | 0.2% | 16 | 92,769 | 0.6% | 44 |
| SEINE RIVER | 73,333 | 0.3% | 22 | 61,683 | 0.2% | 18 | 576,408 | 2.3% | 171 |
| SEVEN OAKS | 102,191 | 0.2% | 12 | 162,077 | 0.2% | 19 | 1,091,112 | 1.7% | 128 |
| SOUTHWEST HORIZON | 194,241 | 1.3% | 107 | 134,101 | 0.9% | 74 | 177,178 | 1.2% | 97 |
| ST. JAMES-ASSINIBOIA | 323,761 | 0.5% | 36 | 63,561 | 0.1% | 7 | 731,172 | 1.1% | 82 |
| SUNRISE | 232,330 | 0.6% | 49 | 277,906 | 0.7% | 58 | 295,481 | 0.8% | 62 |
| SWAN VALLEY | 146,234 | 1.0% | 78 | 71,973 | 0.5% | 38 | 264,808 | 1.8% | |
| TURTLE MOUNTAIN | 27,401 | 0.3% | 23 | 12,185 | 0.1% | 10 | 61,387 | 0.7% | 51 |
| TURTLE RIVER | 36,032 | 0.5% | 46 | 42,092 | 0.6% | 53 | 121,129 | 1.8% | 153 |
| WESTERN | 107,199 | 1.0% | 73 | 6,819 | 0.1% | 5 | 128,749 | 1.2% | 88 |
| WINNIPEG | 1,647,060 | 0.6% | 53 | 392,277 | 0.2% | 13 | 3,754,878 | 1.4% | |
| WPG. TECHNICAL COLLEGE | , , | 2.0,0 | | 1,329 | 0.0% | 2 | 108,309 | 1.8% | |
| PROVINCE | 7,650,726 | 0.5% | 43 | 4,025,785 | 0.3% | 22 | 20,084,994 | 1.4% | 112 |
| PINE FALLS | | | | 5,078 | 0.4% | 35 | 7,616 | 0.6% | |
| WHITESHELL | | | | 18,022 | 0.4 % | 65 | 19,423 | 0.8% | |

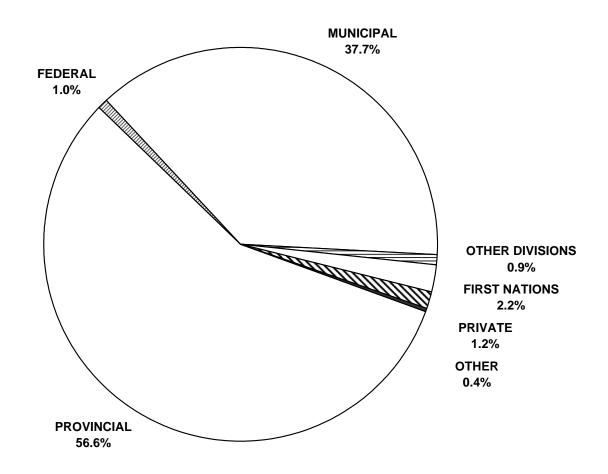
⁽¹⁾ Excludes information technology expenditures in Function 300 (Adult Learning Centres), Function 400 (Community Education and Services) and Management Information Services in Function 500. Total expenditures for Management Information Services are included on page 39 and form part of Total Information Technology Expenditures.

| | INFORMATION TECHNOLOGY EXPENDITURES (1) | | | | | | | | |
|-----------------------------|---|-----------|-------------------|------------|------|-------|--|--|--|
| | | GEMENT | | | | | | | |
| | INFORMATIO | N SERVICE | ES ⁽²⁾ | TOTAL | | | | | |
| | | | PER | PE | | | | | |
| DIVISION / DISTRICT | AMOUNT | % | PUPIL | AMOUNT | % | PUPIL | | | |
| BEAUTIFUL PLAINS | 10,601 | 0.1% | 7 | 325,495 | 2.9% | 208 | | | |
| BORDER LAND | 5,907 | 0.0% | 2 | 288,350 | 1.5% | 121 | | | |
| BRANDON | 192,646 | 0.4% | 27 | 1,112,840 | 2.3% | 157 | | | |
| D.S.F.M. | 133,993 | 0.3% | 31 | 800,720 | 1.9% | 187 | | | |
| EVERGREEN | | | | 410,984 | 3.1% | 247 | | | |
| FLIN FLON | 5,730 | 0.1% | 4 | 196,593 | 1.8% | 141 | | | |
| FORT LA BOSSE | 33,606 | 0.3% | 21 | 384,411 | 3.1% | 243 | | | |
| FRONTIER | 119,282 | 0.2% | 20 | 1,430,826 | 1.9% | 244 | | | |
| GARDEN VALLEY | 9,239 | 0.1% | 3 | 424,535 | 2.3% | 141 | | | |
| HANOVER | 25,471 | 0.1% | 4 | 940,848 | 2.6% | 149 | | | |
| INTERLAKE | 8,923 | 0.0% | 3 | 491,623 | 2.0% | 148 | | | |
| KELSEY | 0,020 | 0.070 | J | 227,592 | 1.7% | 135 | | | |
| LAKESHORE | | | | 414,909 | 3.7% | 313 | | | |
| LORD SELKIRK | 6,980 | 0.0% | 1 | 733,260 | 2.1% | 157 | | | |
| LOUIS RIEL | 129,720 | 0.1% | 9 | 4,799,370 | 4.3% | 320 | | | |
| MOUNTAIN VIEW | 46,607 | 0.1% | 14 | 555,456 | 2.1% | 168 | | | |
| MYSTERY LAKE | 40,007 | 0.270 | 17 | 412,316 | 1.5% | 127 | | | |
| PARK WEST | 7,588 | 0.0% | 4 | 314,203 | 1.9% | 151 | | | |
| PEMBINA TRAILS | 470,651 | 0.0% | 36 | 3,091,521 | 3.0% | 235 | | | |
| PINE CREEK | 12,763 | 0.3% | 10 | | 1.7% | 132 | | | |
| PORTAGE LA PRAIRIE | · · | | 2 | 167,921 | | 149 | | | |
| PRAIRIE ROSE | 6,729 | 0.0% | 6 | 507,524 | 2.0% | | | | |
| PRAIRIE ROSE PRAIRIE SPIRIT | 14,265 | 0.1% | | 389,599 | 2.1% | 168 | | | |
| RED RIVER VALLEY | 5,950 | 0.0% | 2 | 738,604 | 3.4% | 293 | | | |
| | 22,322 | 0.1% | 10 | 354,907 | 2.1% | 162 | | | |
| RIVER EAST TRANSCONA | 642,788 | 0.5% | 36 | 2,486,229 | 2.0% | 139 | | | |
| ROLLING RIVER | | | | 246,234 | 1.5% | 118 | | | |
| SEINE RIVER | 76,579 | 0.3% | 23 | 788,003 | 3.1% | 234 | | | |
| SEVEN OAKS | 215,366 | 0.3% | 25 | 1,570,746 | 2.4% | 185 | | | |
| SOUTHWEST HORIZON | 15,395 | 0.1% | 8 | 520,915 | 3.4% | 286 | | | |
| ST. JAMES-ASSINIBOIA | 110,663 | 0.2% | 12 | 1,229,157 | 1.9% | 137 | | | |
| SUNRISE | 58,207 | 0.1% | 12 | 863,924 | 2.2% | 181 | | | |
| SWAN VALLEY | 25,887 | 0.2% | 14 | 508,902 | 3.4% | 272 | | | |
| TURTLE MOUNTAIN | | | | 100,973 | 1.1% | 84 | | | |
| TURTLE RIVER | 8,111 | 0.1% | 10 | 207,364 | 3.0% | 262 | | | |
| WESTERN | 14,262 | 0.1% | 10 | 257,029 | 2.5% | 176 | | | |
| WINNIPEG | 1,051,988 | 0.4% | 34 | 6,846,203 | 2.6% | 221 | | | |
| WPG. TECHNICAL COLLEGE | 243,078 | 4.2% | 391 | 352,716 | 6.0% | 567 | | | |
| PROVINCE | 3,731,297 | 0.3% | 21 | 35,492,802 | 2.5% | 198 | | | |
| PINE FALLS | | | | 12,694 | 1.0% | 88 | | | |
| WHITESHELL | 6,001 | 0.2% | 22 | 43,446 | 1.8% | 157 | | | |

⁽¹⁾ Excludes information technology expenditures in Function 300 (Adult Learning Centres) and Function 400 (Community Education and Services).

⁽²⁾ Total Management Information Services expenditures in Function 500 (from page 26).

2003/04 OPERATING FUND REVENUE BY SOURCE



SUMMARY OF OPERATING FUND REVENUE: 2003/2004 ACTUAL

| | | | % OF OPER | ATING FUND RE | VENUES | | |
|------------------------|----------------|------------|-----------|---------------|---------|-------------|-------|
| | G | OVERNMENTS | 3 | OTHER | | PRIVATE | |
| | | | | SCHOOL | FIRST | ORG.'S & | |
| DIVISION / DISTRICT | PROVINCIAL (1) | FEDERAL | MUNICIPAL | DIVISIONS | NATIONS | INDIVIDUALS | OTHER |
| BEAUTIFUL PLAINS | 59.9% | 0.1% | 37.9% | 0.4% | | 0.6% | 1.1% |
| BORDER LAND | 59.4% | 0.5% | 35.7% | 1.0% | 2.0% | 1.0% | 0.3% |
| BRANDON | 58.8% | 0.0% | 38.7% | 0.5% | 0.6% | 1.2% | 0.2% |
| D.S.F.M. | 61.8% | 6.2% | 30.9% | 0.9% | | 0.2% | 0.1% |
| EVERGREEN | 53.6% | 0.1% | 43.9% | 0.4% | 1.0% | 1.0% | 0.1% |
| FLIN FLON | 58.5% | 0.1% | 28.4% | 1.7% | 0.5% | 10.0% | 0.7% |
| FORT LA BOSSE | 54.1% | | 39.5% | 0.2% | 5.6% | | 0.6% |
| FRONTIER | 48.1% | 14.5% | 3.9% | 0.0% | 29.4% | 3.8% | 0.4% |
| GARDEN VALLEY | 67.6% | 0.0% | 30.7% | 0.7% | | 0.1% | 0.9% |
| HANOVER | 70.3% | | 27.6% | 0.8% | | 1.0% | 0.3% |
| INTERLAKE | 63.2% | | 35.5% | 0.1% | | 0.9% | 0.3% |
| KELSEY | 70.7% | 0.1% | 25.6% | 0.2% | 2.7% | | 0.6% |
| LAKESHORE | 67.9% | | 26.3% | 0.7% | 3.8% | 1.3% | 0.0% |
| LORD SELKIRK | 58.2% | 0.1% | 38.6% | 0.6% | 0.6% | 1.5% | 0.4% |
| LOUIS RIEL | 56.0% | 0.0% | 41.9% | 0.3% | 0.0% | 1.5% | 0.2% |
| MOUNTAIN VIEW | 61.8% | 1.9% | 33.2% | 1.0% | 0.7% | 1.1% | 0.3% |
| MYSTERY LAKE | 68.1% | 0.1% | 29.5% | 0.4% | 1.5% | 0.2% | 0.2% |
| PARK WEST | 57.9% | | 35.8% | 0.1% | 5.9% | 0.1% | 0.2% |
| PEMBINA TRAILS | 45.6% | 0.0% | 51.8% | 0.8% | 0.0% | 1.3% | 0.5% |
| PINE CREEK | 63.8% | 0.0% | 35.4% | 0.4% | | 0.2% | 0.2% |
| PORTAGE LA PRAIRIE | 61.0% | 0.1% | 35.6% | 0.1% | 2.7% | 0.1% | 0.5% |
| PRAIRIE ROSE | 59.0% | 0.1% | 39.8% | 0.5% | | 0.1% | 0.5% |
| PRAIRIE SPIRIT | 62.2% | 0.1% | 35.1% | 0.1% | 1.3% | 0.9% | 0.2% |
| RED RIVER VALLEY | 58.9% | 0.0% | 37.4% | 2.0% | 0.1% | 0.9% | 0.7% |
| RIVER EAST TRANSCONA | 58.7% | 0.0% | 39.1% | 0.6% | 0.1% | 1.2% | 0.2% |
| ROLLING RIVER | 56.1% | 0.1% | 37.8% | 0.5% | 5.0% | 0.2% | 0.4% |
| SEINE RIVER | 64.1% | 0.1% | 34.8% | 0.4% | | 0.1% | 0.5% |
| SEVEN OAKS | 57.5% | 0.0% | 39.9% | 1.5% | 0.2% | 0.8% | 0.1% |
| SOUTHWEST HORIZON | 55.8% | 0.2% | 43.0% | 0.4% | | 0.3% | 0.4% |
| ST. JAMES-ASSINIBOIA | 49.1% | 0.0% | 47.5% | 1.0% | 0.1% | 1.6% | 0.7% |
| SUNRISE | 56.3% | 0.0% | 41.1% | 0.5% | 1.1% | 0.6% | 0.5% |
| SWAN VALLEY | 62.7% | 0.1% | 31.4% | 0.4% | 2.5% | 1.8% | 1.1% |
| TURTLE MOUNTAIN | 59.6% | 0.1% | 39.2% | 0.4% | | 0.3% | 0.4% |
| TURTLE RIVER | 70.3% | 0.2% | 28.2% | 0.5% | 0.4% | 0.2% | 0.2% |
| WESTERN | 61.6% | 1.2% | 34.2% | 0.6% | | 2.0% | 0.4% |
| WINNIPEG | 53.7% | 0.0% | 43.7% | 0.9% | 0.9% | 0.4% | 0.4% |
| WPG. TECHNICAL COLLEGE | 47.8% | | | 33.1% | | 18.3% | 0.8% |
| PROVINCE | 56.6% | 1.0% | 37.7% | 0.9% | 2.2% | 1.2% | 0.4% |
| PINE FALLS | 14.9% | | | 13.7% | 9.8% | 60.4% | 1.2% |
| WHITESHELL | 21.9% | | 71.9% | | | 1.1% | |

⁽¹⁾ The portion shown here is comprised of operating support only. The total provincial contribution to K-S4 public school education, which also includes teachers' retirement allowances, capital support and the education property tax credit, is 72.5.% in 2003/04. See page i for more information.

PROVINCIAL GOVERNMENT

| FUNDING OF SCHOOLS PROGRAM (1) | % OPERATING FUND REVENUE (4) 59.9% 59.4% 58.8% 61.8% 53.6% 58.5% 54.1% 48.1% 67.6% |
|--|---|
| DIVISION / DISTRICT | 59.9% 59.4% 58.8% 61.8% 53.6% 58.5% 54.1% 48.1% |
| BEAUTIFUL PLAINS 6,846,734 186,745 7,033,479 4,338 7,037,817 BORDER LAND 11,199,284 665,420 11,864,704 22,754 11,867,458 BRANDON 27,590,392 1,039,275 28,629,667 1,646 28,631,313 D.S.F.M. 21,441,198 3,245,802 24,687,000 60,613 24,747,613 EVERGREEN 6,739,278 485,503 7,224,781 7,224,781 FLIN FLON 6,139,846 180,544 6,320,390 32,929 6,353,319 FORT LA BOSSE 6,729,701 220,250 6,949,951 7,757 6,957,708 FRONTIER 26,432,139 9,451,037 35,883,176 890,263 36,773,439 GARDEN VALLEY 12,408,458 332,263 12,740,721 23,469 12,764,190 HANOVER 24,951,669 770,957 25,722,626 95,863 25,818,489 INTERLAKE 14,994,993 483,842 15,478,835 2,600 15,481,435 KELSEY 8,643,481 814,519 | 59.9% 59.4% 58.8% 61.8% 53.6% 58.5% 54.1% 48.1% |
| BORDER LAND 11,199,284 665,420 11,864,704 22,754 11,887,458 BRANDON 27,590,392 1,039,275 28,629,667 1,646 28,631,313 D.S.F.M. 21,441,198 3,245,802 24,687,000 60,613 24,747,613 EVERGREEN 6,739,278 485,503 7,224,781 7,224,781 FLIN FLON 6,139,846 180,544 6,320,390 32,929 6,353,319 FORT LA BOSSE 6,729,701 220,250 6,949,951 7,757 6,957,708 FRONTIER 26,432,139 9,451,037 35,883,176 890,263 36,773,439 GARDEN VALLEY 12,408,458 332,263 12,740,721 23,469 12,764,190 HANOVER 24,951,669 770,957 25,722,626 95,863 25,818,489 INTERLAKE 14,994,993 483,842 15,478,835 2,600 15,481,435 KELSEY 8,643,481 814,519 9,458,000 2,222 9,460,222 LAKESHORE 7,321,585 393,611 7,715,196 6,765 7,721,961 LORD SELKIRK 19,794,274 911,753 20,706,027 28,368 20,734,395 LOUIS RIEL 60,938,289 2,548,918 63,487,207 233,516 63,720,723 MOUNTAIN VIEW 16,196,191 580,328 16,676,519 31,208 18,678,089 PARK WEST 9,537,014 278,301 9,815,315 5,000 9,820,315 PEMBINA TRAILS 47,614,106 2,141,735 49,755,841 98,170 49,854,011 PINE CREEK 6,292,642 165,171 6,457,813 2,940 6,460,753 PORTAGE LA PRAIRIE 14,494,406 804,881 15,292,687 11,146,340 584 11,146,924 RIVER EAST TRANSCONA 73,761,790 3,361,785 77,123,575 119,070 77,242,645 | 59.4% 58.8% 61.8% 53.6% 58.5% 54.1% 48.1% |
| BRANDON 27,590,392 1,039,275 28,629,667 1,646 28,631,313 D.S.F.M. 21,441,198 3,245,802 24,687,000 60,613 24,747,613 EVERGREEN 6,739,278 485,503 7,224,781 7,224,781 FLIN FLON 6,139,846 180,544 6,320,390 32,929 6,353,319 FORT LA BOSSE 6,729,701 220,250 6,949,951 7,757 6,957,708 FRONTIER 26,432,139 9,451,037 35,883,176 890,263 36,773,439 GARDEN VALLEY 12,408,458 332,263 12,740,721 23,469 12,764,190 HANOVER 24,951,669 770,957 25,722,626 95,863 25,818,489 INTERLAKE 14,994,993 483,842 15,478,835 2,600 15,481,435 KELSEY 8,643,481 814,519 9,458,000 2,222 9,460,222 LAKSHORE 7,321,585 393,611 7,715,196 6,765 7,721,961 LORD SELKIRK 19,794,274 911,753 20,706,027 | 58.8% 61.8% 53.6% 58.5% 54.1% 48.1% |
| D.S.F.M. 21,441,198 3,245,802 24,687,000 60,613 24,747,613 EVERGREEN 6,739,278 485,503 7,224,781 7,224,781 7,224,781 FLIN FLON 6,139,846 180,544 6,320,390 32,929 6,353,319 FORT LA BOSSE 6,729,701 220,250 6,949,951 7,757 6,957,708 FRONTIER 26,432,139 9,451,037 35,883,176 890,263 36,773,439 GARDEN VALLEY 12,408,458 332,263 12,740,721 23,469 12,764,190 HANOVER 24,951,669 770,957 25,722,626 95,863 25,818,489 INTERLAKE 14,994,993 483,842 15,478,835 2,600 15,481,435 KELSEY 8,643,481 814,519 9,458,000 2,222 9,460,222 LAKESHORE 7,321,585 393,611 7,715,196 6,765 7,721,961 LORD SELKIRK 19,794,274 911,753 20,706,027 28,368 20,734,395 LOUIS RIEL 60,938,289 2,548,918 63,487,207 233,516 63,720,723 MOUNTAIN VIEW 16,196,191 580,328 16,776,519 31,208 16,807,727 MYSTERY LAKE 18,150,230 527,859 18,678,089 18,678,089 PARK WEST 9,537,014 278,301 9,815,315 5,000 9,820,315 PEMBINA TRAILS 47,614,106 2,141,735 49,755,841 98,170 49,854,011 PINE CREEK 6,292,642 165,171 6,457,813 2,940 6,460,753 PORTAGE LA PRAIRIE 14,494,406 804,881 15,299,287 3,348 15,302,635 PRAIRIE ROSE 10,768,629 657,008 11,425,637 4,368 11,430,005 PRAIRIE SPIRIT 13,220,486 526,390 13,746,876 24,758 13,771,634 RED RIVER VALLEY 10,339,802 806,538 11,146,340 584 11,146,924 RIVER EAST TRANSCONA 73,761,790 3,361,785 77,123,575 119,070 77,242,645 | 61.8% 53.6% 58.5% 54.1% 48.1% |
| EVERGREEN 6,739,278 485,503 7,224,781 7,224,781 FLIN FLON 6,139,846 180,544 6,320,390 32,929 6,353,319 FORT LA BOSSE 6,729,701 220,250 6,949,951 7,757 6,957,708 FRONTIER 26,432,139 9,451,037 35,883,176 890,263 36,773,439 GARDEN VALLEY 12,408,458 332,263 12,740,721 23,469 12,764,190 HANOVER 24,951,669 770,957 25,722,626 95,863 25,818,489 INTERLAKE 14,994,993 483,842 15,478,835 2,600 15,481,435 KELSEY 8,643,481 814,519 9,458,000 2,222 9,460,222 LAKESHORE 7,321,585 393,611 7,715,196 6,765 7,721,961 LORD SELKIRK 19,794,274 911,753 20,706,027 28,368 20,734,395 LOUIS RIEL 60,938,289 2,548,918 63,487,207 233,516 63,720,723 MOUNTAIN VIEW 16,196,191 580,328 16,776,519 31,208 16,807,727 MYSTERY LAKE 18,150,230 527,859 18,678,089 18,678,089 PARK WEST 9,537,014 278,301 9,815,315 5,000 9,820,315 PEMBINA TRAILS 47,614,106 2,141,735 49,755,841 98,170 49,854,011 PINE CREEK 6,292,642 165,171 6,457,813 2,940 6,460,753 PORTAGE LA PRAIRIE 14,494,406 804,881 15,299,287 3,348 15,302,635 PRAIRIE ROSE 10,768,629 657,008 11,425,637 4,368 11,430,005 PRAIRIE SPIRIT 13,220,486 526,390 13,746,876 24,758 13,771,634 RED RIVER EAST TRANSCONA 73,761,790 3,361,785 77,123,575 119,070 77,242,645 | 53.6% 58.5% 54.1% 48.1% |
| FLIN FLON 6,139,846 180,544 6,320,390 32,929 6,353,319 FORT LA BOSSE 6,729,701 220,250 6,949,951 7,757 6,957,708 FRONTIER 26,432,139 9,451,037 35,883,176 890,263 36,773,439 GARDEN VALLEY 12,408,458 332,263 12,740,721 23,469 12,764,190 HANOVER 24,951,669 770,957 25,722,626 95,863 25,818,489 INTERLAKE 14,994,993 483,842 15,478,835 2,600 15,481,435 KELSEY 8,643,481 814,519 9,458,000 2,222 9,460,222 LAKESHORE 7,321,585 393,611 7,715,196 6,765 7,721,961 LORD SELKIRK 19,794,274 911,753 20,706,027 28,368 20,734,395 LOUIS RIEL 60,938,289 2,548,918 63,487,207 233,516 63,720,723 MOUNTAIN VIEW 16,196,191 580,328 16,776,519 31,208 16,807,727 MYSTERY LAKE 18,150,230 527,859 PARK WEST 9,537,014 278,301 9,815,315 5,000 9,820,315 PEMBINA TRAILS 47,614,106 2,141,735 49,755,841 98,170 49,854,011 PINE CREEK 6,292,642 165,171 6,457,813 2,940 6,460,753 PORTAGE LA PRAIRIE 14,494,406 804,881 15,299,287 3,348 15,302,635 PRAIRIE ROSE 10,768,629 657,008 11,425,637 4,368 11,430,005 PRAIRIE SPIRIT 13,220,486 526,390 13,746,876 24,758 119,070 77,242,645 RIVER EAST TRANSCONA 73,761,790 3,361,785 77,123,575 119,070 77,242,645 | 58.5% 54.1% 48.1% |
| FORT LA BOSSE 6,729,701 220,250 6,949,951 7,757 6,957,708 FRONTIER 26,432,139 9,451,037 35,883,176 890,263 36,773,439 GARDEN VALLEY 12,408,458 332,263 12,740,721 23,469 12,764,190 HANOVER 24,951,669 770,957 25,722,626 95,863 25,818,489 INTERLAKE 14,994,993 483,842 15,478,835 2,600 15,481,435 KELSEY 8,643,481 814,519 9,458,000 2,222 9,460,222 LAKESHORE 7,321,585 393,611 7,715,196 6,765 7,721,961 LORD SELKIRK 19,794,274 911,753 20,706,027 28,368 20,734,395 LOUIS RIEL 60,938,289 2,548,918 63,487,207 233,516 63,720,723 MOUNTAIN VIEW 16,196,191 580,328 16,776,519 31,208 16,807,727 MYSTERY LAKE 18,150,230 527,859 18,678,089 18,678,089 PARK WEST 9,537,014 278,301 9,815,315 5,000 9,820,315 PEMBINA TRAILS 47,614,106 2,141,735 49,755,841 98,170 49,854,011 PINE CREEK 6,292,642 165,171 6,457,813 2,940 6,460,753 PORTAGE LA PRAIRIE 14,494,406 804,881 15,299,287 3,348 15,302,635 PRAIRIE ROSE 10,768,629 657,008 11,425,637 4,368 11,430,005 PRAIRIE SPIRIT 13,220,486 526,390 13,746,876 24,758 13,771,634 RED RIVER VALLEY 10,339,802 806,538 11,146,340 584 11,146,924 RIVER EAST TRANSCONA 73,761,790 3,361,785 77,123,575 119,070 77,242,645 | 54.1% 48.1% |
| FRONTIER 26,432,139 9,451,037 35,883,176 890,263 36,773,439 GARDEN VALLEY 12,408,458 332,263 12,740,721 23,469 12,764,190 HANOVER 24,951,669 770,957 25,722,626 95,863 25,818,489 INTERLAKE 14,994,993 483,842 15,478,835 2,600 15,481,435 KELSEY 8,643,481 814,519 9,458,000 2,222 9,460,222 LAKESHORE 7,321,585 393,611 7,715,196 6,765 7,721,961 LORD SELKIRK 19,794,274 911,753 20,706,027 28,368 20,734,395 LOUIS RIEL 60,938,289 2,548,918 63,487,207 233,516 63,720,723 MOUNTAIN VIEW 16,196,191 580,328 16,776,519 31,208 16,807,727 MYSTERY LAKE 18,150,230 527,859 18,678,089 18,678,089 PARK WEST 9,537,014 278,301 9,815,315 5,000 9,820,315 PEMBINA TRAILS 47,614,106 2,141,735 49,755,841 98,170 49,854,011 PINE CREEK 6,292,642 165,171 6,457,813 2,940 6,460,753 PORTAGE LA PRAIRIE 14,494,406 804,881 15,299,287 3,348 15,302,635 PRAIRIE ROSE 10,768,629 657,008 11,425,637 4,368 11,430,005 PRAIRIE SPIRIT 13,220,486 526,390 13,746,876 24,758 13,771,634 RED RIVER VALLEY 10,339,802 806,538 11,146,340 584 11,146,924 RIVER EAST TRANSCONA 73,761,790 3,361,785 77,123,575 119,070 77,242,645 | 48.1% |
| GARDEN VALLEY 12,408,458 332,263 12,740,721 23,469 12,764,190 HANOVER 24,951,669 770,957 25,722,626 95,863 25,818,489 INTERLAKE 14,994,993 483,842 15,478,835 2,600 15,481,435 KELSEY 8,643,481 814,519 9,458,000 2,222 9,460,222 LAKESHORE 7,321,585 393,611 7,715,196 6,765 7,721,961 LORD SELKIRK 19,794,274 911,753 20,706,027 28,368 20,734,395 LOUIS RIEL 60,938,289 2,548,918 63,487,207 233,516 63,720,723 MOUNTAIN VIEW 16,196,191 580,328 16,776,519 31,208 16,807,727 MYSTERY LAKE 18,150,230 527,859 18,678,089 18,678,089 PARK WEST 9,537,014 278,301 9,815,315 5,000 9,820,315 PEMBINA TRAILS 47,614,106 2,141,735 49,755,841 98,170 49,854,011 PINE CREEK 6,292,642 165,171 | |
| GARDEN VALLEY 12,408,458 332,263 12,740,721 23,469 12,764,190 HANOVER 24,951,669 770,957 25,722,626 95,863 25,818,489 INTERLAKE 14,994,993 483,842 15,478,835 2,600 15,481,435 KELSEY 8,643,481 814,519 9,458,000 2,222 9,460,222 LAKESHORE 7,321,585 393,611 7,715,196 6,765 7,721,961 LORD SELKIRK 19,794,274 911,753 20,706,027 28,368 20,734,395 LOUIS RIEL 60,938,289 2,548,918 63,487,207 233,516 63,720,723 MOUNTAIN VIEW 16,196,191 580,328 16,776,519 31,208 16,807,727 MYSTERY LAKE 18,150,230 527,859 18,678,089 18,678,089 PARK WEST 9,537,014 278,301 9,815,315 5,000 9,820,315 PEMBINA TRAILS 47,614,106 2,141,735 49,755,841 98,170 49,854,011 PINE CREEK 6,292,642 165,171 | 67.6% |
| HANOVER INTERLAKE INTERLAK | |
| INTERLAKE 14,994,993 483,842 15,478,835 2,600 15,481,435 KELSEY 8,643,481 814,519 9,458,000 2,222 9,460,222 LAKESHORE 7,321,585 393,611 7,715,196 6,765 7,721,961 LORD SELKIRK 19,794,274 911,753 20,706,027 28,368 20,734,395 LOUIS RIEL 60,938,289 2,548,918 63,487,207 233,516 63,720,723 MOUNTAIN VIEW 16,196,191 580,328 16,776,519 31,208 16,807,727 MYSTERY LAKE 18,150,230 527,859 18,678,089 18,678,089 PARK WEST 9,537,014 278,301 9,815,315 5,000 9,820,315 PEMBINA TRAILS 47,614,106 2,141,735 49,755,841 98,170 49,854,011 PINE CREEK 6,292,642 165,171 6,457,813 2,940 6,460,753 PORTAGE LA PRAIRIE 14,494,406 804,881 15,299,287 3,348 15,302,635 PRAIRIE ROSE 10,768,629 657,008 11,425,637 4,368 11,430,005 PRAIRIE SPIRIT 13,220,486 526,390 13,746,876 24,758 13,771,634 RED RIVER VALLEY 10,339,802 806,538 11,146,340 584 11,146,924 RIVER EAST TRANSCONA 73,761,790 3,361,785 77,123,575 119,070 77,242,645 | 70.3% |
| KELSEY 8,643,481 814,519 9,458,000 2,222 9,460,222 LAKESHORE 7,321,585 393,611 7,715,196 6,765 7,721,961 LORD SELKIRK 19,794,274 911,753 20,706,027 28,368 20,734,395 LOUIS RIEL 60,938,289 2,548,918 63,487,207 233,516 63,720,723 MOUNTAIN VIEW 16,196,191 580,328 16,776,519 31,208 16,807,727 MYSTERY LAKE 18,150,230 527,859 18,678,089 18,678,089 PARK WEST 9,537,014 278,301 9,815,315 5,000 9,820,315 PEMBINA TRAILS 47,614,106 2,141,735 49,755,841 98,170 49,854,011 PINE CREEK 6,292,642 165,171 6,457,813 2,940 6,460,753 PORTAGE LA PRAIRIE 14,494,406 804,881 15,299,287 3,348 15,302,635 PRAIRIE ROSE 10,768,629 657,008 11,425,637 4,368 11,430,005 PRAIRIE SPIRIT 13,220,486 526,3 | 63.2% |
| LAKESHORE 7,321,585 393,611 7,715,196 6,765 7,721,961 LORD SELKIRK 19,794,274 911,753 20,706,027 28,368 20,734,395 LOUIS RIEL 60,938,289 2,548,918 63,487,207 233,516 63,720,723 MOUNTAIN VIEW 16,196,191 580,328 16,776,519 31,208 16,807,727 MYSTERY LAKE 18,150,230 527,859 18,678,089 18,678,089 PARK WEST 9,537,014 278,301 9,815,315 5,000 9,820,315 PEMBINA TRAILS 47,614,106 2,141,735 49,755,841 98,170 49,854,011 PINE CREEK 6,292,642 165,171 6,457,813 2,940 6,460,753 PORTAGE LA PRAIRIE 14,494,406 804,881 15,299,287 3,348 15,302,635 PRAIRIE ROSE 10,768,629 657,008 11,425,637 4,368 11,430,005 PRAIRIE SPIRIT 13,220,486 526,390 13,746,876 24,758 13,771,634 RED RIVER VALLEY 10,339,802 806,538 11,146,340 584 11,146,924 RIVE | 70.7% |
| LORD SELKIRK 19,794,274 911,753 20,706,027 28,368 20,734,395 LOUIS RIEL 60,938,289 2,548,918 63,487,207 233,516 63,720,723 MOUNTAIN VIEW 16,196,191 580,328 16,776,519 31,208 16,807,727 MYSTERY LAKE 18,150,230 527,859 18,678,089 18,678,089 PARK WEST 9,537,014 278,301 9,815,315 5,000 9,820,315 PEMBINA TRAILS 47,614,106 2,141,735 49,755,841 98,170 49,854,011 PINE CREEK 6,292,642 165,171 6,457,813 2,940 6,460,753 PORTAGE LA PRAIRIE 14,494,406 804,881 15,299,287 3,348 15,302,635 PRAIRIE ROSE 10,768,629 657,008 11,425,637 4,368 11,430,005 PRAIRIE SPIRIT 13,220,486 526,390 13,746,876 24,758 13,771,634 RED RIVER VALLEY 10,339,802 806,538 11,146,340 584 11,146,924 RIVER EAST TRANSCONA 73,761, | 67.9% |
| LOUIS RIEL 60,938,289 2,548,918 63,487,207 233,516 63,720,723 MOUNTAIN VIEW 16,196,191 580,328 16,776,519 31,208 16,807,727 MYSTERY LAKE 18,150,230 527,859 18,678,089 18,678,089 PARK WEST 9,537,014 278,301 9,815,315 5,000 9,820,315 PEMBINA TRAILS 47,614,106 2,141,735 49,755,841 98,170 49,854,011 PINE CREEK 6,292,642 165,171 6,457,813 2,940 6,460,753 PORTAGE LA PRAIRIE 14,494,406 804,881 15,299,287 3,348 15,302,635 PRAIRIE ROSE 10,768,629 657,008 11,425,637 4,368 11,430,005 PRAIRIE SPIRIT 13,220,486 526,390 13,746,876 24,758 13,771,634 RED RIVER VALLEY 10,339,802 806,538 11,146,340 584 11,146,924 RIVER EAST TRANSCONA 73,761,790 3,361,785 77,123,575 119,070 77,242,645 | 58.2% |
| MOUNTAIN VIEW 16,196,191 580,328 16,776,519 31,208 16,807,727 MYSTERY LAKE 18,150,230 527,859 18,678,089 18,678,089 PARK WEST 9,537,014 278,301 9,815,315 5,000 9,820,315 PEMBINA TRAILS 47,614,106 2,141,735 49,755,841 98,170 49,854,011 PINE CREEK 6,292,642 165,171 6,457,813 2,940 6,460,753 PORTAGE LA PRAIRIE 14,494,406 804,881 15,299,287 3,348 15,302,635 PRAIRIE ROSE 10,768,629 657,008 11,425,637 4,368 11,430,005 PRAIRIE SPIRIT 13,220,486 526,390 13,746,876 24,758 13,771,634 RED RIVER VALLEY 10,339,802 806,538 11,146,340 584 11,146,924 RIVER EAST TRANSCONA 73,761,790 3,361,785 77,123,575 119,070 77,242,645 | 56.0% |
| MYSTERY LAKE 18,150,230 527,859 18,678,089 18,678,089 PARK WEST 9,537,014 278,301 9,815,315 5,000 9,820,315 PEMBINA TRAILS 47,614,106 2,141,735 49,755,841 98,170 49,854,011 PINE CREEK 6,292,642 165,171 6,457,813 2,940 6,460,753 PORTAGE LA PRAIRIE 14,494,406 804,881 15,299,287 3,348 15,302,635 PRAIRIE ROSE 10,768,629 657,008 11,425,637 4,368 11,430,005 PRAIRIE SPIRIT 13,220,486 526,390 13,746,876 24,758 13,771,634 RED RIVER VALLEY 10,339,802 806,538 11,146,340 584 11,146,924 RIVER EAST TRANSCONA 73,761,790 3,361,785 77,123,575 119,070 77,242,645 | 61.8% |
| PARK WEST 9,537,014 278,301 9,815,315 5,000 9,820,315 PEMBINA TRAILS 47,614,106 2,141,735 49,755,841 98,170 49,854,011 PINE CREEK 6,292,642 165,171 6,457,813 2,940 6,460,753 PORTAGE LA PRAIRIE 14,494,406 804,881 15,299,287 3,348 15,302,635 PRAIRIE ROSE 10,768,629 657,008 11,425,637 4,368 11,430,005 PRAIRIE SPIRIT 13,220,486 526,390 13,746,876 24,758 13,771,634 RED RIVER VALLEY 10,339,802 806,538 11,146,340 584 11,146,924 RIVER EAST TRANSCONA 73,761,790 3,361,785 77,123,575 119,070 77,242,645 | 68.1% |
| PEMBINA TRAILS 47,614,106 2,141,735 49,755,841 98,170 49,854,011 PINE CREEK 6,292,642 165,171 6,457,813 2,940 6,460,753 PORTAGE LA PRAIRIE 14,494,406 804,881 15,299,287 3,348 15,302,635 PRAIRIE ROSE 10,768,629 657,008 11,425,637 4,368 11,430,005 PRAIRIE SPIRIT 13,220,486 526,390 13,746,876 24,758 13,771,634 RED RIVER VALLEY 10,339,802 806,538 11,146,340 584 11,146,924 RIVER EAST TRANSCONA 73,761,790 3,361,785 77,123,575 119,070 77,242,645 | 57.9% |
| PINE CREEK 6,292,642 165,171 6,457,813 2,940 6,460,753 PORTAGE LA PRAIRIE 14,494,406 804,881 15,299,287 3,348 15,302,635 PRAIRIE ROSE 10,768,629 657,008 11,425,637 4,368 11,430,005 PRAIRIE SPIRIT 13,220,486 526,390 13,746,876 24,758 13,771,634 RED RIVER VALLEY 10,339,802 806,538 11,146,340 584 11,146,924 RIVER EAST TRANSCONA 73,761,790 3,361,785 77,123,575 119,070 77,242,645 | 45.6% |
| PORTAGE LA PRAIRIE 14,494,406 804,881 15,299,287 3,348 15,302,635 PRAIRIE ROSE 10,768,629 657,008 11,425,637 4,368 11,430,005 PRAIRIE SPIRIT 13,220,486 526,390 13,746,876 24,758 13,771,634 RED RIVER VALLEY 10,339,802 806,538 11,146,340 584 11,146,924 RIVER EAST TRANSCONA 73,761,790 3,361,785 77,123,575 119,070 77,242,645 | 63.8% |
| PRAIRIE ROSE 10,768,629 657,008 11,425,637 4,368 11,430,005 PRAIRIE SPIRIT 13,220,486 526,390 13,746,876 24,758 13,771,634 RED RIVER VALLEY 10,339,802 806,538 11,146,340 584 11,146,924 RIVER EAST TRANSCONA 73,761,790 3,361,785 77,123,575 119,070 77,242,645 | 61.0% |
| PRAIRIE SPIRIT 13,220,486 526,390 13,746,876 24,758 13,771,634 RED RIVER VALLEY 10,339,802 806,538 11,146,340 584 11,146,924 RIVER EAST TRANSCONA 73,761,790 3,361,785 77,123,575 119,070 77,242,645 | 59.0% |
| RED RIVER VALLEY 10,339,802 806,538 11,146,340 584 11,146,924 RIVER EAST TRANSCONA 73,761,790 3,361,785 77,123,575 119,070 77,242,645 | 62.2% |
| RIVER EAST TRANSCONA 73,761,790 3,361,785 77,123,575 119,070 77,242,645 | 58.9% |
| | 58.7% |
| ROLLING RIVER 9,086,417 410,472 9,496,889 9,496,889 9,496,889 | 56.1% |
| SEINE RIVER 16,681,436 677,879 17,359,315 51,758 17,411,073 | 64.1% |
| SEVEN OAKS 36,979,734 1,571,580 38,551,314 86,697 38,638,011 | 57.5% |
| SOUTHWEST HORIZON 8,203,958 339,702 8,543,660 109,889 8,653,549 | 55.8% |
| ST. JAMES-ASSINIBOIA 32,632,716 1,464,916 34,097,632 63,808 34,161,440 | 49.1% |
| SUNRISE 21,705,507 1,817,476 23,522,983 23,522,983 | 56.3% |
| SWAN VALLEY 9,446,425 333,939 9,780,364 57,831 9,838,195 | 62.7% |
| TURTLE MOUNTAIN 5,314,668 299,143 5,613,811 410 5,614,221 | 59.6% |
| TURTLE RIVER 4,851,527 138,097 4,989,624 4,989,624 | 70.3% |
| WESTERN 5,989,827 552,778 6,542,605 19,195 6,561,800 | 61.6% |
| WINNIPEG 130,727,242 9,739,677 140,466,919 1,861,321 142,328,240 | 53.7% |
| WPG. TECHNICAL COLLEGE 761,546 4,069,332 4,830,878 4,830,878 | 47.8% |
| PROVINCE 764,927,620 52,995,426 817,923,046 3,953,458 821,876,504 | 56.6% |
| PINE FALLS 189,804 189,804 189,804 | 14.9% |
| WHITESHELL 500,297 32,925 533,222 1,823 535,045 | 21.9% |

⁽¹⁾ See appendix for more detail.

⁽²⁾ Includes other miscellaneous support (Institutional Programs, Adult Learning Centres, General Support Grant, etc.).

⁽³⁾ Includes revenue from other provincial government departments.

⁽⁴⁾ The portion shown here is comprised of operating support only. The total provincial contribution to K-S4 public school education, which also includes teachers' retirement allowances, capital support and the education property tax credit, is 72.5% in 2003/04. See page i for more information.

| | FEDERA | L | MUNICIPA | AL | OTHER SCH | OOL | | |
|------------------------|------------|-------|-------------|-----------|------------|-------|------------|-------|
| | GOVERNMI | ENT | GOVERNM | ENT | DIVISION | s | FIRST NAT | IONS |
| DIVISION / DISTRICT | REVENUE | % | REVENUE | % | REVENUE | % | REVENUE | % |
| BEAUTIFUL PLAINS | 10,000 | 0.1% | 4,453,000 | 37.9% | 49,395 | 0.4% | | |
| BORDER LAND | 105,579 | 0.5% | 7,149,341 | 35.7% | 205,728 | 1.0% | 401,448 | 2.0% |
| BRANDON | 16,559 | 0.0% | 18,869,600 | 38.7% | 222,345 | 0.5% | 285,652 | 0.6% |
| D.S.F.M. | 2,476,885 | 6.2% | 12,382,047 | 30.9% | 366,625 | 0.9% | · | |
| EVERGREEN | 11,550 | 0.1% | 5,919,557 | 43.9% | 56,112 | 0.4% | 131,596 | 1.0% |
| FLIN FLON | 14,272 | 0.1% | 3,080,475 | 28.4% | 187,722 | 1.7% | 51,996 | 0.5% |
| FORT LA BOSSE | , | | 5,074,563 | 39.5% | 28,706 | 0.2% | 722,820 | 5.6% |
| FRONTIER | 11,063,084 | 14.5% | 3,007,507 | 3.9% | 21,384 | 0.0% | 22,464,441 | 29.4% |
| GARDEN VALLEY | 5,000 | 0.0% | 5,800,000 | 30.7% | 140,520 | 0.7% | | |
| HANOVER | | | 10,124,801 | 27.6% | 294,411 | 0.8% | | |
| INTERLAKE | | | 8,690,000 | 35.5% | 34,506 | 0.1% | | |
| KELSEY | 18,261 | 0.1% | 3,428,621 | 25.6% | 24,492 | 0.2% | 359,220 | 2.7% |
| LAKESHORE | | | 2,995,117 | 26.3% | 78,601 | 0.7% | 432,836 | 3.8% |
| LORD SELKIRK | 29,836 | 0.1% | 13,731,793 | 38.6% | 215,418 | 0.6% | 226,563 | 0.6% |
| LOUIS RIEL | 44,997 | 0.0% | 47,602,415 | 41.9% | 359,792 | 0.3% | 5,162 | 0.0% |
| MOUNTAIN VIEW | 509,766 | 1.9% | 9,019,859 | 33.2% | 267,681 | 1.0% | 185,089 | 0.7% |
| MYSTERY LAKE | 19,202 | 0.1% | 8,091,364 | 29.5% | 106,677 | 0.4% | 402,634 | 1.5% |
| PARK WEST | | | 6,067,646 | 35.8% | 9,387 | 0.1% | 1,002,225 | 5.9% |
| PEMBINA TRAILS | 18,960 | 0.0% | 56,704,722 | 51.8% | 822,497 | 0.8% | 14,600 | 0.0% |
| PINE CREEK | 1,030 | 0.0% | 3,589,423 | 35.4% | 36,926 | 0.4% | | |
| PORTAGE LA PRAIRIE | 19,165 | 0.1% | 8,934,693 | 35.6% | 21,397 | 0.1% | 685,115 | 2.7% |
| PRAIRIE ROSE | 13,860 | 0.1% | 7,717,707 | 39.8% | 96,839 | 0.5% | | |
| PRAIRIE SPIRIT | 16,522 | 0.1% | 7,775,986 | 35.1% | 32,525 | 0.1% | 286,196 | 1.3% |
| RED RIVER VALLEY | 4,427 | 0.0% | 7,074,212 | 37.4% | 386,005 | 2.0% | 10,202 | 0.1% |
| RIVER EAST TRANSCONA | 41,237 | 0.0% | 51,478,742 | 39.1% | 804,665 | 0.6% | 75,902 | 0.1% |
| ROLLING RIVER | 17,765 | 0.1% | 6,396,058 | 37.8% | 81,027 | 0.5% | 849,758 | 5.0% |
| SEINE RIVER | 20,212 | 0.1% | 9,443,548 | 34.8% | 106,368 | 0.4% | | |
| SEVEN OAKS | 5,654 | 0.0% | 26,788,441 | 39.9% | 985,716 | 1.5% | 112,243 | 0.2% |
| SOUTHWEST HORIZON | 28,144 | 0.2% | 6,667,727 | 43.0% | 60,204 | 0.4% | | |
| ST. JAMES-ASSINIBOIA | 4,865 | 0.0% | 33,032,548 | 47.5% | 721,464 | 1.0% | 47,663 | 0.1% |
| SUNRISE | 16,474 | 0.0% | 17,168,162 | 41.1% | 229,197 | 0.5% | 441,762 | 1.1% |
| SWAN VALLEY | 22,027 | 0.1% | 4,920,560 | 31.4% | 61,532 | 0.4% | 391,259 | 2.5% |
| TURTLE MOUNTAIN | 9,999 | 0.1% | 3,685,514 | 39.2% | 35,127 | 0.4% | | |
| TURTLE RIVER | 16,700 | 0.2% | 1,999,524 | 28.2% | 34,646 | 0.5% | 24,930 | 0.4% |
| WESTERN | 126,715 | 1.2% | 3,636,948 | 34.2% | 66,475 | 0.6% | | |
| WINNIPEG | 12,325 | 0.0% | 115,880,226 | 43.7% | 2,490,170 | 0.9% | 2,359,415 | 0.9% |
| WPG. TECHNICAL COLLEGE | | | | | 3,350,164 | 33.1% | | |
| PROVINCE | 14,721,072 | 1.0% | 548,382,447 | 37.7% | 13,092,446 | 0.9% | 31,970,727 | 2.2% |
| PINE FALLS | | | | | 174,878 | 13.7% | 124,770 | 9.8% |
| WHITESHELL | | | 1,751,822 | 71.9% | | 4.9% | | |

| | PRIVATE ORGANIZATIONS & INDIVIDUALS | | OTHER | ₹ | TOTAL NON-PROVIN REVENU | | TOTAL OPERATING FUND |
|------------------------|-------------------------------------|-------|-----------|------|-------------------------------|-------|----------------------|
| DIVISION / DISTRICT | REVENUE | % | REVENUE | % | REVENUE | % | REVENUE |
| BEAUTIFUL PLAINS | 64,839 | 0.6% | 126,953 | 1.1% | 4,704,187 | 40.1% | 11,742,004 |
| BORDER LAND | 201,237 | 1.0% | 69,353 | 0.3% | 8,132,686 | 40.6% | 20,020,144 |
| BRANDON | 597,469 | 1.2% | 74,486 | 0.2% | 20,066,111 | 41.2% | 48,697,424 |
| D.S.F.M. | 63,357 | 0.2% | 25,946 | 0.1% | 15,314,860 | 38.2% | 40,062,473 |
| EVERGREEN | 131,454 | 1.0% | 8,624 | 0.1% | 6,258,893 | 46.4% | 13,483,674 |
| FLIN FLON | 1,090,141 | 10.0% | 73,306 | 0.7% | 4,497,912 | 41.5% | 10,851,231 |
| FORT LA BOSSE | | | 72,177 | 0.6% | 5,898,266 | 45.9% | 12,855,974 |
| FRONTIER | 2,908,277 | 3.8% | 275,537 | 0.4% | 39,740,230 | 51.9% | 76,513,669 |
| GARDEN VALLEY | 11,772 | 0.1% | 171,203 | 0.9% | 6,128,495 | 32.4% | 18,892,685 |
| HANOVER | 356,940 | 1.0% | 126,049 | 0.3% | 10,902,201 | 29.7% | 36,720,690 |
| INTERLAKE | 219,368 | 0.9% | 71,907 | 0.3% | 9,015,781 | 36.8% | 24,497,216 |
| KELSEY | , | | 86,833 | 0.6% | 3,917,427 | 29.3% | 13,377,649 |
| LAKESHORE | 143,469 | 1.3% | 5,617 | 0.0% | 3,655,640 | 32.1% | 11,377,601 |
| LORD SELKIRK | 524,291 | 1.5% | 145,143 | 0.4% | 14,873,044 | 41.8% | 35,607,439 |
| LOUIS RIEL | 1,739,959 | 1.5% | 234,349 | 0.2% | 49,986,674 | 44.0% | 113,707,397 |
| MOUNTAIN VIEW | 301,900 | 1.1% | 83,293 | 0.3% | 10,367,588 | 38.2% | 27,175,315 |
| MYSTERY LAKE | 61,557 | 0.2% | 53,470 | 0.2% | 8,734,904 | 31.9% | 27,412,993 |
| PARK WEST | 14,593 | 0.1% | 32,179 | 0.2% | 7,126,030 | 42.1% | 16,946,345 |
| PEMBINA TRAILS | 1,456,922 | 1.3% | 500,203 | 0.5% | 59,517,904 | 54.4% | 109,371,915 |
| PINE CREEK | 23,102 | 0.2% | 15,706 | 0.2% | 3,666,187 | 36.2% | 10,126,940 |
| PORTAGE LA PRAIRIE | 25,769 | 0.1% | 116,145 | 0.5% | 9,802,284 | 39.0% | 25,104,919 |
| PRAIRIE ROSE | 14,689 | 0.1% | 99,333 | 0.5% | 7,942,428 | 41.0% | 19,372,433 |
| PRAIRIE SPIRIT | 197,600 | 0.9% | 50,892 | 0.2% | 8,359,721 | 37.8% | 22,131,355 |
| RED RIVER VALLEY | 162,065 | 0.9% | 131,869 | 0.7% | 7,768,780 | 41.1% | 18,915,704 |
| RIVER EAST TRANSCONA | 1,585,196 | 1.2% | 327,681 | 0.2% | 54,313,423 | 41.3% | 131,556,068 |
| ROLLING RIVER | 30,715 | 0.2% | 63,082 | 0.4% | 7,438,405 | 43.9% | 16,935,294 |
| SEINE RIVER | 23,076 | 0.1% | 148,499 | 0.5% | 9,741,703 | 35.9% | 27,152,776 |
| SEVEN OAKS | 548,156 | 0.8% | 76,539 | 0.1% | 28,516,749 | 42.5% | 67,154,760 |
| SOUTHWEST HORIZON | 44,716 | 0.3% | 59,679 | 0.4% | 6,860,470 | 44.2% | 15,514,019 |
| ST. JAMES-ASSINIBOIA | 1,138,479 | 1.6% | 495,967 | 0.7% | 35,440,986 | 50.9% | 69,602,426 |
| SUNRISE | 233,456 | 0.6% | 206,055 | 0.5% | 18,295,106 | 43.7% | 41,818,089 |
| SWAN VALLEY | 286,510 | 1.8% | 172,221 | 1.1% | 5,854,109 | 37.3% | 15,692,304 |
| TURTLE MOUNTAIN | 28,092 | 0.3% | 38,988 | 0.4% | 3,797,720 | 40.4% | 9,411,941 |
| TURTLE RIVER | 16,999 | 0.3% | 10,918 | 0.4% | 2,103,717 | 29.7% | 7,093,341 |
| WESTERN | 213,685 | 2.0% | 42,781 | 0.4% | 4,086,604 | 38.4% | 10,648,404 |
| WINNIPEG | 951,754 | 0.4% | 1,099,568 | 0.4% | 122,793,458 | 46.3% | 265,121,698 |
| WPG. TECHNICAL COLLEGE | 1,848,619 | 18.3% | 83,115 | 0.4% | 5,281,898 | 52.2% | 10,112,776 |
| PROVINCE | | | 5,475,666 | 0.4% | 630,902,581 | | |
| | 17,260,223 | 1.2% | | | | 43.4% | 1,452,779,085 |
| PINE FALLS | 770,723 | 60.4% | 14,817 | 1.2% | 1,085,188 | 85.1% | 1,274,992 |
| WHITESHELL | 26,732 | 1.1% | 4,927 | 0.2% | 1,902,973 | 78.1% | 2,438,018 |

OPERATING FUND - ACCUMULATED SURPLUS/(DEFICIT) FOR THE YEAR ENDED JUNE 30, 2004

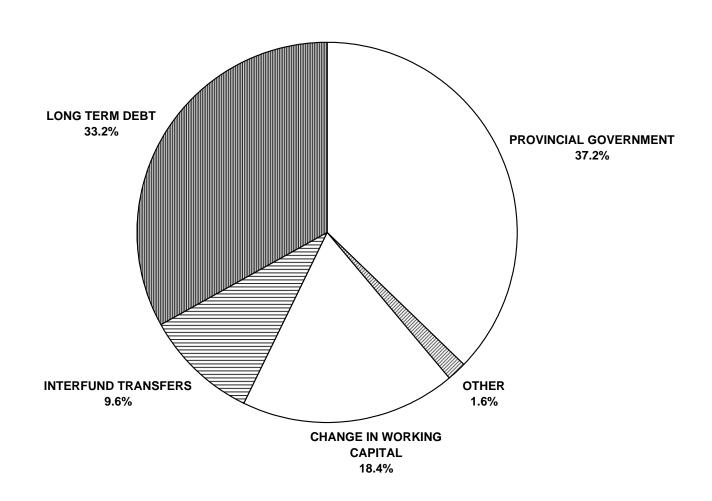
| | ACCUMULATED SURPLUS/ | % OF 2003/2004 OPERATING |
|------------------------|--------------------------------------|-----------------------------|
| DIVISION / DISTRICT | (DEFICIT) AT YEAR END ⁽¹⁾ | EXPENDITURES (2) |
| BEAUTIFUL PLAINS | 618,396 | 5.4% |
| BORDER LAND | 397,174 | 2.1% |
| BRANDON | 1,859,361 | 3.8% |
| D.S.F.M. | (872,624) | -2.1% |
| EVERGREEN | 814,574 | 6.2% |
| FLIN FLON | 909,237 | 8.5% |
| FORT LA BOSSE | 1,137,524 | 9.2% |
| FRONTIER | 3,004,247 | 3.9% |
| GARDEN VALLEY | 842,798 | 4.6% |
| HANOVER | 2,066,910 | 5.6% |
| INTERLAKE | 805,325 | 3.3% |
| KELSEY | 278,785 | 2.1% |
| LAKESHORE | 459,050 | 4.0% |
| LORD SELKIRK | 1,870,450 | 5.3% |
| LOUIS RIEL | 5,801,303 | 5.2% |
| MOUNTAIN VIEW | 920,354 | 3.4% |
| MYSTERY LAKE | 363,034 | 1.3% |
| PARK WEST | 2,059,752 | 12.3% |
| PEMBINA TRAILS | 4,769,858 | 4.5% |
| PINE CREEK | 1,099,459 | 11.2% |
| PORTAGE LA PRAIRIE | 775,008 | 3.1% |
| PRAIRIE ROSE | 1,966,063 | 10.5% |
| PRAIRIE SPIRIT | 1,986,186 | 9.0% |
| RED RIVER VALLEY | 1,561,899 | 9.0% |
| RIVER EAST TRANSCONA | 5,863,924 | 4.6% |
| ROLLING RIVER | 877,611 | 5.2% |
| SEINE RIVER | 3,591,859 | 13.9% |
| SEVEN OAKS | 2,674,817 | 4.0% |
| SOUTHWEST HORIZON | 1,332,800 | 8.6% |
| ST. JAMES-ASSINIBOIA | 4,635,544 | 7.0% |
| SUNRISE | 327,410 | 0.8% |
| SWAN VALLEY | 1,561,560 | 10.3% |
| TURTLE MOUNTAIN | 540,186 | 5.8% |
| TURTLE RIVER | 459,387 | 6.6% |
| WESTERN | 690,458 | 6.6% |
| WINNIPEG | 18,829,104 | 7.2% |
| WPG. TECHNICAL COLLEGE | N/A | N/A |
| PROVINCE | 76,878,782 | 5.4% |
| PINE FALLS | 61,175 | 4.6% |
| WHITESHELL | 82,578 | 3.4% |

⁽¹⁾ School divisions/districts may have set aside some or all of their surpluses for specific purposes. For further information, please refer to the school divisions' financial statements.

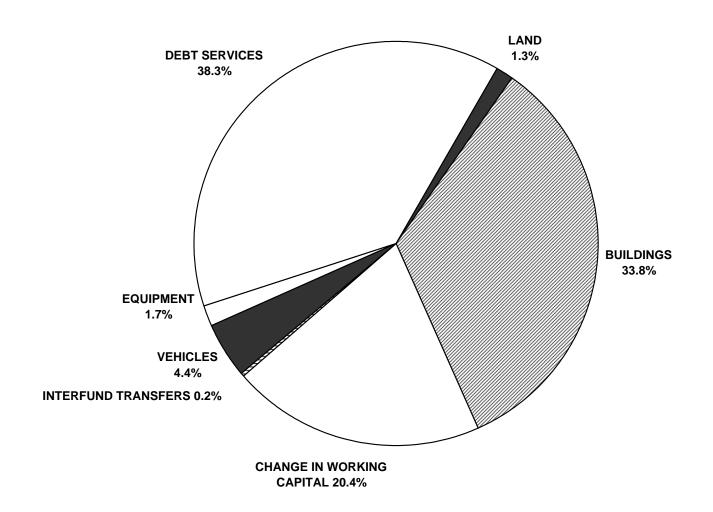
⁽²⁾ Operating expenditures include transfers to other school divisions, organizations and individuals but not net transfers to capital. These are the amounts reported as Total Expenses on page 3.

- 46 -

2003/04 CAPITAL FUND FINANCES ACQUIRED



2003/04 CAPITAL FUND FINANCES APPLIED



FINANCES ACQUIRED AND APPLIED CAPITAL FUND 2003/2004 ACTUAL

| | FINANCES ACQUIR | RED | | | | |
|------------------------|-----------------------|---------------|------------|-----------|------------|-------------------------|
| | | | | | CHANGE IN | |
| | PROVINCIAL | INTERFUND | LONG TERM | | WORKING | |
| DIVISION / DISTRICT | GOVERNMENT | TRANSFERS (1) | DEBT | OTHER | CAPITAL | TOTAL |
| BEAUTIFUL PLAINS | 1,075,046 | 381,263 | 1,446,300 | 1,300 | 78,131 | 2,982,040 |
| BORDER LAND | | · | | | | |
| BRANDON | 791,899 | 644,883 | 883,400 | 29,081 | 146,186 | 2,495,449 |
| D.S.F.M. | 2,679,050 | 311,181 | 2,110,300 | 22,644 | 1,072,765 | 6,195,940 |
| | 3,028,651 | 313,544 | 5,639,600 | 2,003 | 2,160,152 | 11,143,950 |
| EVERGREEN | 1,063,373 | 234,984 | 826,200 | 475.000 | 162,054 | 2,286,611 |
| FLIN FLON | 78,629 | 41,712 | | 175,000 | 69,748 | 365,089 |
| FORT LA BOSSE | 1,169,354 | 173,461 | 735,500 | 3,176 | 339,700 | 2,421,191 |
| FRONTIER | 1,250,167 | | 486,941 | (203,847) | 4,003,361 | 5,536,622 |
| GARDEN VALLEY | 1,555,460 | 159,434 | 423,700 | | 588,895 | 2,727,489 |
| HANOVER | 3,083,785 | 548,969 | 5,217,100 | 5,100 | 394,439 | 9,249,393 |
| INTERLAKE | 828,139 | 381,823 | 878,100 | 8,458 | 706,326 | 2,802,846 |
| KELSEY | 351,747 | 93,410 | 810,900 | 4 | 210,106 | 1,466,167 |
| LAKESHORE | 405,967 | 222,297 | 942,500 | 1,458 | 143,486 | 1,715,708 |
| LORD SELKIRK | 1,341,252 | 514,902 | 1,741,400 | 966,887 | 665,568 | 5,230,009 |
| LOUIS RIEL | 4,655,968 | 1,563,744 | 2,364,600 | 208,997 | 934,113 | 9,727,422 |
| MOUNTAIN VIEW | 1,191,878 | 376,297 | 1,696,500 | 12,471 | 123,965 | 3,401,111 |
| MYSTERY LAKE | 941,001 | 74,789 | 1,685,600 | | 84,127 | 2,785,517 |
| PARK WEST | 1,193,437 | 172,241 | 2,486,900 | 4,895 | 1,820,723 | 5,678,196 |
| PEMBINA TRAILS | 4,032,347 | 579,290 | 956,600 | 11,898 | 776,037 | 6,356,172 |
| PINE CREEK | 340,282 | 185,594 | 691,500 | 12,479 | 357,389 | 1,587,244 |
| PORTAGE LA PRAIRIE | 995,447 | 167,003 | 365,100 | 9,977 | 433,097 | 1,970,624 |
| PRAIRIE ROSE | 1,075,496 | 597,674 | 178,600 | | 159,672 | 2,011,442 |
| PRAIRIE SPIRIT | 1,394,193 | 378,317 | 135,700 | | 285,051 | 2,193,261 |
| RED RIVER VALLEY | 1,204,364 | 382,029 | 75,500 | 6,000 | 215,335 | 1,883,228 |
| RIVER EAST TRANSCONA | 4,813,336 | 1,684,926 | 2,538,200 | 18,371 | 3,445,938 | 12,500,771 |
| ROLLING RIVER | 1,096,609 | 120,692 | 319,400 | , | 485,667 | 2,022,368 |
| SEINE RIVER | 1,848,150 | 567,227 | 1,573,898 | 7,168 | 395,784 | 4,392,227 |
| SEVEN OAKS | 3,149,713 | 799,170 | 2,885,500 | 3,593 | 1,007,632 | 7,845,608 |
| SOUTHWEST HORIZON | 764,050 | 256,375 | 1,783,600 | 1,244 | 52,156 | 2,857,425 |
| ST. JAMES-ASSINIBOIA | 1,178,864 | 200,010 | 1,405,300 | 518,926 | 1,596,690 | 4,699,780 |
| SUNRISE | 2,111,302 | 1,424,954 | 3,186,100 | 220,107 | 1,451,051 | 8,393,514 |
| SWAN VALLEY | 319,133 | 640,375 | 1,032,500 | 53,048 | 46,533 | 2,091,589 |
| TURTLE MOUNTAIN | 460,583 | 167,875 | 1,272,100 | 6,448 | 112,600 | 2,019,606 |
| TURTLE RIVER | 337,469 | 177,402 | 1,212,100 | 5,033 | 416,058 | 935,962 |
| WESTERN | | 160,735 | | 5,033 | 878,019 | |
| WINNIPEG | 753,281 12,389,845 | 2,378,517 | 9,788,300 | 783,243 | 6,694,442 | 1,792,035 32,034,347 |
| WPG. TECHNICAL COLLEGE | 729,361 | | 9,700,300 | 103,243 | | |
| | , | 62,569 | | _ | 68,840 | 860,770 |
| PROVINCE | 65,678,628 | 16,939,658 | 58,563,439 | 2,895,162 | 32,581,836 | 176,658,723 |
| PINE FALLS | | | | | | |
| WHITESHELL | | 316,861 | 250,000 | 829 | 79,534 | 647,224 |

⁽¹⁾ Includes transfers to bus reserves.

FINANCES ACQUIRED AND APPLIED CAPITAL FUND 2003/2004 ACTUAL

| | FINANCES APPLIED |) | | | |
|------------------------|------------------|-------------|------------|-----------|------------|
| | | CAPITAL EXF | PENDITURES | | |
| | | | | | DEBT |
| DIVISION / DISTRICT | LAND | BUILDINGS | EQUIPMENT | VEHICLES | SERVICES |
| BEAUTIFUL PLAINS | | 1,428,343 | | 258,398 | 1,072,303 |
| BORDER LAND | | 1,173,512 | 4,391 | 168,658 | 805,130 |
| BRANDON | | 1,581,073 | , | 302,613 | 2,719,649 |
| D.S.F.M. | 1,298,830 | 4,783,226 | 3,921 | 30=,010 | 3,210,941 |
| EVERGREEN | 1,200,000 | 450,225 | 13,762 | 714,856 | 1,107,768 |
| FLIN FLON | | 103,365 | 125,666 | , | 78,629 |
| FORT LA BOSSE | | 755,123 | 0,000 | | 1,168,118 |
| FRONTIER | 313 | 1,954,970 | 57,567 | 302,027 | 1,250,165 |
| GARDEN VALLEY | 010 | 771,984 | 53,754 | 201,022 | 1,555,444 |
| HANOVER | 142 | 4,775,213 | 193,833 | 498,402 | 3,059,672 |
| INTERLAKE | 15,000 | 911,553 | 155,055 | 543,638 | 828,139 |
| KELSEY | 10,000 | 805,827 | | 91,830 | 351,584 |
| LAKESHORE | | 985,022 | | 177,437 | 405,805 |
| LORD SELKIRK | | 3,168,038 | 69,992 | 177,437 | 1,340,870 |
| LOUIS RIEL | | 2,717,001 | 222,692 | 175,506 | 4,645,023 |
| MOUNTAIN VIEW | 39,345 | 798,113 | 44,089 | 385,336 | 1,198,045 |
| MYSTERY LAKE | 39,343 | 790,978 | 44,009 | 303,330 | 1,010,660 |
| PARK WEST | | | | 91,479 | |
| PEMBINA TRAILS | | 1,931,377 | 9,788 | | 1,217,897 |
| PINE CREEK | | 1,315,203 | 9,700 | 210,777 | 4,031,981 |
| PORTAGE LA PRAIRIE | 200,000 | 475,580 | | 1,000 | 340,237 |
| PRAIRIE ROSE | 200,000 | 514,473 | | 85,723 | 985,498 |
| PRAIRIE SPIRIT | | 219,650 | | 266,656 | 1,395,629 |
| RED RIVER VALLEY | | 359,584 | CO 500 | 439,484 | 1,394,193 |
| RIVER EAST TRANSCONA | | 98,551 | 69,598 | 340,998 | 1,251,023 |
| ROLLING RIVER | | 2,959,319 | 344,227 | 475,239 | 5,407,619 |
| | | 329,987 | | 216,801 | 1,096,583 |
| SEINE RIVER | 044.004 | 1,189,300 | 405.004 | 659,537 | 2,109,529 |
| SEVEN OAKS | 641,094 | 1,111,080 | 105,304 | 208,428 | 3,246,092 |
| SOUTHWEST HORIZON | | 355,042 | 1,037,383 | 291,083 | 764,033 |
| ST. JAMES-ASSINIBOIA | | 1,782,215 | | | 1,110,941 |
| SUNRISE | | 2,368,838 | | | 2,354,205 |
| SWAN VALLEY | | 1,057,857 | 89,857 | 308,981 | 319,133 |
| TURTLE MOUNTAIN | | 1,207,038 | | 167,875 | 459,530 |
| TURTLE RIVER | | 118,724 | | 177,402 | 337,469 |
| WESTERN | 20,000 | 801,218 | | | 890,039 |
| WINNIPEG | 96,853 | 13,497,059 | 639,684 | 98,914 | 12,339,230 |
| WPG. TECHNICAL COLLEGE | | 68,840 | | | 791,930 |
| PROVINCE | 2,311,577 | 59,714,501 | 3,085,508 | 7,860,100 | 67,650,736 |
| PINE FALLS | | | | | |
| WHITESHELL | | 319,654 | | | 79,644 |

FINANCES ACQUIRED AND APPLIED CAPITAL FUND 2003/2004 ACTUAL

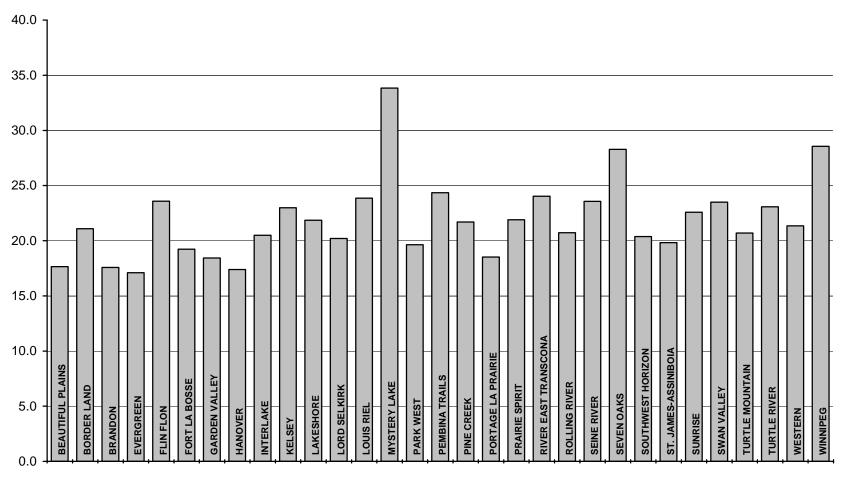
| | FINANCES APPLIED (CONT'D) | | | | | |
|------------------------|---------------------------|------------|-------------|--|--|--|
| | | CHANGE | | | | |
| | INTERFUND | IN WORKING | | | | |
| DIVISION / DISTRICT | TRANSFERS | CAPITAL | TOTAL | | | |
| BEAUTIFUL PLAINS | | 222,996 | 2,982,040 | | | |
| BORDER LAND | | 343,758 | 2,495,449 | | | |
| BRANDON | 14,000 | 1,578,605 | 6,195,940 | | | |
| D.S.F.M. | , | 1,847,032 | 11,143,950 | | | |
| EVERGREEN | | | 2,286,611 | | | |
| FLIN FLON | | 57,429 | 365,089 | | | |
| FORT LA BOSSE | 5,376 | 492,574 | 2,421,191 | | | |
| FRONTIER | , | 1,971,580 | 5,536,622 | | | |
| GARDEN VALLEY | | 145,285 | 2,727,489 | | | |
| HANOVER | 5,100 | 717,031 | 9,249,393 | | | |
| INTERLAKE | 59,483 | 445,033 | 2,802,846 | | | |
| KELSEY | , | 216,926 | 1,466,167 | | | |
| LAKESHORE | | 147,444 | 1,715,708 | | | |
| LORD SELKIRK | | 651,109 | 5,230,009 | | | |
| LOUIS RIEL | | 1,967,200 | 9,727,422 | | | |
| MOUNTAIN VIEW | | 936,183 | 3,401,111 | | | |
| MYSTERY LAKE | | 983,879 | 2,785,517 | | | |
| PARK WEST | 4,895 | 2,432,548 | 5,678,196 | | | |
| PEMBINA TRAILS | , | 788,423 | 6,356,172 | | | |
| PINE CREEK | 69,234 | 701,193 | 1,587,244 | | | |
| PORTAGE LA PRAIRIE | | 184,930 | 1,970,624 | | | |
| PRAIRIE ROSE | 21,240 | 108,267 | 2,011,442 | | | |
| PRAIRIE SPIRIT | , | , | 2,193,261 | | | |
| RED RIVER VALLEY | 34,719 | 88,339 | 1,883,228 | | | |
| RIVER EAST TRANSCONA | , . | 3,314,367 | 12,500,771 | | | |
| ROLLING RIVER | | 378,997 | 2,022,368 | | | |
| SEINE RIVER | | 433,861 | 4,392,227 | | | |
| SEVEN OAKS | 61,571 | 2,472,039 | 7,845,608 | | | |
| SOUTHWEST HORIZON | - 1,-1 | 409,884 | 2,857,425 | | | |
| ST. JAMES-ASSINIBOIA | | 1,806,624 | 4,699,780 | | | |
| SUNRISE | | 3,670,471 | 8,393,514 | | | |
| SWAN VALLEY | | 315,761 | 2,091,589 | | | |
| TURTLE MOUNTAIN | | 185,163 | 2,019,606 | | | |
| TURTLE RIVER | | 302,367 | 935,962 | | | |
| WESTERN | | 80,778 | 1,792,035 | | | |
| WINNIPEG | | 5,362,607 | 32,034,347 | | | |
| WPG. TECHNICAL COLLEGE | | 0,002,007 | 860,770 | | | |
| PROVINCE | 275,618 | 35,760,683 | 176,658,723 | | | |
| PINE FALLS | | | | | | |
| WHITESHELL | | 247,926 | 647,224 | | | |

PORTIONED ASSESSMENT AND EDUCATION SUPPORT LEVY FOR THE 2003 TAXATION YEAR

| | PORTI | ONED ASSESSMI | ENT | EDUCATI | ON SUPPORT LE | EVY ⁽¹⁾ |
|-------------------------|----------------|---------------|----------------|-------------|---------------|--------------------|
| | URBAN | | | URBAN | | |
| | AND FARM | | | AND FARM | | |
| DIVISION / DISTRICT | RESIDENTIAL | OTHER | TOTAL | RESIDENTIAL | OTHER | TOTAL |
| BEAUTIFUL PLAINS | 91,578,680 | 74,113,000 | 165,691,680 | 483,535 | 1,222,865 | 1,706,400 |
| BORDER LAND | 125,384,720 | 75,709,880 | 201,094,600 | 662,031 | 1,249,213 | 1,911,244 |
| BRANDON | 623,267,070 | 392,423,670 | 1,015,690,740 | 3,290,850 | 6,474,991 | 9,765,841 |
| D.S.F.M. | | | | | | |
| EVERGREEN | 237,010,630 | 64,900,990 | 301,911,620 | 1,251,416 | 1,070,866 | 2,322,282 |
| FLIN FLON | 50,809,760 | 19,724,600 | 70,534,360 | 268,276 | 325,456 | 593,731 |
| FORT LA BOSSE | 70,724,310 | 106,769,710 | 177,494,020 | 373,424 | 1,761,700 | 2,135,125 |
| FRONTIER | 66,598,230 | 45,781,790 | 112,380,020 | 351,639 | 755,400 | 1,107,038 |
| GARDEN VALLEY | 163,528,810 | 79,013,650 | 242,542,460 | 863,432 | 1,303,725 | 2,167,157 |
| HANOVER | 338,818,440 | 140,298,670 | 479,117,110 | 1,788,961 | 2,314,928 | 4,103,889 |
| INTERLAKE | 244,097,380 | 92,315,910 | 336,413,290 | 1,288,834 | 1,523,213 | 2,812,047 |
| KELSEY | 76,709,310 | 58,486,180 | 135,195,490 | 405,025 | 965,022 | 1,370,047 |
| LAKESHORE | 64,353,160 | 18,872,880 | 83,226,040 | 339,785 | 311,403 | 651,187 |
| LORD SELKIRK | 523,353,880 | 104,154,920 | 627,508,800 | 2,763,308 | 1,718,556 | 4,481,865 |
| LOUIS RIEL | 1,607,373,423 | 503,043,779 | 2,110,417,202 | 8,486,932 | 8,300,222 | 16,787,154 |
| MOUNTAIN VIEW | 199,967,360 | 69,765,620 | 269,732,980 | 1,055,828 | 1,151,133 | 2,206,960 |
| MYSTERY LAKE | 129,772,620 | 56,025,730 | 185,798,350 | 685,199 | 924,425 | 1,609,624 |
| PARK WEST | 93,113,120 | 97,803,660 | 190,916,780 | 491,637 | 1,613,760 | 2,105,398 |
| PEMBINA TRAILS | 1,668,442,544 | 540,372,893 | 2,208,815,437 | 8,809,377 | 8,916,153 | 17,725,529 |
| PINE CREEK | 50,168,770 | 45,763,390 | 95,932,160 | 264,891 | 755,096 | 1,019,987 |
| PORTAGE LA PRAIRIE | 217,763,190 | 153,176,520 | 370,939,710 | 1,149,790 | 2,527,413 | 3,677,202 |
| PRAIRIE ROSE | 163,234,130 | 64,193,970 | 227,428,100 | 861,876 | 1,059,201 | 1,921,077 |
| PRAIRIE SPIRIT | 108,299,190 | 68,299,810 | 176,599,000 | 571,820 | 1,126,947 | 1,698,767 |
| RED RIVER VALLEY | 147,841,690 | 101,462,430 | 249,304,120 | 780,604 | 1,674,130 | 2,454,734 |
| RIVER EAST TRANSCONA | 1,558,518,023 | 450,760,247 | 2,009,278,270 | 8,228,975 | 7,437,544 | 15,666,519 |
| ROLLING RIVER | 133,487,630 | 83,955,900 | 217,443,530 | 704,815 | 1,385,272 | 2,090,087 |
| SEINE RIVER | 336,483,330 | 77,436,310 | 413,919,640 | 1,776,632 | 1,277,699 | 3,054,331 |
| SEVEN OAKS | 750,748,360 | 148,757,430 | 899,505,790 | 3,963,951 | 2,454,498 | 6,418,449 |
| SOUTHWEST HORIZON | 88,135,790 | 76,893,330 | 165,029,120 | 465,357 | 1,268,740 | 1,734,097 |
| ST. JAMES-ASSINIBOIA | 903,257,030 | 655,097,830 | 1,558,354,860 | 4,769,197 | 10,809,114 | 15,578,311 |
| SUNRISE | 486,308,800 | 143,454,060 | 629,762,860 | 2,567,710 | 2,366,992 | 4,934,702 |
| SWAN VALLEY | 96,993,950 | 48,122,020 | 145,115,970 | 512,128 | 794,013 | 1,306,141 |
| TURTLE MOUNTAIN | 69,973,130 | 33,141,190 | 103,114,320 | 369,458 | 546,830 | 916,288 |
| TURTLE RIVER | 39,412,930 | 9,518,310 | 48,931,240 | 208,100 | 157,052 | 365,152 |
| WESTERN | 105,124,380 | 41,988,980 | 147,113,360 | 555,057 | 692,818 | 1,247,875 |
| WINNIPEG | 1,966,033,730 | 1,987,870,700 | 3,953,904,430 | 10,380,658 | 32,799,867 | 43,180,525 |
| WPG. TECHNICAL COLLEGE | | | | | | |
| DIVISION/DISTRICT TOTAL | 13,596,687,500 | 6,729,469,959 | 20,326,157,458 | 71,790,510 | 111,036,254 | 182,826,764 |
| L.G.D. OF PINAWA | 17,748,100 | 1,351,260 | 19,099,360 | | | |
| NOT IN ANY DIVISION | 6,970,900 | 26,511,120 | 33,482,020 | 36,806 | 437,433 | 474,240 |
| PROVINCE | 13,621,406,500 | 6,757,332,339 | 20,378,738,838 | 71,827,316 | 111,473,688 | 183,301,004 |

⁽¹⁾ Education Support Levy mill rates are 5.28 mills for urban and farm residential property and 16.50 mills for other property.

2003 SPECIAL LEVY MILL RATES



SCHOOL DIVISIONS

TOTAL PORTIONED ASSESSMENT, SPECIAL LEVY AND MILL RATES FOR THE 2003 TAXATION YEAR

| PORTIONED ASSESSMENT | | | | | | |
|-------------------------|----------------|---------------|---------------|----------------|-------------|---------------|
| | URBAN | FARM | | | | SPECIAL |
| | AND FARM | LAND AND | | | SPECIAL | LEVY |
| DIVISION / DISTRICT | RESIDENTIAL | BUILDINGS | OTHER | TOTAL | LEVY | MILL RATE (1) |
| BEAUTIFUL PLAINS | 91,578,680 | 78,273,550 | 74,113,000 | 243,965,230 | 4,305,272 | 17.6 |
| BORDER LAND | 125,384,720 | 110,058,040 | 75,709,880 | 311,152,640 | 6,562,776 | 21.1 |
| BRANDON | 623,267,070 | 27,703,820 | 392,423,670 | 1,043,394,560 | 18,339,600 | 17.6 |
| D.S.F.M. | | | | | | |
| EVERGREEN | 237,010,630 | 37,500,270 | 64,900,990 | 339,411,890 | 5,803,557 | 17.1 |
| FLIN FLON | 50,809,760 | | 19,724,600 | 70,534,360 | 3,080,475 | 23.6 |
| FORT LA BOSSE | 70,724,310 | 75,241,430 | 106,769,710 | 252,735,450 | 4,859,741 | 19.2 |
| FRONTIER | 66,598,230 | 11,736,910 | 45,781,790 | 124,116,930 | 2,952,799 | (2) |
| GARDEN VALLEY | 163,528,810 | 64,744,270 | 79,013,650 | 307,286,730 | 5,666,000 | 18.4 |
| HANOVER | 338,818,440 | 91,389,680 | 140,298,670 | 570,506,790 | 9,917,103 | 17.4 |
| INTERLAKE | 244,097,380 | 83,845,470 | 92,315,910 | 420,258,760 | 8,615,000 | 20.5 |
| KELSEY | 76,709,310 | 6,519,190 | 58,486,180 | 141,714,680 | 3,257,427 | 23.0 |
| LAKESHORE | 64,353,160 | 46,724,820 | 18,872,880 | 129,950,860 | 2,840,917 | 21.9 |
| LORD SELKIRK | 523,353,880 | 31,022,270 | 104,154,920 | 658,531,070 | 13,309,051 | 20.2 |
| LOUIS RIEL | 1,607,373,423 | 6,187,527 | 503,043,779 | 2,116,604,729 | 50,508,020 | 23.9 |
| MOUNTAIN VIEW | 199,967,360 | 114,368,210 | 69,765,620 | 384,101,190 | 8,561,909 | (2) |
| MYSTERY LAKE | 129,772,620 | | 56,025,730 | 185,798,350 | 6,287,110 | 33.8 |
| PARK WEST | 93,113,120 | 129,488,120 | 97,803,660 | 320,404,900 | 6,292,034 | 19.6 |
| PEMBINA TRAILS | 1,668,442,544 | 5,555,170 | 540,372,893 | 2,214,370,607 | 53,915,276 | 24.3 |
| PINE CREEK | 50,168,770 | 69,499,430 | 45,763,390 | 165,431,590 | 3,589,867 | 21.7 |
| PORTAGE LA PRAIRIE | 217,763,190 | 99,808,370 | 153,176,520 | 470,748,080 | 8,718,259 | 18.5 |
| PRAIRIE ROSE | 163,234,130 | 174,277,970 | 64,193,970 | 401,706,070 | 7,708,215 | (2) |
| PRAIRIE SPIRIT | 108,299,190 | 203,839,110 | 68,299,810 | 380,438,110 | 8,332,877 | 21.9 |
| RED RIVER VALLEY | 147,841,690 | 145,199,220 | 101,462,430 | 394,503,340 | 8,370,287 | (2) |
| RIVER EAST TRANSCONA | 1,558,518,023 | 6,161,571 | 450,760,247 | 2,015,439,841 | 48,434,908 | 24.0 |
| ROLLING RIVER | 133,487,630 | 78,479,610 | 83,955,900 | 295,923,140 | 6,132,705 | 20.7 |
| SEINE RIVER | 336,483,330 | 52,151,060 | 77,436,310 | 466,070,700 | 10,984,996 | 23.6 |
| SEVEN OAKS | 750,748,360 | 5,018,730 | 148,757,430 | 904,524,520 | 25,576,531 | 28.3 |
| SOUTHWEST HORIZON | 88,135,790 | 149,754,720 | 76,893,330 | 314,783,840 | 6,413,633 | 20.4 |
| ST. JAMES-ASSINIBOIA | 903,257,030 | 5,701,420 | 655,097,830 | 1,564,056,280 | 31,019,277 | 19.8 |
| SUNRISE | 486,308,800 | 90,194,210 | 143,454,060 | 719,957,070 | 16,261,452 | 22.6 |
| SWAN VALLEY | 96,993,950 | 57,662,700 | 48,122,020 | 202,778,670 | 4,765,704 | 23.5 |
| TURTLE MOUNTAIN | 69,973,130 | 75,727,970 | 33,141,190 | 178,842,290 | 3,702,314 | 20.7 |
| TURTLE RIVER | 39,412,930 | 41,888,880 | 9,518,310 | 90,820,120 | 2,095,642 | 23.1 |
| WESTERN | 105,124,380 | 23,049,020 | 41,988,980 | 170,162,380 | 3,633,747 | 21.4 |
| WINNIPEG | 1,966,033,730 | 978,860 | 1,987,870,700 | 3,954,883,290 | 112,948,434 | 28.6 |
| WPG. TECHNICAL COLLEGE | | | | | | |
| DIVISION/DISTRICT TOTAL | 13,596,687,500 | 2,199,751,598 | 6,729,469,959 | 22,525,909,056 | 523,762,915 | 23.3 |
| L.G.D. OF PINAWA | 17,748,100 | 191,910 | 1,351,260 | 19,291,270 | | |
| NOT IN ANY DIVISION | 6,970,900 | 7,695,310 | 26,511,120 | 41,177,330 | | |
| PROVINCE | 13,621,406,500 | 2,207,638,818 | 6,757,332,339 | 22,586,377,656 | | |

⁽¹⁾ Mill rates for Flin Flon and Mystery Lake are adjusted for mining revenue.

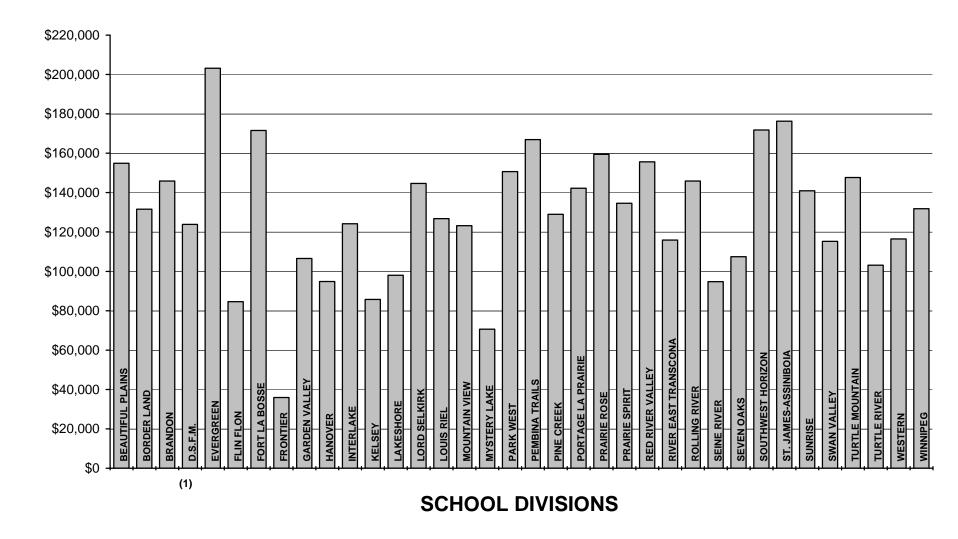
⁽²⁾ Under provisions in the Public Schools Act, these divisions will not harmonize mill rates for a period of time. For the differential mill rate applied to the previous divisions that comprise these new divisions, see page 54.

TOTAL PORTIONED ASSESSMENT, SPECIAL LEVY AND DIFFERENTIAL MILL RATES FOR THE 2003 TAXATION YEAR

| | | PORTIONED A | | | | |
|-------------------------------|-------------|-------------|-------------|-------------|-----------|-----------|
| | URBAN | FARM | | | | SPECIAL |
| DIVISION / DISTRICT: | AND FARM | LAND AND | | | SPECIAL | LEVY |
| - OLD DIVISION / DISTRICT (1) | RESIDENTIAL | BUILDINGS | OTHER | TOTAL | LEVY | MILL RATE |
| FRONTIER; | 1 1 | | | | | |
| - CHURCHILL | 7,038,400 | 2,150 | 13,361,280 | 20,401,830 | 459,041 | 22.5 |
| - DUCK MOUNTAIN (partial) | 7,994,580 | 5,939,440 | 404,920 | 14,338,940 | 328,362 | 22.9 |
| - FRONTIER | 34,935,890 | 5,791,290 | 22,566,130 | 63,293,310 | 1,373,465 | 21.7 |
| - SNOW LAKE | 9,135,900 | 1,170 | 2,378,170 | 11,515,240 | 295,942 | 25.7 |
| - LYNN LAKE | 1,222,590 | | 1,248,280 | 2,470,870 | 88,457 | 35.8 |
| - LEAF RAPIDS | 6,270,870 | 2,860 | 5,823,010 | 12,096,740 | 407,532 | 33.7 |
| TOTAL FRONTIER | 66,598,230 | 11,736,910 | 45,781,790 | 124,116,930 | 2,952,799 | |
| 1 | I I | Ī | Ī | ī | | ī |
| MOUNTAIN VIEW: | | | | | | |
| - DAUPHIN - OCHRE | 125,527,830 | 34,488,050 | 46,597,380 | 206,613,260 | 4,655,141 | 22.5 |
| - DUCK MOUNTAIN (partial) | 13,034,770 | 16,780,310 | 2,288,800 | 32,103,880 | 753,157 | 23.5 |
| - INTERMOUNTAIN | 61,404,760 | 63,099,850 | 20,879,440 | 145,384,050 | 3,153,611 | 21.7 |
| TOTAL MOUNTAIN VIEW | 199,967,360 | 114,368,210 | 69,765,620 | 384,101,190 | 8,561,909 | ļ |
| PRAIRIE ROSE: | | | | | | |
| - MIDLAND | 86,580,060 | 120,071,650 | 30,529,590 | 237,181,300 | 4,132,105 | 17.4 |
| - WHITE HORSE PLAIN | 76,654,070 | 54,206,320 | 33,664,380 | 164,524,770 | 3,576,110 | 21.7 |
| TOTAL PRAIRIE ROSE | 163,234,130 | 174,277,970 | 64,193,970 | 401,706,070 | 7,708,215 | |
| RED RIVER VALLEY: | | | ļ | j | | |
| - MORRIS-MACDONALD | 98,297,280 | 98,025,380 | 73,575,660 | 269,898,320 | 5,825,405 | 21.6 |
| - RED RIVER (partial) | 49,544,410 | 47,173,840 | 27,886,770 | 124,605,020 | 2,544,882 | 20.4 |
| TOTAL RED RIVER VALLEY | 147,841,690 | 145,199,220 | 101,462,430 | 394,503,340 | 8,370,287 | |

⁽¹⁾ In the school division amalgamations, the former division of Duck Mountain was split between the new divisions of Frontier and Mountain View and the former division of Red River between Red River Valley and Border Land.

2003 ASSESSMENT PER RESIDENT PUPIL



(1) D.S.F.M. assessment per resident pupil is derived on a pro rata basis according to enrolment within D.S.F.M. boundaries.

LOCAL TAXATION AND ASSESSMENT PER RESIDENT PUPIL FOR THE 2003 TAXATION YEAR

| | EDUCATION | | | ASSESSMENT |
|------------------------|-------------|--------------|-------------|--------------------|
| | SUPPORT | | | PER |
| DIVISION / DISTRICT | LEVY | SPECIAL LEVY | TOTAL | RESIDENT PUPIL (1) |
| | | | | |
| BEAUTIFUL PLAINS | 1,706,400 | 4,305,272 | 6,011,672 | 154,722 |
| BORDER LAND | 1,911,244 | 6,562,776 | 8,474,020 | 131,521 |
| BRANDON | 9,765,841 | 18,339,600 | 28,105,441 | 145,886 |
| D.S.F.M. | | | | 123,860 |
| EVERGREEN | 2,322,282 | 5,803,557 | 8,125,839 | 203,180 |
| FLIN FLON | 593,731 | 3,080,475 | 3,674,206 | 85,990 |
| FORT LA BOSSE | 2,135,125 | 4,859,741 | 6,994,866 | 171,544 |
| FRONTIER | 1,107,038 | 2,952,799 | 4,059,837 | 35,415 |
| GARDEN VALLEY | 2,167,157 | 5,666,000 | 7,833,157 | 106,578 |
| HANOVER | 4,103,889 | 9,917,103 | 14,020,992 | 94,796 |
| INTERLAKE | 2,812,047 | 8,615,000 | 11,427,047 | 124,230 |
| KELSEY | 1,370,047 | 3,257,427 | 4,627,474 | 87,565 |
| LAKESHORE | 651,187 | 2,840,917 | 3,492,104 | 97,987 |
| LORD SELKIRK | 4,481,865 | 13,309,051 | 17,790,916 | 144,885 |
| LOUIS RIEL | 16,787,154 | 50,508,020 | 67,295,174 | 126,905 |
| MOUNTAIN VIEW | 2,206,960 | 8,561,909 | 10,768,869 | 123,204 |
| MYSTERY LAKE | 1,609,624 | 6,287,110 | 7,896,734 | 70,736 |
| PARK WEST | 2,105,398 | 6,292,034 | 8,397,432 | 150,715 |
| PEMBINA TRAILS | 17,725,529 | 53,915,276 | 71,640,805 | 166,899 |
| PINE CREEK | 1,019,987 | 3,589,867 | 4,609,854 | 129,012 |
| PORTAGE LA PRAIRIE | 3,677,202 | 8,718,259 | 12,395,461 | 142,336 |
| PRAIRIE ROSE | 1,921,077 | 7,708,215 | 9,629,292 | 159,730 |
| PRAIRIE SPIRIT | 1,698,767 | 8,332,877 | 10,031,644 | 134,616 |
| RED RIVER VALLEY | 2,454,734 | 8,370,287 | 10,825,021 | 155,273 |
| RIVER EAST TRANSCONA | 15,666,519 | 48,434,908 | 64,101,427 | 115,958 |
| ROLLING RIVER | 2,090,087 | 6,132,705 | 8,222,792 | 145,832 |
| SEINE RIVER | 3,054,331 | 10,984,996 | 14,039,327 | 94,836 |
| SEVEN OAKS | 6,418,449 | 25,576,531 | 31,994,980 | 107,188 |
| SOUTHWEST HORIZON | 1,734,097 | 6,413,633 | 8,147,730 | 171,816 |
| ST. JAMES-ASSINIBOIA | 15,578,311 | 31,019,277 | 46,597,588 | 176,033 |
| SUNRISE | 4,934,702 | 16,261,452 | 21,196,154 | 140,597 |
| SWAN VALLEY | 1,306,141 | 4,765,704 | 6,071,845 | 115,261 |
| TURTLE MOUNTAIN | 916,288 | 3,702,314 | 4,618,602 | 147,718 |
| TURTLE RIVER | 365,152 | 2,095,642 | 2,460,794 | 103,134 |
| WESTERN | 1,247,875 | 3,633,747 | 4,881,622 | 116,390 |
| WINNIPEG | 43,180,525 | 112,948,434 | 156,128,959 | · |
| WPG. TECHNICAL COLLEGE | 43,100,323 | 112,540,434 | 150,120,959 | 132,276 |
| | | | | |
| PROVINCE | 182,826,764 | 523,762,915 | 706,589,679 | 130,305 |

⁽¹⁾ Assessment per resident pupil is based on total portioned assessment adjusted for allocations to the D.S.F.M. and corresponds to data provided in the calculation of support to school divisions. Assessment per resident pupil for Flin Flon, Frontier and Mystery Lake reflects non-assessed mining properties. D.S.F.M. assessment per resident pupil is derived on a pro rata basis according to enrolment within D.S.F.M. boundaries.

PAGE 1 OF 5

| | | EDUCATIO | N, CITIZENSHIP AND | YOUTH | |
|------------------------|---------------------------|------------------------------------|-------------------------|---------------------------|---------------------|
| | | FUNDING | OF SCHOOLS PRO | GRAM | |
| | | | BASE SUPPORT | | |
| DIVISION / DISTRICT | INSTRUCTIONAL SUPPORT (1) | SPARSITY SUPPORT ⁽²⁾ | CURRICULAR MATERIALS | INFORMATION TECHNOLOGY | LIBRARY SERVICES |
| BEAUTIFUL PLAINS | 2,889,023 | 183,828 | 72,285 | 64,740 | 145,665 |
| BORDER LAND | 4,136,685 | 454,452 | 115,750 | 92,600 | 208,350 |
| BRANDON | 12,812,195 | 100,073 | 358,885 | 287,108 | 645,993 |
| D.S.F.M. | 7,625,877 | 761,165 | 213,610 | 170,888 | 384,498 |
| EVERGREEN | 2,942,394 | 233,085 | 82,420 | 65,936 | 148,356 |
| FLIN FLON | 2,231,429 | , | 62,505 | 50,004 | 112,509 |
| FORT LA BOSSE | 2,651,439 | 317,008 | 74,270 | 59,416 | 133,686 |
| FRONTIER | 5,819,100 | 1,329,007 | 163,000 | 130,400 | 293,400 |
| GARDEN VALLEY | 5,225,052 | 267,951 | 146,360 | 117,088 | 263,448 |
| HANOVER | 10,922,818 | 234,958 | 305,730 | 244,584 | 496,015 |
| INTERLAKE | 5,906,744 | 471,919 | 165,455 | 132,364 | 297,819 |
| KELSEY | 2,951,855 | , | 82,685 | 66,148 | 148,833 |
| LAKESHORE | 2,447,414 | 443,609 | 68,555 | 54,844 | 123,399 |
| LORD SELKIRK | 8,160,842 | 383,521 | 228,595 | 182,876 | 411,471 |
| LOUIS RIEL | 26,655,405 | | 697,875 | 597,320 | 1,343,970 |
| MOUNTAIN VIEW | 5,717,534 | 582,093 | 160,155 | 128,124 | 288,279 |
| MYSTERY LAKE | 5,830,703 | 002,000 | 163,325 | 130,660 | 293,985 |
| PARK WEST | 3,552,507 | 582,746 | 99,510 | 79,608 | 179,118 |
| PEMBINA TRAILS | 24,331,514 | 002,1 10 | 681,555 | 545,244 | 1,226,799 |
| PINE CREEK | 2,289,263 | 332,025 | 59,883 | 51,300 | 115,425 |
| PORTAGE LA PRAIRIE | 5,888,537 | 221,323 | 156,560 | 131,956 | 296,901 |
| PRAIRIE ROSE | 4,187,967 | 678,458 | 117,310 | 93,848 | 211,158 |
| PRAIRIE SPIRIT | 4,450,362 | 909,348 | 124,660 | 99,728 | 224,388 |
| RED RIVER VALLEY | 3,925,394 | 584,036 | 109,955 | 87,964 | 197,919 |
| RIVER EAST TRANSCONA | 31,613,421 | 001,000 | 870,198 | 708,424 | 1,593,954 |
| ROLLING RIVER | 3,611,948 | 412,605 | 101,175 | 80,940 | 182,115 |
| SEINE RIVER | 6,034,014 | 531,788 | 168,981 | 135,216 | 304,236 |
| SEVEN OAKS | 15,177,320 | 001,100 | 425,135 | 340,108 | 765,243 |
| SOUTHWEST HORIZON | 3,235,670 | 549,611 | 90,635 | 72,508 | 163,143 |
| ST. JAMES-ASSINIBOIA | 16,252,604 | 010,011 | 455,255 | 364,204 | 819,459 |
| SUNRISE | 8,681,526 | 476,891 | 243,180 | 194,544 | 437,724 |
| SWAN VALLEY | 3,220,140 | 341,241 | 90,200 | 72,160 | 162,360 |
| TURTLE MOUNTAIN | 2,172,345 | 171,134 | 60,850 | 48,680 | 109,530 |
| TURTLE RIVER | 1,449,063 | 324,668 | 40,590 | 32,472 | 73,062 |
| WESTERN | 2,584,680 | 28,540 | 72,400 | 57,920 | 130,320 |
| WINNIPEG | 54,314,159 | 20,010 | 1,495,874 | 1,217,124 | 2,738,529 |
| WPG. TECHNICAL COLLEGE | 04,014,100 | | 1,400,014 | 1,217,127 | 2,7 00,020 |
| PROVINCE | 311,898,943 | 11,907,083 | 8,625,366 | 6,989,048 | 15,671,059 |
| PINE FALLS | 63,350 | , , . , . , . , | 3,750 | 3,000 | 6,750 |
| WHITESHELL | 169,400 | | 12,075 | 9,660 | 21,735 |
| VVIIIIESIIELL | 169,400 | | 12,075 | 9,660 | 21,735 |

⁽¹⁾ Based on a grant per eligible pupil at September 30, 2002.

⁽²⁾ Provided in recognition of the higher costs associated with sparsely populated rural and northern divisions.

EDUCATION, CITIZENSHIP AND YOUTH FUNDING OF SCHOOLS PROGRAM (CONT'D) BASE SUPPORT LEVEL I **TOTAL** SPECIAL **COUNSELLING PROFESSIONAL** BASE NEEDS (1) **DIVISION / DISTRICT** AND GUIDANCE **DEVELOPMENT OCCUPANCY SUPPORT BEAUTIFUL PLAINS** 428,903 88,724 55,029 840,675 4,768,872 **BORDER LAND** 121,606 74,300 613,475 1,171,500 6,988,718 **BRANDON** 1,902,091 386,195 244,042 2,814,900 19,551,482 D.S.F.M. 1,132,133 220,465 145,255 2,260,500 12,914,391 **EVERGREEN** 436,826 92,693 56,046 863,775 4,921,531 FLIN FLON 331.277 69.093 42.503 660,000 3,559,320 FORT LA BOSSE 393,631 80,311 50,504 911,625 4,671,890 **FRONTIER** 863,900 153,069 110,840 3,696,618 12,559,334 **GARDEN VALLEY** 775,708 151,880 99,525 990,000 8,037,012 **HANOVER** 1,620,323 311,403 166,281 2,062,500 16,364,612 **INTERLAKE** 876,912 179,916 112,509 1,673,925 9,817,563 **KELSEY** 438.231 85.542 56.226 825,000 4,654,520 **LAKESHORE** 363,342 75,325 46,617 666,802 4,289,907 LORD SELKIRK 247,099 155,445 1,732,500 12,713,903 1,211,554 LOUIS RIEL 3,957,245 805,798 507,722 6,105,000 40,670,335 MOUNTAIN VIEW 848,822 178,145 108,905 2,092,729 10,104,786 MYSTERY LAKE 865,623 172,733 111,061 1,072,500 8,640,590 PARK WEST 527.403 110.962 67.667 1,191,392 6.390.913 PEMBINA TRAILS 3,612,242 759,615 463,457 4,741,275 36,361,701 PINE CREEK 339,863 67,609 43,605 642,206 3,941,179 PORTAGE LA PRAIRIE 874,209 177,317 112,163 1,897,500 9,756,466 PRAIRIE ROSE 621,743 79,771 1,217,936 124,041 7,332,232 PRAIRIE SPIRIT 660,698 138,145 84,769 1,555,511 8,247,609 **RED RIVER VALLEY** 582.762 121,655 74,769 1,099,998 6,784,452 RIVER EAST TRANSCONA 4,693,309 980,810 602,160 6,765,000 47,827,276 **ROLLING RIVER** 112,996 68.799 6,261,156 536.228 1,154,350 SEINE RIVER 895,806 180,597 114,934 1,510,575 9,876,147 SEVEN OAKS 2,253,216 459,544 289,092 22,762,158 3,052,500 SOUTHWEST HORIZON 480,366 101,163 61,632 1,010,174 5,764,902 ST. JAMES-ASSINIBOIA 2,412,852 487,047 309,573 24,895,994 3,795,000 SUNRISE 1,288,854 259,784 165,362 1,980,000 13,727,865 **SWAN VALLEY** 478,060 100.491 61,336 990,000 5,515,988 **TURTLE MOUNTAIN** 322,505 68,306 41,378 577,500 3,572,228 **TURTLE RIVER** 27,601 215,127 41,025 482,482 2,686,090 **WESTERN** 383,720 78,064 49,232 577,500 3,962,376 WINNIPEG 8,063,447 1,585,478 1,034,555 14,025,000 84,474,166 WPG. TECHNICAL COLLEGE **PROVINCE** 495,369,664 46,302,406 9,374,646 5,894,665 78,706,448 PINE FALLS 19,875 103,539 4,264 2,550 WHITESHELL 63,998 14,104 8,211 299,183

⁽¹⁾ Support for Function 200 Exceptional expenditures less categorical support for special needs.

PAGE 3 OF 5

| | | EDUCATION, CITIZENSHIP AND YOUTH | | | | | | | | | |
|------------------------|---------------------|-------------------------------------|------------------------|--------------|-------------|--|--|--|--|--|--|
| | | FUNDING OF SCHOOLS PROGRAM (CONT'D) | | | | | | | | | |
| | CATEGORICAL SUPPORT | | | | | | | | | | |
| | | | | TECHNOLOGY | ABORIGINAL | | | | | | |
| | TRANSPORTATION | SPECIAL | STUDENTS | (VOCATIONAL) | ACADEMIC | | | | | | |
| DIVISION / DISTRICT | (1) | NEEDS (2) | AT RISK ⁽³⁾ | EDUCATION | ACHIEVEMENT | | | | | | |
| BEAUTIFUL PLAINS | 701,381 | 571,947 | 32,370 | 36,576 | 12,210 | | | | | | |
| BORDER LAND | 1,249,802 | 1,012,248 | 68,195 | 148,968 | 20,707 | | | | | | |
| BRANDON | 749,512 | 2,776,637 | 437,737 | 443,850 | 274,467 | | | | | | |
| D.S.F.M. | 2,106,969 | 1,123,825 | 152,277 | 22,193 | 99,840 | | | | | | |
| EVERGREEN | 805,938 | 676,288 | 37,095 | 54,670 | 48,078 | | | | | | |
| FLIN FLON | 33,053 | 447,990 | 31,626 | 48,840 | 45,599 | | | | | | |
| FORT LA BOSSE | 892,994 | 450,867 | 30,658 | 90,200 | 8,980 | | | | | | |
| FRONTIER | 1,407,251 | 1,420,493 | 588,429 | 95,425 | 466,737 | | | | | | |
| GARDEN VALLEY | 757,020 | 1,100,122 | 85,289 | 186,780 | 400,737 | | | | | | |
| HANOVER | 1,926,965 | | | | F7.062 | | | | | | |
| INTERLAKE | 1,291,267 | 1,679,322 1,257,308 | 128,972 | 416,983 | 57,963 | | | | | | |
| KELSEY | | , , | 66,182 | 126,720 | 46,074 | | | | | | |
| | 299,153 | 993,705 | 117,425 | 53,570 | 128,300 | | | | | | |
| LAKESHORE | 986,136 | 697,948 | 84,495 | 67,266 | 99,720 | | | | | | |
| LORD SELKIRK | 1,648,152 | 2,271,429 | 112,571 | 357,638 | 251,784 | | | | | | |
| LOUIS RIEL | 866,272 | 5,751,270 | 614,078 | 602,003 | 309,962 | | | | | | |
| MOUNTAIN VIEW | 1,517,973 | 1,149,375 | 122,862 | 278,438 | 132,779 | | | | | | |
| MYSTERY LAKE | 52,368 | 1,063,663 | 141,540 | 221,650 | 275,957 | | | | | | |
| PARK WEST | 1,419,044 | 543,182 | 39,804 | 63,415 | 92,426 | | | | | | |
| PEMBINA TRAILS | 600,800 | 4,943,412 | 315,496 | 193,490 | 108,418 | | | | | | |
| PINE CREEK | 784,536 | 570,305 | 27,300 | 34,155 | 43,560 | | | | | | |
| PORTAGE LA PRAIRIE | 707,434 | 1,275,522 | 284,879 | 146,355 | 208,122 | | | | | | |
| PRAIRIE ROSE | 1,121,367 | 791,020 | 56,344 | 128,095 | 83,874 | | | | | | |
| PRAIRIE SPIRIT | 1,544,606 | 987,665 | 55,820 | 64,158 | 14,988 | | | | | | |
| RED RIVER VALLEY | 1,249,291 | 788,747 | 43,982 | 92,813 | 61,029 | | | | | | |
| RIVER EAST TRANSCONA | 1,514,927 | 6,161,221 | 670,937 | 851,483 | 264,736 | | | | | | |
| ROLLING RIVER | 1,023,190 | 577,728 | 62,123 | 38,115 | 33,567 | | | | | | |
| SEINE RIVER | 1,237,874 | 1,981,000 | 67,608 | 117,975 | 159,059 | | | | | | |
| SEVEN OAKS | 761,835 | 3,305,337 | 361,454 | 293,096 | 206,976 | | | | | | |
| SOUTHWEST HORIZON | 1,084,953 | 523,007 | 37,584 | 32,230 | 8,914 | | | | | | |
| ST. JAMES-ASSINIBOIA | 545,893 | 3,789,269 | 301,390 | 494,863 | 167,272 | | | | | | |
| SUNRISE | 2,672,023 | 2,069,639 | 97,272 | 128,755 | 88,385 | | | | | | |
| SWAN VALLEY | 1,025,655 | 801,780 | 62,578 | 190,630 | 118,872 | | | | | | |
| TURTLE MOUNTAIN | 612,565 | 376,740 | 24,340 | 41,800 | 10,036 | | | | | | |
| TURTLE RIVER | 718,706 | 362,605 | 58,581 | 29,783 | 65,941 | | | | | | |
| WESTERN | 363,359 | 476,898 | 51,278 | 97,900 | 14,190 | | | | | | |
| WINNIPEG | 1,165,425 | 11,983,925 | 6,565,350 | 1,390,098 | 1,805,215 | | | | | | |
| WPG. TECHNICAL COLLEGE | 1,105,425 | 11,903,925 | 0,000,000 | 640,311 | 1,000,210 | | | | | | |
| | 27.445.000 | CC 752 420 | 40.005.004 | | F 004 707 | | | | | | |
| PROVINCE | 37,445,689 | 66,753,439 | 12,035,921 | 8,321,290 | 5,834,737 | | | | | | |
| PINE FALLS | 24,802 | 24,839 | 15,000 | | 4,402 | | | | | | |
| WHITESHELL | 1,208 | 144,428 | 15,000 | 4,373 | 4,160 | | | | | | |

⁽¹⁾ Includes vehicle support for school buses.

⁽²⁾ Includes support for coordinators, clinicians and level II and III pupils. Note: total special needs support is \$113,055,845.
(3) Support for expenditures related to At Risk students which may be recorded under Functions 100, 200 and 600.

| | EDUCATION, CITIZENSHIP AND YOUTH | | | | | | | |
|------------------------|----------------------------------|--------------|------------------|-----------------|-------------|--|--|--|
| | | FUNDING C | F SCHOOLS PROGR | AM (CONT'D) | | | | |
| | | | ATEGORICAL SUPPO | | | | | |
| | FRENCH | EARLY | EARLY | | TOTAL | | | |
| | LANGUAGE | BEHAVIOUR | LITERACY | OTHER | CATEGORICAL | | | |
| DIVISION / DISTRICT | PROGRAMS | INTERVENTION | INTERVENTION | CATEGORICAL (1) | SUPPORT | | | |
| BEAUTIFUL PLAINS | 3,415 | 16,907 | 42,525 | 131,644 | 1,548,975 | | | |
| BORDER LAND | 13,381 | 27,170 | 72,900 | 199,933 | 2,813,304 | | | |
| BRANDON | 128,424 | 78,265 | 266,160 | 339,005 | 5,494,057 | | | |
| D.S.F.M. | 1,209,935 | 8,417 | 140,130 | 632,509 | 5,496,095 | | | |
| EVERGREEN | 6,656 | 17,556 | 46,980 | 49,917 | 1,743,178 | | | |
| FLIN FLON | 24,991 | 13,079 | 31,995 | 777,276 | 1,454,449 | | | |
| FORT LA BOSSE | 1,851 | 15,906 | 40,905 | 200,094 | 1,732,455 | | | |
| FRONTIER | 2,583 | 43,325 | 247,858 | 3,072,238 | 7,344,339 | | | |
| GARDEN VALLEY | 3,513 | 33,858 | 94,770 | 456,573 | 2,717,925 | | | |
| HANOVER | 29,111 | 73,854 | 193,590 | 962,566 | 5,469,326 | | | |
| INTERLAKE | 18,392 | 36,322 | 84,240 | 336,198 | 3,262,703 | | | |
| KELSEY | 40,355 | 19,701 | 61,435 | 1,014,527 | 2,728,171 | | | |
| LAKESHORE | 5,118 | 14,531 | 29,565 | 101,991 | 2,086,770 | | | |
| LORD SELKIRK | 94,453 | 51,018 | 190,550 | 248,430 | 5,226,025 | | | |
| LOUIS RIEL | 983,899 | 165,796 | 457,850 | 595,665 | 10,346,795 | | | |
| MOUNTAIN VIEW | 41,542 | 32,993 | 96,075 | 294,299 | | | | |
| MYSTERY LAKE | 61,017 | 37,268 | · | | 3,666,336 | | | |
| PARK WEST | · | | 173,900 | 1,844,630 | 3,871,993 | | | |
| PEMBINA TRAILS | 6,936 | 21,142 | 49,005 | 143,646 | 2,378,600 | | | |
| PINE CREEK | 499,607 | 141,691 | 353,565 | 415,436 | 7,571,915 | | | |
| PORTAGE LA PRAIRIE | 3,815 | 14,762 | 36,450 | 127,235 | 1,642,118 | | | |
| PRAIRIE ROSE | 54,097 | 37,301 | 100,035 | 330,339 | 3,144,084 | | | |
| | 42,622 | 26,851 | 73,305 | 340,746 | 2,664,224 | | | |
| PRAIRIE SPIRIT | 43,393 | 26,895 | 70,065 | 461,695 | 3,269,285 | | | |
| RED RIVER VALLEY | 80,823 | 24,277 | 194,570 | 186,367 | 2,721,899 | | | |
| RIVER EAST TRANSCONA | 578,894 | 188,397 | 593,320 | 676,181 | 11,500,096 | | | |
| ROLLING RIVER | 8,356 | 21,571 | 54,675 | 153,973 | 1,973,298 | | | |
| SEINE RIVER | 266,855 | 38,896 | 98,010 | 292,630 | 4,259,907 | | | |
| SEVEN OAKS | 254,520 | 92,983 | 226,395 | 263,475 | 5,766,071 | | | |
| SOUTHWEST HORIZON | 6,619 | 19,624 | 44,550 | 170,062 | 1,927,543 | | | |
| ST. JAMES-ASSINIBOIA | 315,174 | 100,969 | 376,645 | 170,164 | 6,261,639 | | | |
| SUNRISE | 121,672 | 55,825 | 122,310 | 287,437 | 5,643,318 | | | |
| SWAN VALLEY | 31,551 | 19,261 | 51,715 | 123,428 | 2,425,470 | | | |
| TURTLE MOUNTAIN | 2,996 | 12,562 | 32,400 | 112,409 | 1,225,848 | | | |
| TURTLE RIVER | 16,110 | 9,691 | 26,325 | 99,406 | 1,387,148 | | | |
| WESTERN | 33,813 | 16,588 | 39,690 | 60,874 | 1,154,590 | | | |
| WINNIPEG | 677,427 | 346,148 | 830,650 | 1,987,949 | 26,752,187 | | | |
| WPG. TECHNICAL COLLEGE | | | | | 640,311 | | | |
| PROVINCE | 5,713,916 | 1,901,400 | 5,645,108 | 17,660,947 | 161,312,447 | | | |
| PINE FALLS | 259 | 660 | 1,620 | 14,955 | 86,537 | | | |
| WHITESHELL | 1,005 | 2,167 | 2,835 | 24,376 | 199,552 | | | |

⁽¹⁾ All other categorical support not shown elsewhere (eg. Heritage Language, English as a Second Language, Northern Allowance, etc.).

| | EDUCATION, CITIZENSHIP AND YOUTH | | | | | | |
|------------------------|----------------------------------|-------------------|--------------------|---------------|--|--|--|
| | | FUNDING OF SCHOOL | S PROGRAM (CONT'D) | | | | |
| | | AMALGAMATED | OTHER | TOTAL FUNDING | | | |
| | EQUALIZATION | DIVISION | PROGRAM | OF SCHOOLS | | | |
| DIVISION / DISTRICT | SUPPORT (1) | GUARANTEE (2) | SUPPORT (3) | PROGRAM | | | |
| BEAUTIFUL PLAINS | 1 | | | | | | |
| BORDER LAND | 441,000 | 122 501 | 87,887 | 6,846,734 | | | |
| BRANDON | 1,152,077 | 133,581 | 111,604 | 11,199,284 | | | |
| D.S.F.M. | 2,340,772 | 40.050 | 204,081 | 27,590,392 | | | |
| | 2,959,976 | 42,356 | 28,380 | 21,441,198 | | | |
| EVERGREEN | 4 000 040 | | 74,569 | 6,739,278 | | | |
| FLIN FLON | 1,068,016 | | 58,061 | 6,139,846 | | | |
| FORT LA BOSSE | 244,728 | 405.007 | 80,628 | 6,729,701 | | | |
| FRONTIER | 6,130,276 | 125,367 | 272,823 | 26,432,139 | | | |
| GARDEN VALLEY | 1,576,070 | | 77,451 | 12,408,458 | | | |
| HANOVER | 2,922,155 | | 195,576 | 24,951,669 | | | |
| INTERLAKE | 1,762,072 | | 152,655 | 14,994,993 | | | |
| KELSEY | 1,164,714 | | 96,076 | 8,643,481 | | | |
| LAKESHORE | 839,146 | | 105,762 | 7,321,585 | | | |
| LORD SELKIRK | 1,678,245 | | 176,101 | 19,794,274 | | | |
| LOUIS RIEL | 8,729,401 | 719,809 | 471,949 | 60,938,289 | | | |
| MOUNTAIN VIEW | 1,915,688 | 320,744 | 188,637 | 16,196,191 | | | |
| MYSTERY LAKE | 5,552,391 | | 85,256 | 18,150,230 | | | |
| PARK WEST | 642,344 | 21,985 | 103,172 | 9,537,014 | | | |
| PEMBINA TRAILS | 3,323,019 | | 357,471 | 47,614,106 | | | |
| PINE CREEK | 638,581 | | 70,764 | 6,292,642 | | | |
| PORTAGE LA PRAIRIE | 1,328,069 | | 265,787 | 14,494,406 | | | |
| PRAIRIE ROSE | 628,034 | 12,631 | 131,508 | 10,768,629 | | | |
| PRAIRIE SPIRIT | 1,404,793 | 147,210 | 151,589 | 13,220,486 | | | |
| RED RIVER VALLEY | 560,363 | 96,085 | 177,003 | 10,339,802 | | | |
| RIVER EAST TRANSCONA | 13,629,061 | 84,123 | 721,234 | 73,761,790 | | | |
| ROLLING RIVER | 772,328 | | 79,635 | 9,086,417 | | | |
| SEINE RIVER | 2,436,016 | | 109,366 | 16,681,436 | | | |
| SEVEN OAKS | 8,473,468 | | (21,963) | 36,979,734 | | | |
| SOUTHWEST HORIZON | 323,351 | 80,427 | 107,735 | 8,203,958 | | | |
| ST. JAMES-ASSINIBOIA | 1,099,906 | | 375,177 | 32,632,716 | | | |
| SUNRISE | 2,226,661 | 77,514 | 30,149 | 21,705,507 | | | |
| SWAN VALLEY | 1,389,325 | · | 115,642 | 9,446,425 | | | |
| TURTLE MOUNTAIN | 466,775 | | 49,817 | 5,314,668 | | | |
| TURTLE RIVER | 717,710 | | 60,579 | 4,851,527 | | | |
| WESTERN | 829,493 | | 43,368 | 5,989,827 | | | |
| WINNIPEG | 19,057,411 | | 443,478 | 130,727,242 | | | |
| WPG. TECHNICAL COLLEGE | 13,221,111 | | 121,235 | 761,546 | | | |
| PROVINCE | 100,423,435 | 1,861,832 | 5,960,242 | 764,927,620 | | | |
| PINE FALLS | | , , , | (272) | 189,804 | | | |
| WHITESHELL | | | 1,562 | 500,297 | | | |
| VVI II I EOI IEEE | | | 1,362 | 500,297 | | | |

⁽¹⁾ Equalization is provided to recognize the varying ability of school divisions to meet the cost of unsupported program requirements through the property tax base of the school division.

⁽²⁾ A guarantee is provided to ensure amalgamated divisions receive no less funding than they would have received if they were unamalgamated.

⁽³⁾ Includes School Buildings "D" Support, Environmental Assistance Program, Vocational Equipment, Air Quality Program and Finalization of Previous Year Support

| | | TOTA | AL DEFINED ADMINIS | TRATION EXPENDI | TURES | TAGETOLZ |
|------------------------|----------------------------|--|--------------------------------|---|--|---------------------------------|
| DIVISION / DISTRICT | DIVISIONAL FUNCTION 500 | CURRICULUM CONSULTING / DEVELOPMENT PROGRAM 605 | TRANSPORTATION PROGRAM 710 (4) | OPERATIONS & MAINTENANCE PROGRAM 810 (from page 32) | LESS: LIABILITY INSURANCE & ADMIN. PORTION OF SELF-FUNDED EXPENDITURES | TOTAL ADMIN. EXPENDITURES |
| BEAUTIFUL PLAINS | 430,327 | | 43,738 | 48,771 | (21,456) | 501,380 |
| BORDER LAND | 662,402 | | 57,045 | 42,058 | (25,864) | 735,641 |
| BRANDON | 1,864,841 | | 109,724 | 161,900 | (30,894) | 2,105,571 |
| D.S.F.M. | 1,004,041 | | 105,724 | 101,300 | (50,054) | 2,100,071 |
| EVERGREEN | 517,396 | | 51,587 | 52,326 | (22,612) | 598,697 |
| FLIN FLON | 497,154 | | 51,567 | 49,160 | (14,619) | 531,695 |
| FORT LA BOSSE | 492,961 | 32,602 | 20 064 | 68,149 | | 599,571 |
| FRONTIER | 492,901 | 32,002 | 28,864 | 00,149 | (23,005) | 599,571 |
| GARDEN VALLEY | E9E 002 | | 40.702 | 50,355 | (25 904) | 650 259 |
| HANOVER | 585,002 | 11,838 | 40,702 110,691 | 87,661 | (25,801) (62,374) | 650,258 |
| INTERLAKE | 1,004,545 | 11,030 | · | · | ` ' / | 1,152,361 |
| KELSEY | 828,406 476,359 | 53,017 | 129,891 52,790 | 124,633 52,548 | (35,680) | 1,047,250 634,714 |
| LAKESHORE | 379,506 | 55,017 | 43,539 | 39,631 | (19,793) | · |
| LORD SELKIRK | 1,012,050 | | 116,433 | 75,759 | (46,994) | 442,883 1,157,248 |
| LOUIS RIEL | 3,255,359 | 103,567 | 188,835 | 529,605 | , , | , , |
| MOUNTAIN VIEW | 1,005,535 | 103,367 | 108,509 | 105,188 | (26,060) | 4,051,306 1,177,919 |
| MYSTERY LAKE | 994,088 | 19,996 | 100,509 | 176,468 | (51,788) | |
| PARK WEST | 683,989 | 19,990 | 36,909 | 40,550 | (73,743) (27,250) | 1,116,809 734,198 |
| PEMBINA TRAILS | 3,369,865 | 266,947 | 146,284 | 635,691 | (500,480) | |
| PINE CREEK | 426,541 | 200,947 | 34,371 | 34,399 | | 3,918,307 476,127 |
| PORTAGE LA PRAIRIE | 813,908 | | 59,007 | 155,844 | (19,184) (54,875) | 973,884 |
| PRAIRIE ROSE | 672,710 | 38,238 | 59,007 44,207 | 49,440 | | 776,349 |
| PRAIRIE SPIRIT | 665,494 | 18,610 | 65,652 | 95,100 | (28,246) | |
| RED RIVER VALLEY | | | • | | (15,362) | 829,494 |
| RIVER EAST TRANSCONA | 602,924 | 13,870 | 46,355 | 47,961 | (30,226) | 680,884 |
| ROLLING RIVER | 3,913,492 | 206,631 | 250,577 | 452,198 | (411,203) | 4,411,695 |
| SEINE RIVER | 602,003 | 31,387 | 39,562 | 39,865 | (26,367) | 686,450 |
| SEVEN OAKS | 1,008,684 | 51.583 | 101,082 | 102,941 | (33,565) | 1,179,142 |
| SOUTHWEST HORIZON | 2,041,450 | 31,363 | 190,184 | 309,560 | (66,550) | 2,526,227 |
| ST. JAMES-ASSINIBOIA | 641,786 2,352,888 | 35,706 | 44,639 77,030 | 39,420 243,704 | (5,363) | 720,482 2,608,129 |
| | | · | 260,333 | | (101,199) | |
| SUNRISE SWAN VALLEY | 1,331,373 568,164 | 26,643 17,281 | 260,333 56,205 | 159,138 | (51,926) | 1,725,561 659,154 |
| TURTLE MOUNTAIN | 445,423 | 17,201 | · | 46,338 | (28,834) | 470,769 |
| TURTLE RIVER | 264,098 | | 11,070 21,043 | 33,412 20,955 | (19,136) (12,047) | 294,049 |
| WESTERN | 361,196 | | 18,612 | 55,133 | (12,047) | 434,941 |
| WINNIPEG | | 74,308 | | | (141,787) | |
| WPG. TECHNICAL COLL. | 7,235,584 | 74,308 | 188,284 | 761,520 | (141,787) | 8,117,909 |
| | 40.007.500 | 4 040 000 | 0.770.754 | 4 007 004 | (0.054.000) | 40 707 050 |
| PROVINCE | 42,007,503 | 1,012,699 | 2,773,754 | 4,987,381 | (2,054,283) | 48,727,053 |
| PINE FALLS | 56,913 | | 1,251 | | (0) | 58,164 |
| WHITESHELL | 127,928 | | | 17,801 | (6,092) | 139,637 |

⁽¹⁾ Effective from fiscal year 2003/2004 on, school divisions are required to limit the proportion of the budget spent on administration expenditures in defined categories to 4% (urban school divisions), 4.5% (rural school divisions) and 5.0% (northern school divisions). Frontier school division, D.S.F.I and the Winnipeg Technical College are exempt from these limits and are not reflected in the above totals. The defined administration categories exclude administration at the school level (Function 100 - Regular Instruction, Program 110) and special needs administration (Function 200 - Exceptional, Program 210). This appendix provides an analysis of the defined administration expenditures as a percentage of the adjusted operating expenditure base. Expenditures shown for Function 500, Programs 605 or 710 may differ from corresponding amounts shown elsewhere in this repor owing to the inclusion of operating transfers for the purpose of calculating administration costs.

- (2) For a definition of Divisional Administration, see expenditure definitions, page iii.
- (3) Administration, supervision and coordination of Curriculum Consulting and Development (Function 600, Program 610).
- (4) Administration of Pupil Transportation. For a definition of Transportation of Pupils, see expenditure definitions, page iii.
- (5) Administration of Operations and Maintenance. For a definition of Operations and Maintenance, see expenditure definitions, page iii.

ADMINISTRATION EXPENDITURES 2003/2004 ACTUAL

| | C | CALCULATION OF EXPENDITURE BASE AND ADMINISTRATION PERCENTAGE | | | | | | |
|----------------------|--------------------------------|---|-----------------------------------|-------------------------|---------------------------------|---|--|--|
| | TOTAL OPERATING EXPENSES | PLUS TRANSFERS TO CAPITAL | LESS ADULT LEARNING CENTRES | ADJUSTED EXPENDITURE | TOTAL ADMIN. EXPENDITURES | TOTAL ADMIN. EXPENDITURES AS % OF EXPENDITURE | | |
| DIVISION / DISTRICT | (from page 3) | (from page 48) | FUNCTION 300 ⁽¹⁾ | BASE | (from page 62) | BASE | | |
| BEAUTIFUL PLAINS | 11,453,618 | 381,263 | | 11,834,881 | 501,380 | 4.2% | | |
| BORDER LAND | 19,319,222 | 644,883 | (496,711) | 19,467,394 | 735,641 | 3.8% | | |
| BRANDON | 49,046,411 | 311,181 | | 49,357,592 | 2,105,571 | 4.3% | | |
| D.S.F.M. | | | | | | N/A | | |
| EVERGREEN | 13,143,780 | 234,984 | (105,628) | 13,273,136 | 598,697 | 4.5% | | |
| FLIN FLON | 10,713,419 | 41,712 | | 10,755,131 | 531,695 | 4.9% | | |
| FORT LA BOSSE | 12,375,302 | 173,461 | (813) | 12,547,950 | 599,571 | 4.8% | | |
| FRONTIER | | | | | | N/A | | |
| GARDEN VALLEY | 18,520,796 | 159,434 | | 18,680,230 | 650,258 | 3.5% | | |
| HANOVER | 36,891,623 | 548,969 | | 37,440,592 | 1,152,361 | 3.1% | | |
| INTERLAKE | 24,293,023 | 381,823 | | 24,674,846 | 1,047,250 | 4.2% | | |
| KELSEY | 13,494,422 | 93,410 | (437,569) | 13,150,263 | 634,714 | 4.8% | | |
| LAKESHORE | 11,341,357 | 222,297 | (147,683) | 11,415,971 | 442,883 | 3.9% | | |
| LORD SELKIRK | 35,009,288 | 514,902 | (305,980) | 35,218,210 | 1,157,248 | 3.3% | | |
| LOUIS RIEL | 111,820,212 | 1,563,744 | | 113,383,956 | 4,051,306 | 3.6% | | |
| MOUNTAIN VIEW | 27,084,330 | 376,297 | (70,000) | 27,390,627 | 1,177,919 | 4.3% | | |
| MYSTERY LAKE | 27,111,577 | 74,789 | | 27,186,366 | 1,116,809 | 4.1% | | |
| PARK WEST | 16,732,216 | 172,241 | | 16,904,457 | 734,198 | 4.3% | | |
| PEMBINA TRAILS | 105,599,752 | 579,290 | | 106,179,042 | 3,918,307 | 3.7% | | |
| PINE CREEK | 9,846,076 | 185,594 | | 10,031,670 | 476,127 | 4.7% | | |
| PORTAGE LA PRAIRIE | 25,225,758 | 167,003 | (368,969) | 25,023,792 | 973,884 | 3.9% | | |
| PRAIRIE ROSE | 18,698,432 | 597,674 | (221,592) | 19,074,514 | 776,349 | 4.1% | | |
| PRAIRIE SPIRIT | 22,107,290 | 378,317 | | 22,485,607 | 829,494 | 3.7% | | |
| RED RIVER VALLEY | 17,305,867 | 382,029 | (96,691) | 17,591,205 | 680,884 | 3.9% | | |
| RIVER EAST TRANSCONA | 126,995,129 | 1,684,926 | (769,141) | 127,910,914 | 4,411,695 | 3.4% | | |
| ROLLING RIVER | 16,819,269 | 120,692 | (132,476) | 16,807,485 | 686,450 | 4.1% | | |
| SEINE RIVER | 25,851,997 | 567,227 | (287,590) | 26,131,634 | 1,179,142 | 4.5% | | |
| SEVEN OAKS | 66,427,956 | 799,170 | (78,117) | 67,149,009 | 2,526,227 | 3.8% | | |
| SOUTHWEST HORIZON | 15,429,603 | 256,375 | (15,425) | 15,670,553 | 720,482 | 4.6% | | |
| ST. JAMES-ASSINIBOIA | 66,351,553 | | (341,000) | 66,010,553 | 2,608,129 | 4.0% | | |
| SUNRISE | 39,824,283 | 1,424,954 | (1,037,251) | 40,211,986 | 1,725,561 | 4.3% | | |
| SWAN VALLEY | 15,124,888 | 640,375 | (11,340) | 15,753,923 | 659,154 | 4.2% | | |
| TURTLE MOUNTAIN | 9,268,889 | 167,875 | (165,296) | 9,271,468 | 470,769 | 5.1% | | |
| TURTLE RIVER | 7,012,272 | 177,402 | | 7,189,674 | 294,049 | 4.1% | | |
| WESTERN | 10,491,088 | 160,735 | (318,599) | 10,333,224 | 434,941 | 4.2% | | |
| WINNIPEG | 262,307,479 | 2,378,517 | (422,934) | 264,263,062 | 8,117,909 | 3.1% | | |
| WPG. TECHNICAL COLL. | | | | | | N/A | | |
| PROVINCE | 1,299,038,177 | 16,563,545 | (5,830,805) | 1,309,770,917 | 48,727,053 | 3.7% | | |
| PINE FALLS | 1,333,610 | | | 1,333,610 | 58,164 | 4.4% | | |
| WHITESHELL | 2,431,255 | 316,861 | | 2,748,116 | 139,637 | 5.1% | | |
| WI II LOUILLE | 2,431,233 | 310,001 | | 2,740,110 | 139,037 | 5.1% | | |

⁽¹⁾ For a definition of Adult Learning Centres, see expenditure definitions, page iii. Expenditures shown here may differ from those shown for Adult Learning Centres on page 15 owing to the inclusion of operating transfers for the purpose of calculating administration costs.

STATISTICAL SUMMARY 2002/2003 AND 2003/2004 ACTUAL ⁽¹⁾

| | OPER | ATING | | | ASSESSMENT | |
|----------------------|---------|---------------------|------------------|------------------------|---------------------|---------------------|
| | EXPENI | | PUPIL / EDUCATOR | | PER RESIDENT | SPECIAL LEVY |
| | PER PI | JPIL ⁽²⁾ | RA | TIO | PUPIL | MILL RATE |
| DIVISION / DISTRICT | 2002/03 | 2003/04 | 2002/03 | 2003/04 ⁽³⁾ | 2003 ⁽⁴⁾ | 2003 ⁽⁵⁾ |
| BEAUTIFUL PLAINS | 6,882 | 7,305 | 15.2 | 14.9 | 154,722 | 17.6 |
| BORDER LAND | 7,610 | 7,856 | 13.5 | 14.1 | 131,521 | 21.1 |
| BRANDON | 6,372 | 6,874 | 15.2 | 14.5 | 145,886 | 17.6 |
| D.S.F.M. | 9,191 | 9,882 | 12.4 | 11.9 | 123,860 | |
| EVERGREEN | 7,289 | 7,700 | 16.1 | 15.7 | 203,180 | 17.1 |
| FLIN FLON | 7,649 | 7,693 | 14.6 | 15.1 | 85,990 | 23.6 |
| FORT LA BOSSE | 7,803 | 7,804 | 13.5 | 13.9 | 171,544 | 19.2 |
| FRONTIER | 11,878 | 12,166 | 12.8 | 12.2 | 35,415 | |
| GARDEN VALLEY | 6,040 | 6,092 | 15.8 | 16.4 | 106,578 | 18.4 |
| HANOVER | 5,444 | 5,779 | 17.9 | 17.8 | 94,796 | 17.4 |
| INTERLAKE | 7,004 | 7,220 | 15.0 | 15.0 | 124,230 | 20.5 |
| KELSEY | 7,309 | 7,677 | 14.8 | 14.3 | 87,565 | 23.0 |
| LAKESHORE | 7,665 | 8,324 | 14.5 | 14.1 | 97,987 | 21.9 |
| LORD SELKIRK | 7,106 | 7,344 | 14.9 | 15.3 | 144,885 | 20.2 |
| LOUIS RIEL | 6,917 | 7,328 | 15.2 | 15.2 | 126,905 | 23.9 |
| MOUNTAIN VIEW | 7,671 | 8,176 | 14.1 | 14.1 | 123,204 | |
| MYSTERY LAKE | 7,740 | 8,338 | 14.2 | 13.3 | 70,736 | 33.8 |
| PARK WEST | 7,505 | 8,000 | 14.4 | 13.7 | 150,715 | 19.6 |
| PEMBINA TRAILS | 7,453 | 7,726 | 14.8 | 14.5 | 166,899 | 24.3 |
| PINE CREEK | 7,508 | 7,705 | 14.2 | 14.4 | 129,012 | 21.7 |
| PORTAGE LA PRAIRIE | 7,185 | 7,289 | 14.6 | 14.7 | 142,336 | 18.5 |
| PRAIRIE ROSE | 7,616 | 7,875 | 14.4 | 14.1 | 159,730 | |
| PRAIRIE SPIRIT | 8,690 | 8,702 | 13.2 | 13.5 | 134,616 | 21.9 |
| RED RIVER VALLEY | 7,339 | 7,704 | 15.9 | 15.4 | 155,273 | |
| RIVER EAST TRANSCONA | 6,795 | 6,988 | 15.1 | 15.0 | 115,958 | 24.0 |
| ROLLING RIVER | 7,432 | 7,906 | 14.3 | 13.8 | 145,832 | 20.7 |
| SEINE RIVER | 6,837 | 7,397 | 15.9 | 15.5 | 94,836 | 23.6 |
| SEVEN OAKS | 7,146 | 7,619 | 15.4 | 15.1 | 107,188 | 28.3 |
| SOUTHWEST HORIZON | 8,088 | 8,385 | 14.5 | 14.2 | 171,816 | 20.4 |
| ST. JAMES-ASSINIBOIA | 6,753 | 7,237 | 15.0 | 15.0 | 176,033 | 19.8 |
| SUNRISE | 7,392 | 7,936 | 14.3 | 14.1 | 140,597 | 22.6 |
| SWAN VALLEY | 7,691 | 8,054 | 15.3 | 15.1 | 115,261 | 23.5 |
| TURTLE MOUNTAIN | 7,310 | 7,498 | 13.7 | 13.7 | 147,718 | 20.7 |
| TURTLE RIVER | 7,988 | 8,723 | 13.4 | 13.8 | 103,134 | 23.1 |
| WESTERN | 6,599 | 6,840 | 16.7 | 16.3 | 116,390 | 21.4 |
| WINNIPEG | 7,961 | 8,213 | | 15.1 | 132,276 | 28.6 |
| PROVINCE | 7,432 | 7,764 | 14.8 | 14.7 | 130,305 | 23.3 |
| PINE FALLS | 8,254 | 8,667 | 13.6 | 12.9 | | |
| WHITESHELL | 8,731 | 8,744 | 11.4 | 11.7 | | |

⁽¹⁾ As assessment per resident pupil and special levy mill rates for amalgamated divisions are not available for the 2003 taxation year, previous year comparisons are excluded from this statistical summary.

⁽²⁾ From page 4 (for more information, see page 4).

⁽³⁾ From page 9 (for more information, see page 9).

⁽⁴⁾ From page 56 (for more information, see page 56).

⁽⁵⁾ From page 53 (for more information, see page 53).